FIRST HILL STREETCAR EYEBOLT EASEMENTS ACCEPTANCE ORDINANCE



Council Transportation Meeting Larry Huggins February 24, 2015



SDOT's mission & vision

Mission: delivering a first-rate transportation system for Seattle.



Vision: a vibrant Seattle with connected people, places, and products.

SDOT's core principles

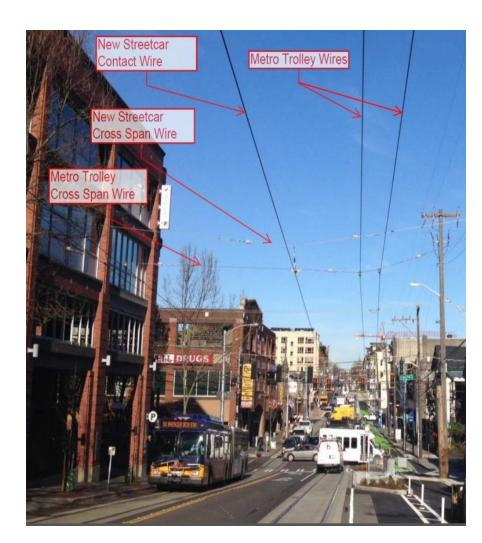


Presentation overview

- Background
- Project area
- Existing conditions

Background

- The City is building a modern low-floor streetcar network to support King County Metro Transit and Sound Transit's Regional Link Light Rail system.
- The First Hill Streetcar Project provides for a modern streetcar line approximately 2.5 miles long that will operate primarily along Broadway, Yesler Way, and South Jackson Street.
- This modern streetcar line linking First Hill employment Centers with Sound Transit's Regional Link Light Rail system by connecting Capital Hill, First Hill, and the International District neighborhoods.

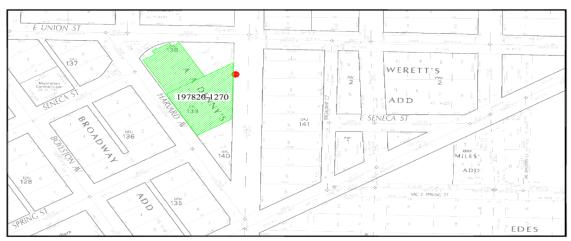


Background

- The First Hill Streetcar Eyebolt Easements Acceptance Ordinance authorizes the City to acquire permanent easements for the installation and maintenance of 11 eyebolts affixed to various buildings or structures.
- The project was designed to minimize the installation of new overhead facilities, maximizing the "joint use" of existing steel poles that support traffic signals and the electric trolley system.



Project area



LEGEND:

EXISTING BUILDING

PERMANENT EASEMENT





VICINITY MAP SCALE: 1" = 1,000'




FIRST HILL STREETCAR PERMANENT EASEMENTS

SCALE: 1" = 150'

Existing conditions

New Streetcar Eyebolt (Washington Shoe Building)



Questions?

Larry.huggins@seattle.gov | (206) 684-5001 http://www.seattle.gov/transportation/bike.htm

http://www.seattle.gov/transportation









