Weather Forecasting and Water Supply at Seattle Public Utilities

Seattle Public Utilities and Neighborhoods Committee

August 11, 2015

Seattle, WA Weather

1:39 pm PDT 📑 Print

PDT	🗎 P

DAY	COND	HIGH	LOW	DESCRIPTION	PRECIP	WIND	
TODAY Aug 4	*	77° ^F	56°	Partly Cloudy	10%	WSW 9 mph	
WED Aug 5	-	69°	56°	PM Showers	1/50%	SSW 12 mph	
THU Aug 6	*	76°	56°	Mostly Sunny	/ 10%	WNW 6 mph	
FRI Aug 7	*	81°	59°	Sunny	10%	NNW 8 mph	
SAT Aug 8	-	75°	57°	AM Clouds/PM Sun	/ 20%	SSW 8 mph	
SUN Aug 9	*	76°	58°	Partly Cloudy	/ 20%	SSW 5 mph	-
MON Aug 10	*	76°	57°	Partly Cloudy	/ 10%	WSW 6 mph	
TUE Aug 11	*	77°	57°	Sunny	/ 10%	NNW 7 mph	
WED Aug 12	*	76°	57°	Mostly Sunny	/ 20%	W 7 mph	
THU Aug 13	*	77°	57°	Sunny	/10%	WNW 6 mph	
				Next 5 Days 👃			

Seattle Solution Description Seattle S

\$



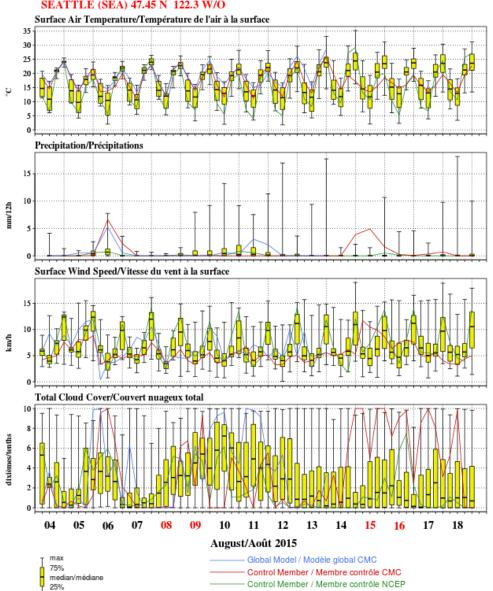
min



Ensemble and Deterministic Forecasts issued 4 August 2015 00 UTC Prévision d'ensemble et déterministe émises le 4 Août 2015 00 UTC for/pour

NAEFS / SPENA






Seattle Seattle Utilities

Overview

- Why and how SPU looks at weather
- Tools for monitoring and predicting
- Research partnerships and city-wide collaboration
- The latest forecast

SPU Weather





SPU Weather

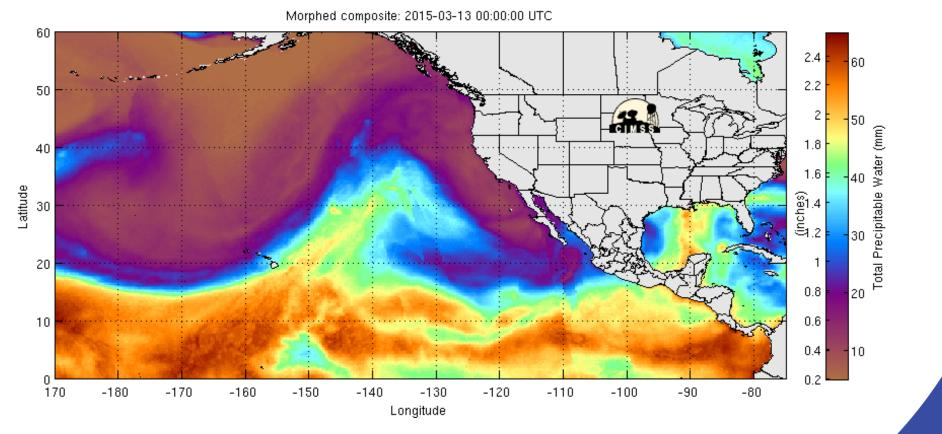
Precipitation

- Short-duration, high-intensity (thunderstorms)
- Long-duration (atmospheric rivers)

Temperature

- Heat/demand
- Freezing/snow

Wind, Fire, etc.



Seattle Solution Public Utilities

SPU Weather

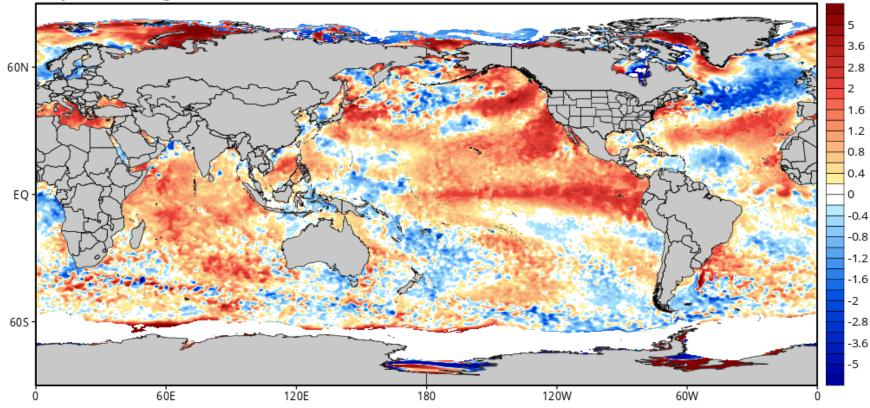
Teleconnections

- El Niño/La Niña (ENSO)
- "The Blob"
- Pacific Decadal Oscillation (PDO)
- Quasi-Biennial Oscillation (QBO)

CDAS Sea Surface Temperature Anomaly (°C) (based on CFSR 1981-2010 Climatology)

Analysis Time: 12z Aug 04 2015

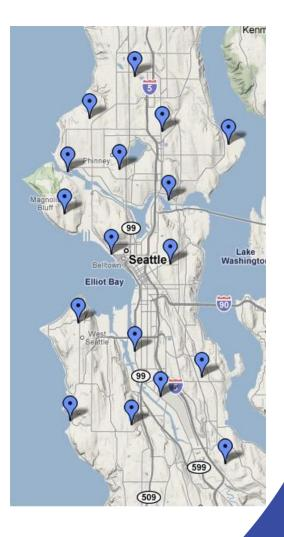
Levi Cowan | tropicaltidbits.com



Monitoring Tools

- National Weather Service
 - Sea-Tac, Boeing Field, Sand Point
 - Radar (Camano Island, Langley Hill)
- SPU Rain Gages
- NRCS Snotel
- USFS lightning





Forecasting Tools

Short-range

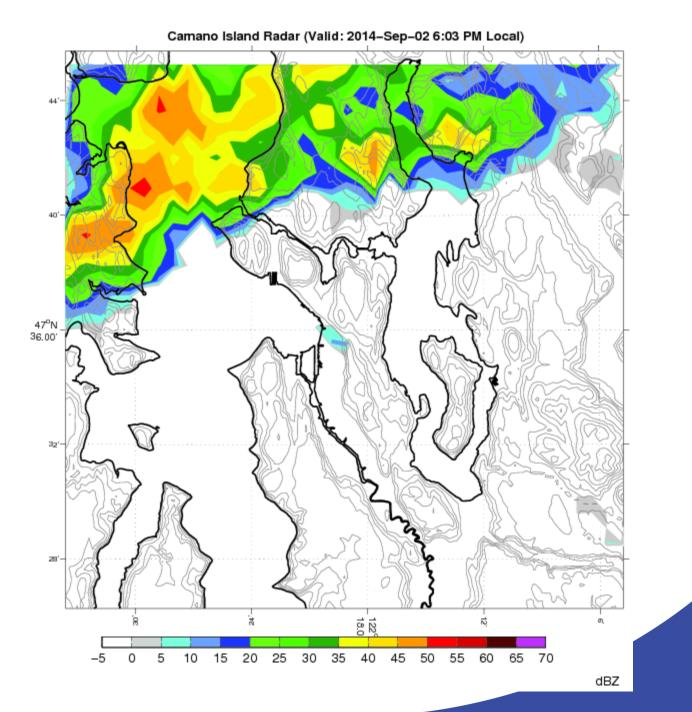
- Seattle RainWatch (1-hour)
- High-Resolution Rapid Refresh (3- to 15-hours)

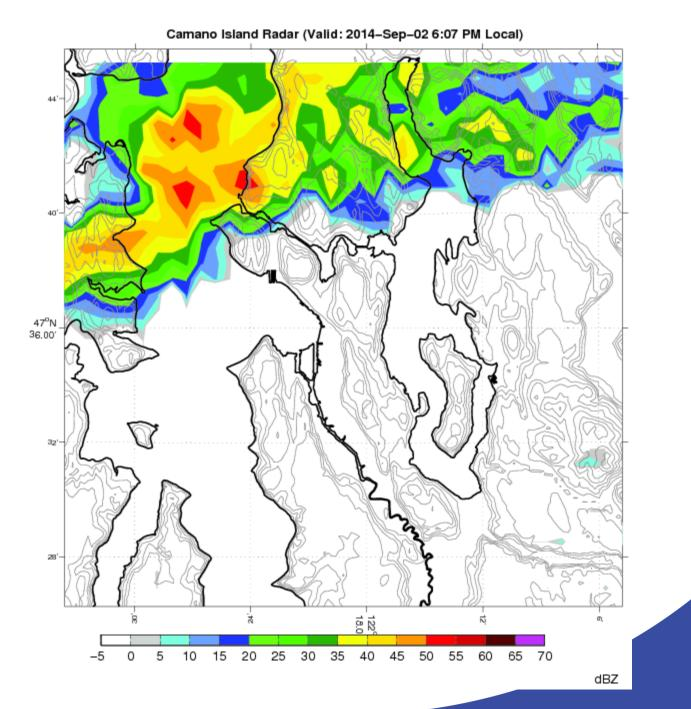
Medium-range

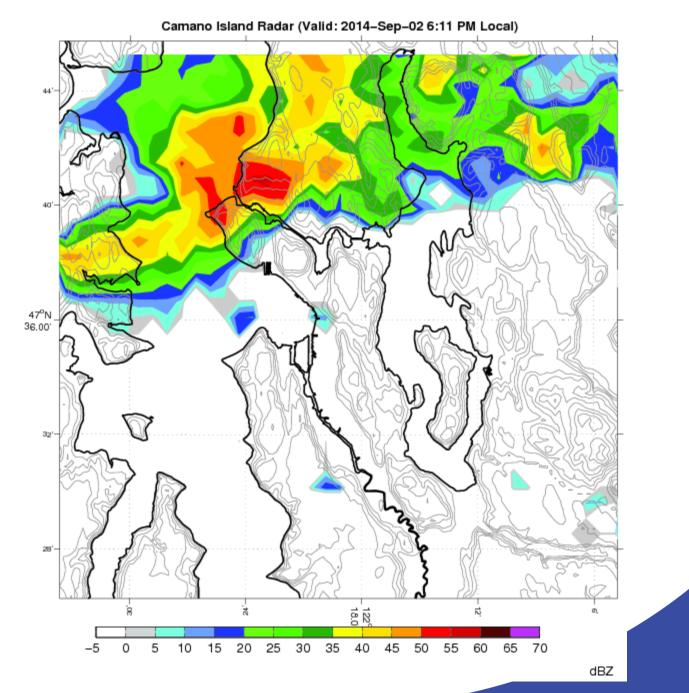
- National Weather Service (up to 7-days)
- Univ. of Wash., European, Canadian (up to 16-days)

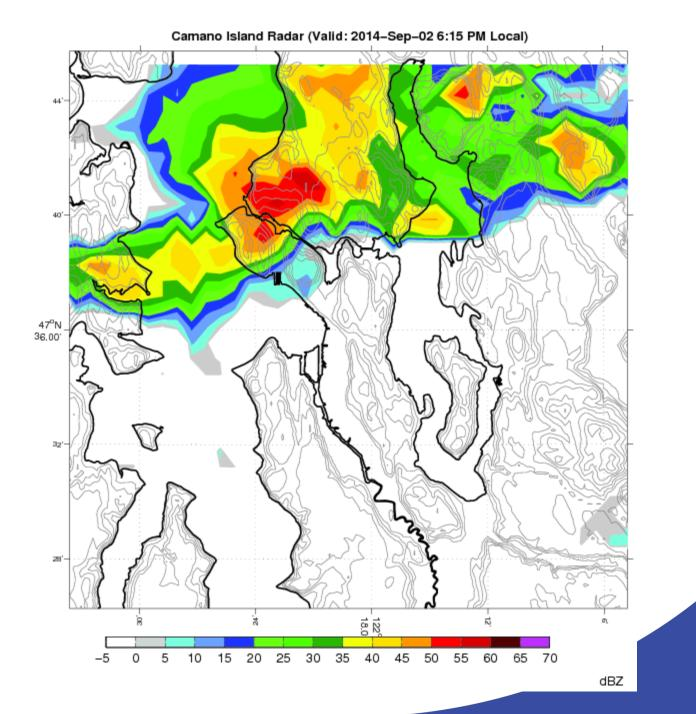
Long-range

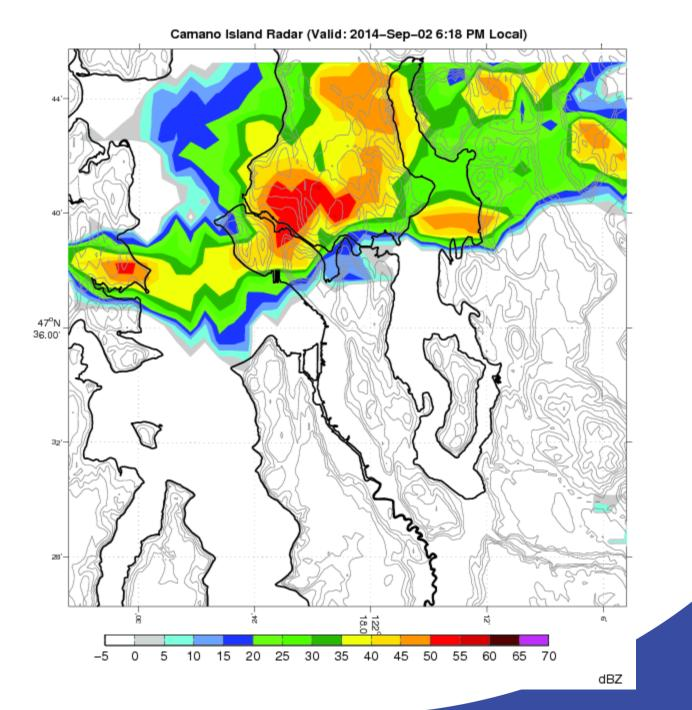
• NOAA Climate Prediction Center (seasonal)

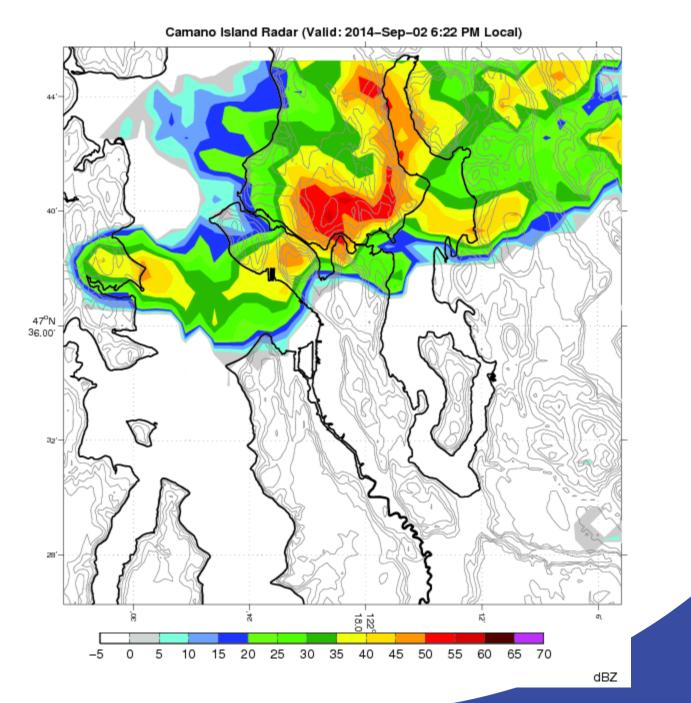


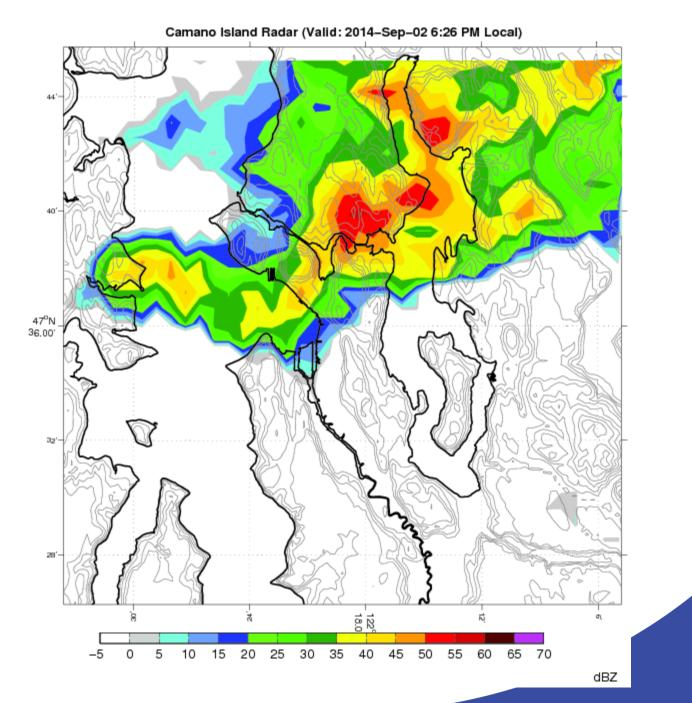


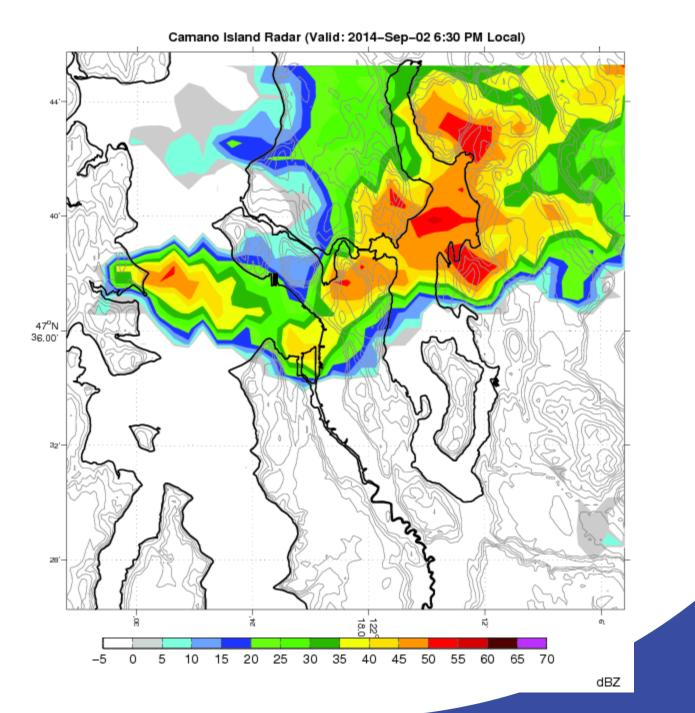












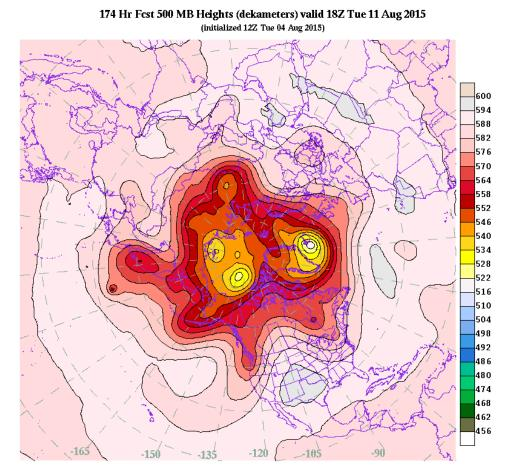
Research Partnerships

- Northwest Regional Modeling Consortium
 - University of Washington
 - Puget Sound Clean Air Agency
 - US Environmental Protection Agency
 - US Forest Service
- Office of the Washington State Climatologist
- Climate Impacts Research Consortium
 - Oregon State University
 - University of Idaho
- NOAA Center for Environmental Info.

City-wide Collaboration

- SPU RainWatch
- SCL WindWatch
- SDOT SnowWatch
- Human Services
- Parks
- Emergency Management
- Sustainability and Environment

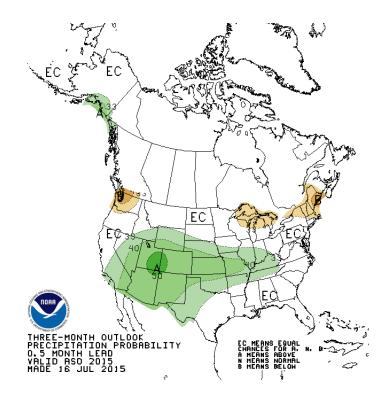
Forecast

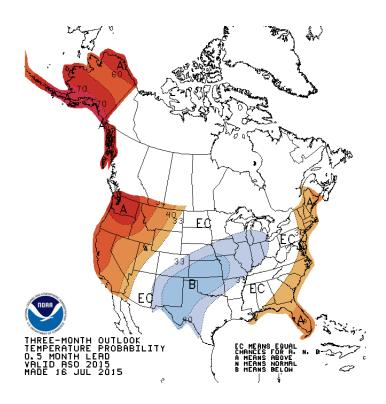


Univ. of Washington Dept. of Atm. Sci.



Outlook





Weather Forecasting and Water Supply at Seattle Public Utilities

Presentation to Seattle Public Utilities and Neighborhoods Committee

August 11, 2015