

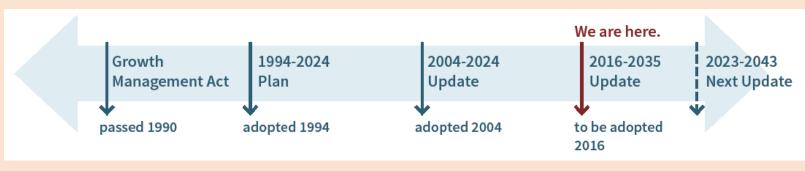
Council Review of Plan

Comp Plan Topic	Council Committee	Date
Growth Strategy and Land Use	PLUZ	June 7
Transportation	Sustainability and Transportation	June 21
Housing and Neighborhood Planning	Affordable Housing, Neighborhoods and Finance	July 6
Capital Facilities, Economic Development, Arts & Culture	Civil Rights, Utilities, Economic Development & Arts	July 12
Environmental implications and Utilities	Energy and Environment	July 12
Community Well-Being	Human Services and Public Health	July 13
Schools and Growth	Education, Equity and Governance	July 20
Parks, Open Space and Recreation	Parks	July 21

Planning Context

- Comp Plan is policy document
- Vision for how we will manage growth over the next 20 years
- Growth Projections
- Urban Village Strategy







What's in the Plan

Growth Strategy

(previously Urban Village)

Land Use

Transportation

Housing

Capital Facilities

Utilities

Economic Development

Environment

Parks and Open Space

Arts and Culture (previously Cultural Resources)

Community Well-Being

(previously Human Development) **Neighborhood Planning**

(previously Neighborhood Planning A)

Container Port

(no changes)

Shoreline Areas

(no changes)

Neighborhood Plans

(previously Neighborhood Planning B, no changes)



Background Studies




Background Report



Development Capacity Report



Draft & Final EIS



Draft & Final Equity Analysis



Equitable
Development
Implementation
Plan

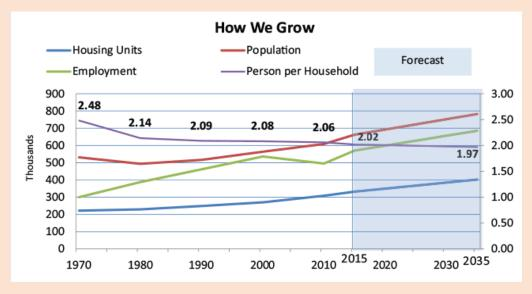
Also:

- 10-minute Walkshed Mapping
- Indicator and Urban Village Studies



Changes in Seattle since the last major update

- Added 51,000 housing units and 58,000 jobs since 2004
- Expanded transit (light rail and more bus hours)
- Ride sharing
- City's commitment to be carbon neutral
- Updated Vision 2040 and Countywide Planning Policies
- New growth assumptions
- Affordable housing crisis
- City's increased emphasis on race and social equity





Goals for the update


- Emphasize equity
- Build on transit investments
- Make the Plan more accessible
- Engage the public





Top issues identified by public

- Affordable housing
- Transit
- Parks and open space
- Utilities and City services
- Schools





Making the Plan more accessible

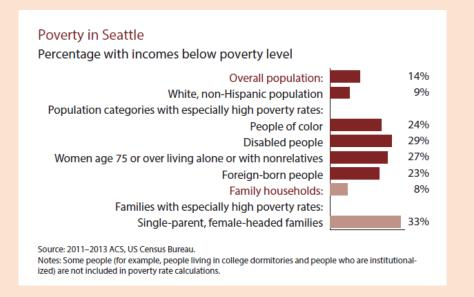


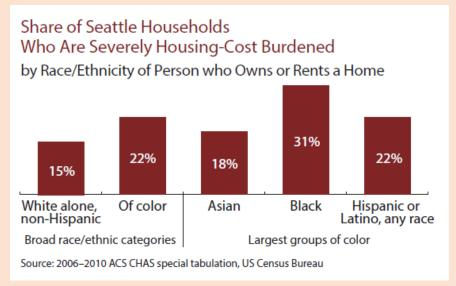
- Format for online navigation
- Eliminate duplication and obsolete policies
- Plain language, more readable discussions
- One goal per section
- Glossary



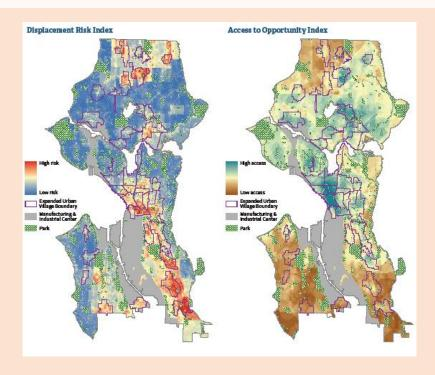
Changes in the Plan - Equity

- Renamed Core Value Race and Social Equity
- Data points in nearly every element
- Policy emphasis over 100 policies provide direction about how the City will address race and social equity in 6 themes





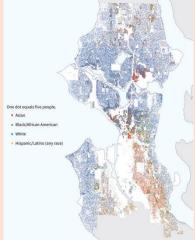
Equity Themes



- Prioritize public investments to meet the needs of marginalized populations.
- Analyze City decisions through a race and social equity lens.
- Stabilize communities to reduce displacement pressures.
- Create economic mobility for all to participate in Seattle's prosperity.
- Provide more affordable housing choices throughout the city.
- Engage marginalized populations in decisions that affect their communities.

What's new in the Introduction

- "Social equity" to "race and social equity"
- Diversity Map
- More data: poverty, housing units built, population pyramids
- Clearer connections to regional and functional plans
- Indicators





How HALA is integrated into the Plan

- New housing policies about mandatory programs
- Urban village boundary expansions finalize with HALA outreach
- Future Land Use Map change supports rezones within UVs
- · Land use policies encourage more housing choice





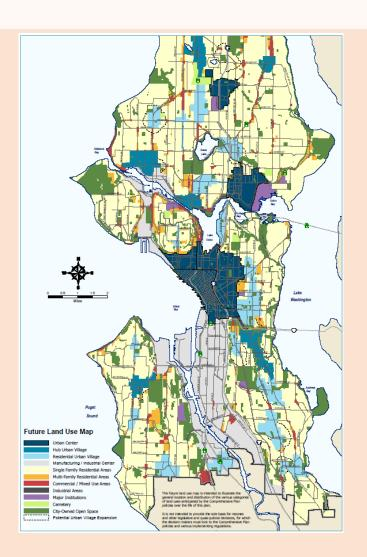
Changes in the Plan – Growth Strategy

- Formerly Urban Village Element and Urban Design Element
- Walkshed around villages well-served by transit
- Consider potential new village @ 130th
- Define village growth by rate, rather than by targets
- Lower growth rate for villages with high displacement risk/low access to opportunities





Changes in the Plan – Land Use



- Shows villages on Future Land Use Map as a single color
- Describes general height and density expected in urban centers and villages
- Removes single-family zoning criteria from Plan



Changes in the Plan - Transportation

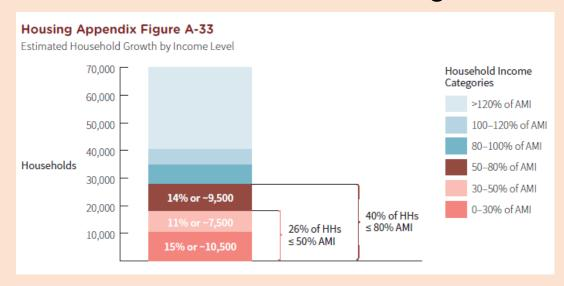
- New section on safety
- New multi-modal method for measuring level of service
- New maps showing priority locations for transit, bike and pedestrian improvements





Changes in the Plan - Housing

- Affordable housing goals no longer directed by Countywide Planning Policies
- Detailed needs assessment in Appendix
- Commitment to Fair Housing Act
- More choices of housing types in single-family zones within urban villages





Changes in the Plan – NEW Parks and Open Space Element

- Contains broad principles for how City should provide and develop its open spaces
- Removes numeric goals for open space
- Recognizes open spaces beyond those owned by the City





Changes in the Plan - Neighborhood Planning

- Removed details about neighborhood planning process
- Focus on key principles
- No change to neighborhood plans themselves





Changes based on Public Comment

- EIS
 - Added a 4th alternative in Draft EIS
 - Added a 5th alternative in the Final EIS
 - Examined impacts of higher level of growth in Final EIS
- Added a community engagement section to the Plan
- Replaced transportation level of service standard
- Importance of native vegetation
- Recognized need to address older adults with park activities and social/civic engagement

