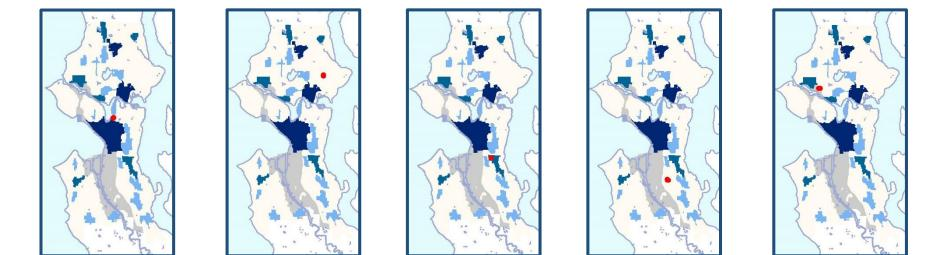


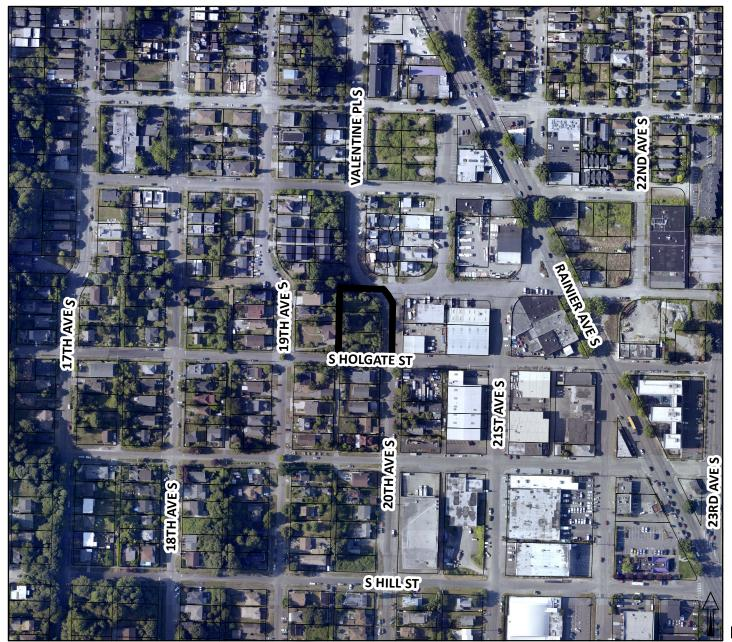
Planning, Land Use & Zoning Committee

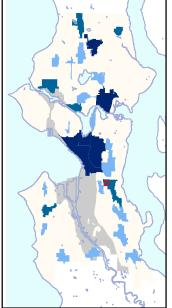


LOCATIONS OF COMPREHENSIVE PLAN AMENDMENTS PROPOSED FOR CONSIDERATION IN 2017 from Clerk File 319807

Lish Whitson, Council Central Staff July 19, 2016

PROPOSED FUTURE LAND USE MAP AMENDMENT S Holgate St/20th Ave S





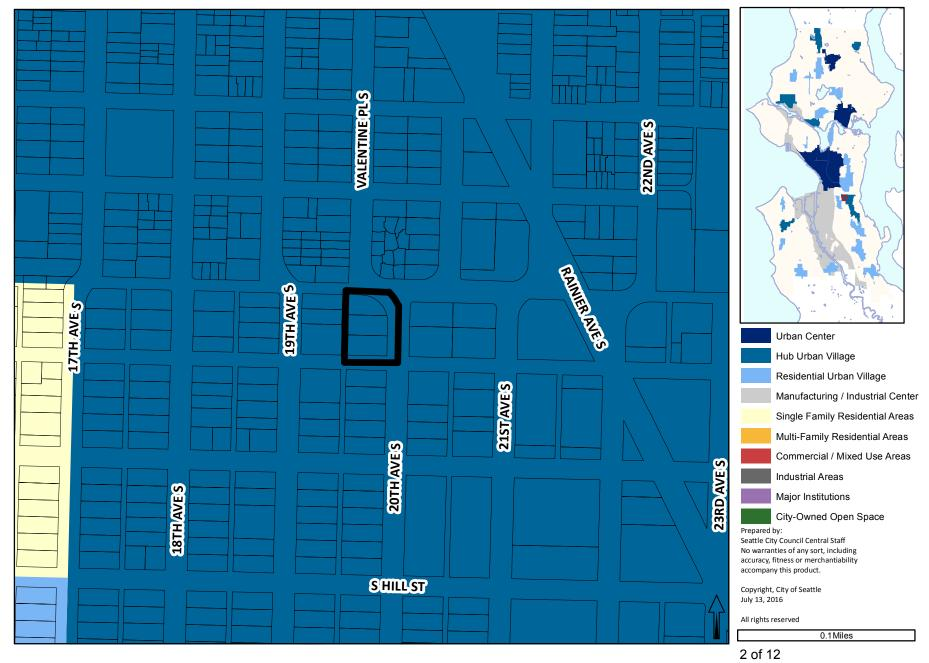
Prepared by: Seattle City Council Central Staff No warranties of any sort, including accuracy, fitness or merchantiability accompany this product.

Copyright, City of Seattle July 13, 2016

All rights reserved

0.1 Miles

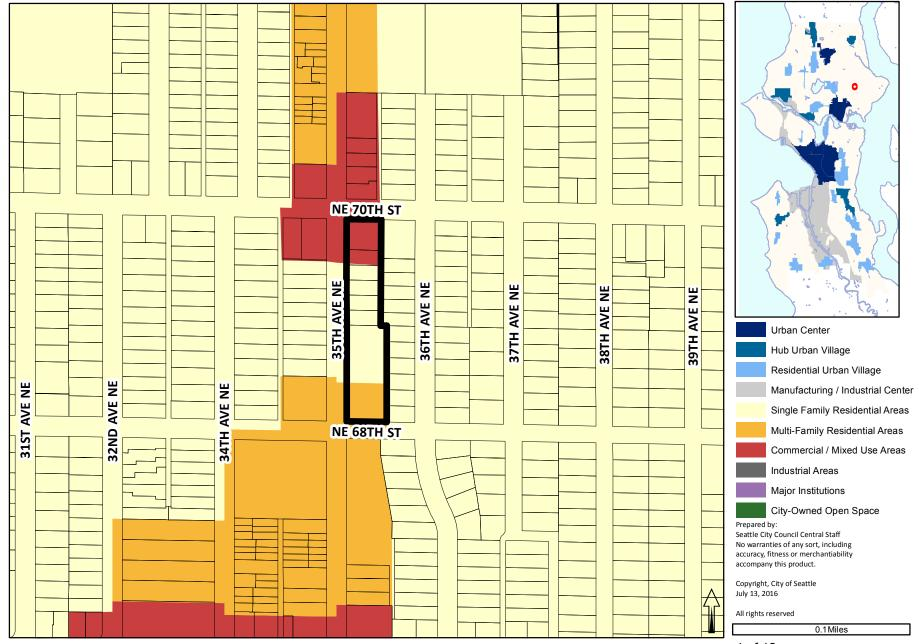
PROPOSED FUTURE LAND USE MAP AMENDMENT S Holgate St/20th Ave S



PROPOSED FUTURE LAND USE MAP AMENDMENT Congregation Beth Shalom

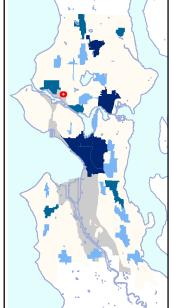


PROPOSED FUTURE LAND USE MAP AMENDMENT Congregation Beth Shalom



PROPOSED FUTURE LAND USE MAP AMENDMENT 844 NW 48th St





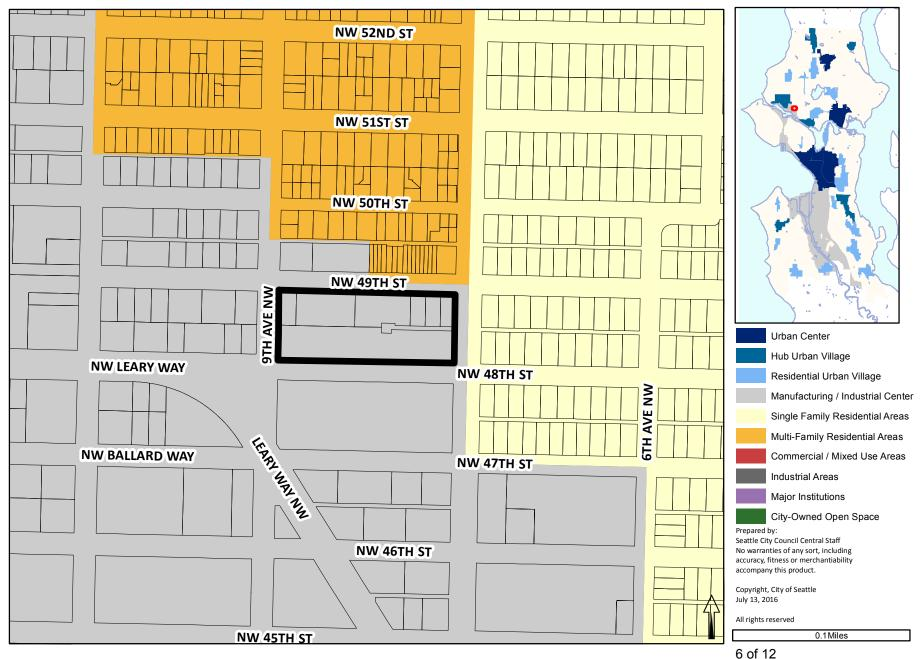
Prepared by: Seattle City Council Central Staff No warranties of any sort, including accuracy, fitness or merchantiability accompany this product.

Copyright, City of Seattle July 13, 2016

All rights reserved

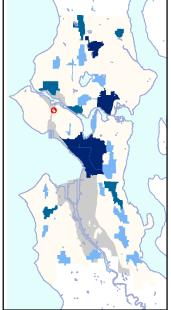
0.1 Miles

PROPOSED FUTURE LAND USE MAP AMENDMENT 844 NW 48th St



PROPOSED FUTURE LAND USE MAP AMENDMENT 1616 W Bertona St





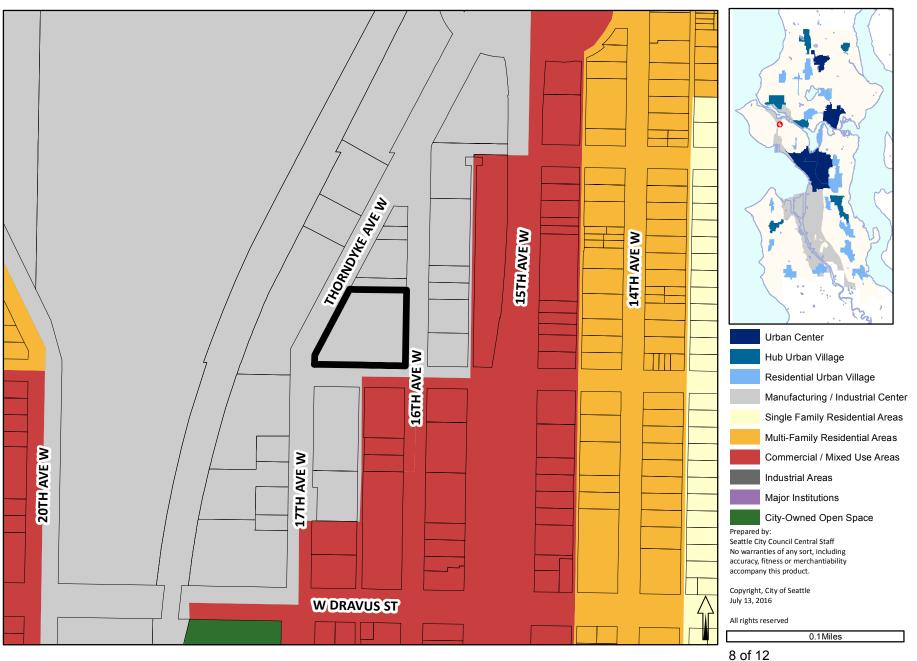
Prepared by: Seattle City Council Central Staff No warranties of any sort, including accuracy, fitness or merchantiability accompany this product.

Copyright, City of Seattle July 13, 2016

All rights reserved

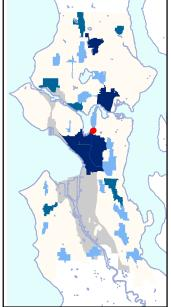
0.1 Miles

PROPOSED FUTURE LAND USE MAP AMENDMENT 1616 W Bertona St



PROPOSED FUTURE LAND USE MAP AMENDMENT 1208 Eastlake Ave E





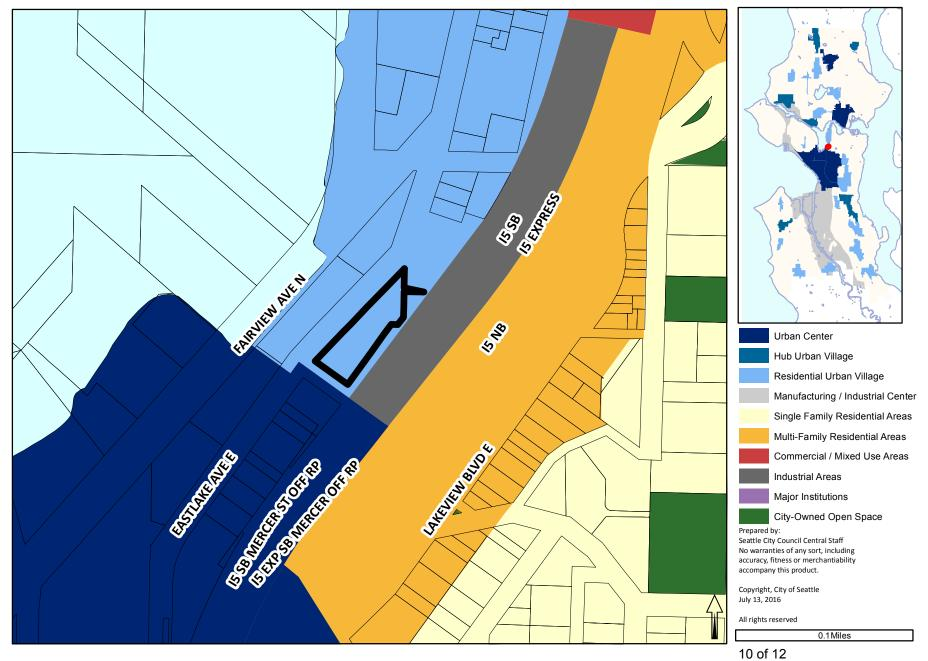
Prepared by: Seattle City Council Central Staff No warranties of any sort, including accuracy, fitness or merchantiability accompany this product.

Copyright, City of Seattle July 13, 2016

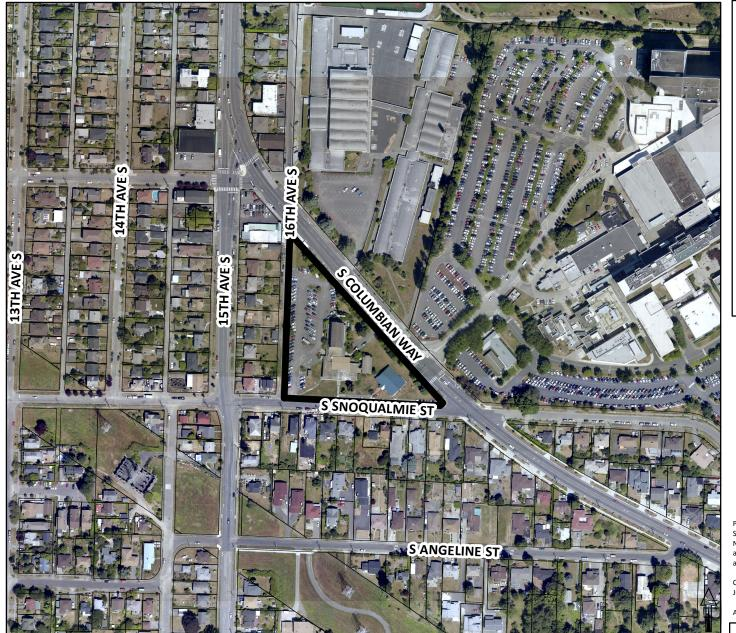
All rights reserved

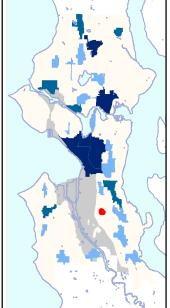
0.1 Miles

PROPOSED FUTURE LAND USE MAP AMENDMENT 1208 Eastlake Ave E



PROPOSED FUTURE LAND USE MAP AMENDMENT 125 S Columbian Way





Prepared by: Seattle City Council Central Staff No warranties of any sort, including accuracy, fitness or merchantiability accompany this product.

Copyright, City of Seattle July 13, 2016

All rights reserved

0.1 Miles

PROPOSED FUTURE LAND USE MAP AMENDMENT 125 S Columbian Way

