# Titicaed Creek Parcel Acceptance

Civil Rights, Utilities, Economic Development & Arts Committee

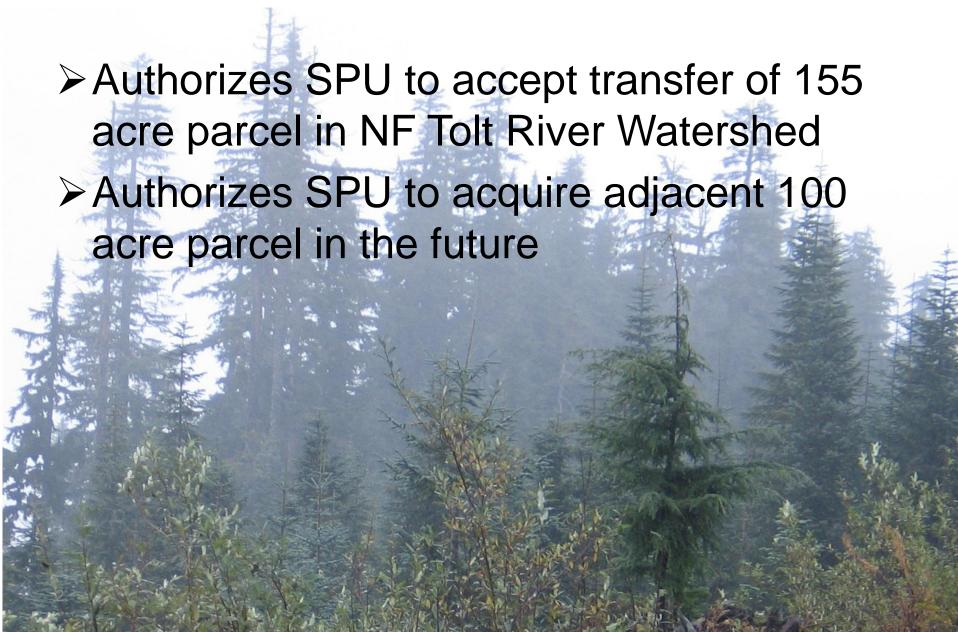
Seattle City Council

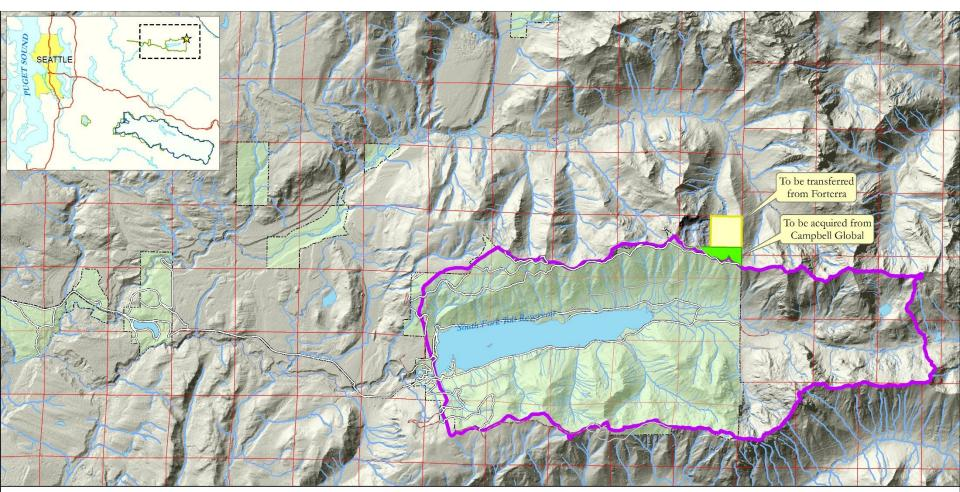
September 16, 2016

Seattle
Public
Utilities



#### **Ordinance**





Att 3 - Map, SPU North Fork Tolt River Property Acceptance

Township 26N Range 9S Section 24 and the South Fork Tolt Municipal Watershed







### **Transfer Property**

- > 155 acres
- Located in North Fork Tolt River Watershed
- ➤ Old growth forest
- Critical habitat for several ESA-listed species
- > No cost to SPU
- No maintenance (no roads or facilities)





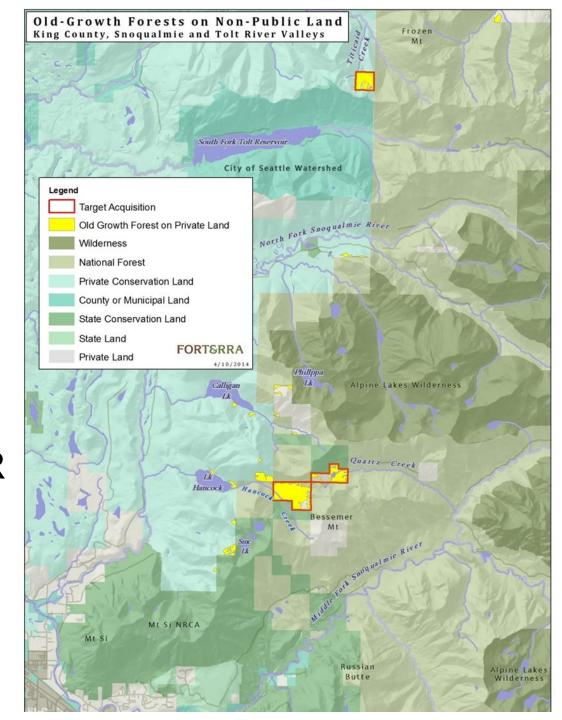
## Transfer Agreement

- Federal funding to protect endangered species
- Transfer from Forterra to SPU
- Conservation easement to be held by WDNR, prohibits:
  - > Timber harvesting
  - > Development



### Protecting Forestland

- Last unprotected old-growth forests on private lands in Snoqualmie Watershed
- Targets adjacent to National Forest, DNR and SPU protected habitat.
- ➤ Willing landowner



### Future acquisition parcel

- ➤ Adjacent to transfer parcel and SF Tolt Municipal Watershed
- ➤ Approximately 100 acres
- Cost to be included in future budget ordinance



