Brennon Staley/Dennis Meier/Eric McConaghy/Lish Whitson OPCD MHA Chinatown-ID Implementation ORD

CITY OF SEATTLE 1 2 ORDINANCE _____ 3 COUNCIL BILL ..title 4 5 AN ORDINANCE relating to land use and zoning; amending the Official Land Use Map 6 (Chapter 23.32) to rezone certain land in the Chinatown/International District; amending 7 Sections 23.49.007, 23.49.008, 23.49.011, 23.49.013, 23.49.014, 23.49.023, 23.49.156, 8 23.49.158, 23.49.164, 23.49.208, 23.49.212, 23.49.242, 23.58B.040, 23.58B.050, 9 23.58C.035, 23.58C.040, and 23.58C.050 to implement Mandatory Housing 10 Affordability requirements in the Chinatown/International District; and amending Map A 11 for Section 23.41.006, Design Review Board Districts, Map 1B, Map 1C, Map 1F, Map 12 1G and Map 1H for Section 23.49, Downtown Overlay Maps, Map A for Section 13 23.66.302, International Special Review District and Map B for Section 23.66.326, 14 International District. 15 ..body WHEREAS, in May 2013, the City Council adopted Resolution 31444, which established a work 16 program for reviewing and potentially modifying the City's affordable housing incentive 17 18 programs; and 19 WHEREAS, according to Resolution 31444, the City Council commissioned reports examining 20 national best practices for increasing the availability of affordable housing to identify 21 new strategies for Seattle; and 22 WHEREAS, in September 2014, the City Council adopted Resolution 31546, in which the 23 Council and Mayor proposed that a Seattle Housing Affordability and Livability Agenda 24 (HALA) Advisory Committee be jointly convened by the Council and the Mayor to 25 evaluate potential housing strategies; and 26 WHEREAS, the HALA Advisory Committee provided final recommendations to the Mayor and 27 City Council on July 13, 2015; and 28 WHEREAS, the HALA Advisory Committee recommended extensive citywide upzoning of 29 residential and commercial zones and, in connection with such upzones, implementation

1 of a mandatory inclusionary housing requirement for new residential development and 2 commercial linkage fees for new commercial development; and 3 WHEREAS, the HALA Advisory Committee recommended that the mandatory inclusionary 4 housing requirement offer developers the option of building affordable housing or 5 making a cash contribution to fund preservation and production of affordable housing, 6 and that the requirement be implemented upon approval of extensive citywide upzoning 7 of residential and commercial zones; and 8 WHEREAS, the City has the authority to require mandatory housing affordability for residential 9 development according to its police power; and 10 WHEREAS, a mandatory housing affordability requirement for residential development is one of 11 many actions the City intends to undertake to implement the Comprehensive Plan's goals 12 and policies for housing affordability; and 13 WHEREAS, the Countywide Planning Policies, as ratified by the King County Council, provide 14 that jurisdictions may consider a full range of programs, from optional to mandatory, that 15 will assist in meeting the jurisdiction's share of the countywide need for affordable 16 housing; and 17 WHEREAS, one of the City's planning goals under the Growth Management Act, chapter 18 36.70A RCW, is to make adequate provision for the housing needs of all economic 19 segments of the city; and 20 WHEREAS, the Affordable Housing Incentives Program Act, RCW 36.70A.540, authorizes and 21 encourages cities to enact or expand affordable housing incentive programs providing for 22 the development of low-income housing units through development regulations or 23 conditions on rezoning or permit decisions, or both; and

1 WHEREAS, according to the Affordable Housing Incentives Program Act, jurisdictions may 2 establish a minimum amount of affordable housing that must be provided by all 3 residential developments in areas where increased residential development capacity has 4 been provided; and 5 WHEREAS, the July 13, 2015, Statement of Intent for Basic Framework for Mandatory 6 Inclusionary Housing and Commercial Linkage Fee (commonly referred to as the "Grand 7 Bargain") states that the mandatory housing affordability requirements for residential and 8 commercial development should achieve a projected production level over ten years of no 9 less than 6,000 units of housing affordable to households with incomes no greater than 60 10 percent of median income, and that, if the projected production level falls below the 11 target, all parties agree to develop and consider options to achieve the agreed-upon 12 production target; and 13 WHEREAS, in November 2015, the City Council adopted Ordinance 124895, which established 14 the framework for an Affordable Housing Impact Mitigation Program for commercial 15 development; and 16 WHEREAS, in August 2016, the City Council adopted Ordinance 125108, which established the 17 framework for mandatory housing affordability for residential development; and 18 WHEREAS, this ordinance was informed by public feedback gathered at an Open House 19 conducted on February 24, 2016 and presentations and conversations with the Building 20 Owners and Managers Association (BOMA), Chinatown-International District Business 21 Improvement Association, Downtown Residents Alliance, Downtown Resident's 22 Council, Downtown Seattle Association, InterIM, International District Special Review 23 Board, NAIOP, Seattle Chinatown-International District Preservation and Development

1 Authority (SCIDpda), and Seattle Planning Commission, as well as letters, emails and 2 other correspondence from individuals and groups; and 3 WHEREAS, this ordinance would increase development capacity and implement the Affordable 4 Housing Impact Mitigation Program for commercial development and mandatory 5 housing affordability for residential development in the Chinatown/International District; 6 and 7 WHEREAS, increased residential development in the Chinatown/International District will assist 8 in achieving local growth management and housing policies; and 9 WHEREAS, this ordinance provides increased residential development capacity in the form of 10 an increase in the amount of height or floor area allowed by zoning in the 11 Chinatown/International District; and 12 WHEREAS, this ordinance provides for modest reductions in payment and performance amounts 13 for residential development if the additional capacity still could not be achieved in the 14 future; NOW, THEREFORE, 15 BE IT ORDAINED BY THE CITY OF SEATTLE AS FOLLOWS: 16 Section 1. The City Council expresses the following intent as to future actions related to 17 this ordinance. The Council is enacting the rezones effected by Section 2 of this ordinance based 18 on an expectation that those rezones are accompanied by requirements to provide a substantial 19 amount of affordable housing. If the imposition of requirements under Chapter 23.58C of the 20 Seattle Municipal Code as contemplated by this ordinance is determined to be unlawful, it is the 21 Council's intent to (1) implement an alternative approach, in connection with some or all of the 22 development capacity provided by the rezones effected by Section 2 of this ordinance, resulting 23 in provision of a substantial amount of affordable housing; (2) take steps to prevent the

1 PMM-85.

Section 4. Section 23.49.008 of the Seattle Municipal Code, last amended by Ordinance 125291, is amended as follows:

23.49.008 Structure height

The following provisions regulating structure height apply to all property in Downtown zones except the DH1 zone. Structure height for PSM, IDM, and IDR zones is regulated by this Section 23.49.008, and by Sections 23.49.178, 23.49.208, and 23.49.236.

A. Base and maximum height limits

- 1. Except as otherwise provided in this Section 23.49.008, maximum structure heights for Downtown zones are as designated on the Official Land Use Map. In certain zones, as specified in this Section 23.49.008, the maximum structure height may be allowed only for particular uses or only on specified conditions, or both. If height limits are specified for portions of a structure that contain specified types of uses, the applicable height limit for the structure is the highest applicable height limit for the types of uses in the structure, unless otherwise specified.
- 2. Except in the PMM zone, the base height limit for a structure is the lowest of the maximum structure height or the lowest other height limit, if any, that applies pursuant to this Title 23 based upon the uses in the structure, before giving effect to any bonus for which the structure qualifies under this Chapter 23.49 and to any special exceptions or departures authorized under this Chapter 23.49. In the PMM zone the base height limit is the maximum height permitted pursuant to urban renewal covenants.
- 3. In zones listed below in this subsection 23.49.008.A.3, the applicable height limit for portions of a structure that contain non-residential and live-work uses is shown as the

2

3

4

5

6

7

8

9

10

11

12

13

14

15

16

17

18

19

20

21

22

23

first figure after the zone designation (except that there is no such limit in DOC1), and the base height limit for portions of a structure in residential use is shown as the first figure following the "/". The third figure shown is the maximum residential height limit. Except as stated in subsection 23.49.008.D, the base residential height limit is the applicable height limit for portions of a structure in residential use if the structure does not use the bonus available under Section 23.49.015, and the maximum residential height limit is the height limit for portions of a structure in residential use if the structure uses the bonus available under Section 23.49.015: DOC1 Unlimited/450-unlimited DOC2 500/300-550 DMC 340/290-440 DMC 240/290-440. 4. A structure in a DMC 340/290-440 zone on a lot comprising a full block that abuts a DOC1 zone along at least one street frontage may gain additional structure height of 30 percent above the maximum residential height limit if the structure uses the bonus available under Section 23.49.015, or 35 percent above 340 feet if that bonus is not used, in either case under the following conditions: a. Only one tower is permitted on the lot; b. Any additional floor area above the maximum height limit for nonresidential or live-work use, as increased under this subsection 23.49.008.A.4, is occupied by residential use; c. The average residential gross floor area and maximum residential floor area of any story in the portion of the tower permitted above the base residential height limit do not exceed the limits prescribed in subsection 23.49.058.C.1;

2 3

4

5

6 7

8 9

10

12

11

13

14

15

16

17

18 19

20

21

22

23

d. Any residential floor area allowed above the base residential height limit under this provision is gained through voluntary agreements to provide low-income or

moderate-income housing according to Section 23.49.015;

e. At least 35 percent of the lot area, or a minimum of 25,000 square feet, whichever is greater, is in open space use substantially at street level meeting the following standards, and subject to the following allowances for coverage:

1) The location and configuration of the space shall enhance solar exposure, allow easy access to entrances to the tower serving all tenants and occupants from streets abutting the open space, and allow convenient pedestrian circulation through all portions of the open space. The open space shall be entirely contiguous and physically accessible. To offset the impact of the taller structure allowed, the open space shall have frontage at grade abutting sidewalks, and be visible from sidewalks, on at least two streets. The elevation of the space may vary, especially on sloping lots where terracing the space facilitates connections to abutting streets, provided that grade changes are gradual and do not significantly disrupt the continuity of the space, and no part of the open space is significantly above the grade of the nearest abutting street. The Director may allow greater grade changes, as necessary, to facilitate access to transit tunnel stations.

2) Up to 20 percent of the area used to satisfy the open space condition to allowing additional height may be covered by the following features: permanent, freestanding structures, such as retail kiosks, pavilions, or pedestrian shelters; structural overhangs; overhead arcades or other forms of overhead weather protection; and any other features approved by the Director that contribute to pedestrian comfort and active use of the space. The following features within the open space area may count as open space and are not

1	subject to the percentage coverage limit: temporary kiosks and pavilions, public art, permanent						
2	seating that is not reserved for any commercial use, exterior stairs and mechanical assists that						
3	provide access to public areas and are available for public use, and any similar features approved						
4	by the Director.						
5	f. Open space used to satisfy the condition to allowing additional height in						
6	this Section 23.49.008 is not eligible for a bonus under Section 23.49.013.						
7	g. Open space used to satisfy the condition to allowing additional height in						
8	this Section 23.49.008 may qualify as common recreation area to the extent permitted by						
9	subsection 23.49.011.B and may be used to satisfy open space requirements in subsection						
10	23.49.016.C.1 if it satisfies the standards of subsection 23.49.016.C.1.						
11	h. No increase in height shall be granted to any proposed development that						
12	would result in significant alteration to any designated feature of a Landmark structure, unless a						
13	certificate of approval for the alteration is granted by the Landmarks Preservation Board.						
14	5. In a DRC zone, the base height limit is 85 feet, except that, subject to the						
15	conditions in subsection 23.49.008.A.6:						
16	a. The base height limit is 170 feet if any of the following conditions is						
17	satisfied:						
18	1) All portions of a structure above 85 feet contain only residential						
19	use; or						
20	2) At least 25 percent of the gross floor area of all structures on a						
21	lot is in residential use; or						
22	3) A minimum of 1.5 FAR of eating and drinking establishments,						
23	retail sales, and service or entertainment uses, or any combination thereof, is provided on the lot.						

b. For residential floor area created by infill of a light well on a Landmark structure, the base height limit is the lesser of 170 feet or the highest level at which the light well is enclosed by the full length of walls of the structure on at least three sides. For the purpose of this subsection 23.49.008.A.5.b. a light well is defined as an inward modulation on a non-street-facing facade that is enclosed on at least three sides by walls of the same structure, and infill is defined as an addition to that structure within the light well.

6. Restrictions on demolition and alteration of existing structures

a. Any structure in a DRC zone that would exceed the 85-foot base height limit shall incorporate the existing exterior street-front facade(s) of each of the structures listed below, if any, located on the lot of that project. The City Council finds that these structures are significant to the architecture, history, and character of downtown. The Director may permit changes to the exterior facade(s) to the extent that significant features are preserved and the visual integrity of the design is maintained. The degree of exterior preservation required will vary, depending upon the nature of the project and the characteristics of the affected structure(s).

b. The Director shall evaluate whether the manner in which the facade is proposed to be preserved meets the intent to preserve the architecture, character, and history of the Retail Core. If a structure on the lot is a Landmark structure, approval by the Landmarks Preservation Board for any proposed modifications to controlled features is required prior to a decision by the Director to allow or condition additional height for the project. The Landmarks Preservation Board's decision shall be incorporated into the Director's decision. Inclusion of a structure on the list below is solely for the purpose of conditioning additional height under this subsection 23.49.008.A.6.b, and shall not be interpreted in any way to prejudge the structure's merit as a Landmark:

	Sixth and Pine Building	523 Pine Street				
	Decatur	1513 6th Avenue				
	Coliseum Theater	5th and Pike				
	Seaboard Building	1506 Westlake Avenue				
	Fourth and Pike Building	1424 4th Avenue				
	Pacific First Federal Savings	1400 4th Avenue				
	Joshua Green Building	1425 4th Avenue				
	Equitable Building	1415 4th Avenue				
	Mann Building	1411 3rd Avenue				
	Olympic Savings Tower	217 Pine Street				
	Fischer Studio Building	1519 3rd Avenue				
	Bon Marche (Macy's)	3rd and Pine				
	Melbourne House	1511 3rd Avenue				
	Former Woolworth's Building	1512 3rd Avenue				
height except exceed and 23	c. The restrictions in this subsection 23.49.008.A.6 are in addition to, and not in substitution for, the requirements of the Landmarks Ordinance, Chapter 25.12. 7. The applicable height limit for a structure is the base height limit plus any height allowed as a bonus under this Chapter 23.49 and any additional height allowed by special exception or departure, or by subsection 23.49.008.A.4. The height of a structure shall not exceed the applicable height limit, except as provided in subsections 23.49.008.B, 23.49.008.C, and 23.49.008.D. 8. The height of rooftop features, as provided in subsection 23.49.008.D, is					
allowe	allowed to exceed the applicable height limit.					
	9. On lots in the DMC 85/((65-150)) <u>75-170</u>	zone:				
	a. A height limit of 85 feet applies to the portions of a structure that					
contai	contain non-residential or live-work uses.					

- b. A base height limit of ((65)) 75 feet applies to the portions of a structure that contain residential uses.
- c. The applicable height limit for portions of a structure that contain residential uses is 85 feet if the applicant qualifies for extra floor area on the lot under Section 23.49.023 and Chapter 23.58A, the structure has no non-residential or live-work use above 85 feet, and the structure does not qualify for a higher limit for residential uses under subsection 23.49.008.A.9.d.
- d. The applicable height limit is ((150)) 170 feet if the applicant qualifies for extra floor area on the lot under Section 23.49.023 and Chapter 23.58A; the structure has no non-residential or live-work use above 85 feet; the lot is at least 40,000 square feet in size and includes all or part of a mid-block corridor that satisfies the conditions of Section 23.58A.040, except to the extent any waiver of such conditions is granted by the Director; and the standards of Section 23.49.060 are satisfied.
- B. Structures located in DMC 240/290-440 or DMC 340/290-440 zones may exceed the maximum height limit for residential use, or if applicable the maximum height limit for residential use as increased under subsection 23.49.008.A.4, by ten percent of that limit, as so increased if applicable, if:
- 1. The facades of the portion of the structure above the limit do not enclose an area greater than 9,000 square feet, and
- 2. The enclosed space is occupied only by those uses or features otherwise permitted in this Section 23.49.008 as an exception above the height limit. The exception in this subsection 23.49.008.B shall not be combined with any other height exception for screening or rooftop features to gain additional height.

1 and Chapter 23.58A and the structure has no non-residential or live-work use above ((65)) 75

2 feet.

4

5

6

7

8

9

3 ***

Section 5. Subsection 23.49.011.A of the Seattle Municipal Code, which section was last amended by Ordinance 125291, is amended as follows:

23.49.011 Floor area ratio

A. General standards

1. The base and maximum floor area ratio (FAR) for each zone is provided in

Table A for 23.49.011.

Table A for 23.49.011
Base and maximum floor area ratios (FARs)

Dase and maximum moor area rados (FARS)					
Zone designation	Base FAR	Maximum FAR			
Downtown Office Core 1 (DOC1)	6	21			
Downtown Office Core 2 (DOC2)	5	15			
Downtown Retail Core (DRC)	3	6			
Downtown Mixed Commercial (DMC)	4 in DMC 75 4.5 in DMC 95 5 in DMC 145, DMC 170, DMC 240/290-440, and DMC 340/290-440 3 in DMC 85/((65-150)) 75-170	5 in DMC 75 5.5 in DMC 95 6 in DMC 170, except 9 for hotels 8 in DMC 145 and DMC 240/290-440 11 in DMC 340/290-440 ((5))6 in DMC 85/((65-150)) 75-170			
Downtown Mixed Residential/Residential (DMR/R)	1 in DMR/R 95/65 1 in DMR/R 145/65 1 in DMR/R 280/65	1.5 in DMR/R 95/65 2.5 in DMR/R 145/65 2.5 in DMR/R 280/65			

Table A for 23.49.011	
Base and maximum floor area ratios	(FARs)

Zone designation	Base FAR	Maximum FAR
Downtown Mixed Residential/Commercial (DMR/C)	1 in DMR/C 95/75 1 in DMR/C 145/75 2 in DMR/C 280/125 2.5 in DMR/C ((65/65-85)) <u>75/75-95</u> 2.5 in DMR/C ((65/65 - <u>150</u>)) <u>75/75-170</u>	4.5 in DMR/C 95/75 4.5 in DMR/C 145/75 5.5 in DMR/C 280/125 ((4))4.5 in DMR/C ((65/65-85)) 75/75-95 ((4))4.5 in DMR/C ((65/65-150)) 75/75-170
Pioneer Square Mixed (PSM)	$NA^{(1)}$	$NA^{(1)}$
International District Mixed (IDM) International District Residential (IDR)	3, except 6 for hotels ⁽²⁾ , in IDM 75- 85 ((and IDM 75/85-150)) 4, except 7 for hotels ⁽³⁾ , in IDM 85/85-170 3 in IDM ((150/85-150)) 165/85-170 ((4))1.5	3, except 6 for hotels ⁽²⁾ , in IDM 75-85 4, except 7 for hotels ⁽³⁾ , in ((and)) IDM ((75/85- 150))85/85-170 ((6))7 in IDM ((150/85- 150))165/85-170 1.5, except 2 if 50 percent or more of the total gross floor area on the lot is in residential use
International District Residential/Commercial (IDR/C)	$((3))\underline{4}$, except $((6))\underline{7}$ for hotels $(((2)))^{(3)}$	((3)) $\underline{4}$, except ((6)) $\underline{7}$ for hotels(($^{(2)}$)) $^{(3)}$
Downtown Harborfront 1 (DH1)	NA	NA
Downtown Harborfront 2 (DH2)	2.5	Development standards regulate maximum FAR
Pike Market Mixed (PMM)	7	7

Footnotes to Table A for 23.49.011

Template last revised December 1, 2016

2. Chargeable floor area shall not exceed the applicable base FAR except as

expressly authorized pursuant to this Chapter 23.49.

⁽¹⁾ NA = Not Applicable, except in subsection 23.49.180.E.

⁽²⁾ In the IDM 75-85 ((and IDM 75/85-150 zones)) zone, hotel use may be combined with up to 3 FAR of other chargeable floor area, up to a total of 6 FAR.

⁽³⁾ In the IDM 85/85-170 and the IDR/C zones, hotel use may be combined with other chargeable floor area, provided that the total chargeable floor area of uses other than hotel use does not exceed 4 FAR, and the total chargeable floor area of all uses does not exceed 7 FAR.

2

3

4

5

a. In DOC1, DOC2, and DMC zones that are located outside of South Downtown, if chargeable floor area above the base FAR is allowed on a lot for development that includes a new structure and the project is located within the Local Infrastructure Project Area for Downtown and South Lake Union as shown on Map A for 23.58A.044, the first increment of chargeable floor area above the base FAR, shown for each zone in Table B for 23.49.011, shall be gained by acquiring regional development credits pursuant to Section 23.58A.044.

6 be gained by acquiring regional development credits pursuant to Section 23.58A.044.

Table B for 23.49.011 First increment of FAR above the base FAR achieved through acquisition of regional development credits Zone FAR All DOC1 zones 1.0 All DOC2 zones 0.75 DMC 340/290-440 0.50 DMC 145, DMC 170, and DMC 240/290-440

additional chargeable floor area above the first increment of FAR that exceeds the base FAR

may be obtained only by qualifying for floor area bonuses pursuant to Section 23.49.012 or

Section 23.49.013, or by the transfer of TDR pursuant to Section 23.49.014, or both, except as

otherwise expressly provided in this subsection 23.49.011.A.2. If the requirements of subsection

23.49.011.A.2.a do not apply, the first increment of floor area that exceeds the base FAR shall be

b. In DOC1, DOC2, DH2, and DMC zones outside of South Downtown,

7

8

9

10

11 12

13

14

zero.

c. In no event shall the use of bonuses, TDR, or regional development credits, or any combination of them, be allowed to result in chargeable floor area in excess of the maximum as set forth in Table A for 23.49.011, except that a structure on a lot in a planned community development pursuant to Section 23.49.036 or a combined lot development pursuant

Template last revised December 1, 2016

1 to Section 23.49.041 may exceed the FAR otherwise permitted on that lot, provided the 2 chargeable floor area on all lots included in the planned community development or combined 3 lot development as a whole does not exceed the combined total permitted chargeable floor area. 4 d. Except as otherwise provided in this subsection 23.49.011.A.2.d or 5 subsections 23.49.011.A.2.f or 23.49.011.A.2.h, and except in South Downtown, not less than 6 five percent of all floor area above the base FAR to be gained on any lot, excluding any floor 7 area gained under subsections 23.49.011.A.2.a, 23.49.011.A.2.j, and 23.49.011.A.2.k, shall be 8 gained through the transfer of Landmark TDR, to the extent that Landmark TDR are available. 9 Landmark TDR shall be considered "available" only to the extent that, at the time of the Master 10 Use Permit application to gain the additional floor area, The City of Seattle is offering Landmark 11 TDR for sale, at a price per square foot no greater than the total bonus contribution under Section 12 23.49.012 for a project using the cash option for both housing and child care facilities. An 13 applicant may satisfy the minimum Landmark TDR requirement in this Section 23.49.011 by 14 purchases from private parties, by transfer from an eligible sending lot owned by the applicant, 15 by purchase from the City, or by any combination of the foregoing. This subsection 16 23.49.011.A.2.d does not apply to any lot in a DMR zone. 17 e. Except as otherwise permitted under subsections 23.49.011.A.2.g, 18 23.49.011.A.2.h, or 23.49.011.A.2.l, on any lot outside of South Downtown except a lot in a 19 DMR zone, the total amount of chargeable floor area gained through bonuses under Section 20 23.49.012, together with any housing TDR and Landmark housing TDR used for the same 21 project, shall equal 75 percent of the amount, if any, by which the total chargeable floor area to 22 be permitted on the lot exceeds the sum of:

1	1) The base FAR, as determined under this Section 23.49.011 and
2	Section 23.49.032 if applicable, plus;
3	2) Any chargeable floor area gained on the lot pursuant to
4	subsections 23.49.011.A.2.a, 23.49.011.A.2.g, 23.49.011.A.2.h, 23.49.011.A.2.j, and
5	23.49.011.A.2.k. Except in South Downtown, at least half of the remaining 25 percent shall be
6	gained by using TDR from a sending lot with a major performing arts facility, to the extent
7	available, and the balance of the 25 percent shall be gained through bonuses under Section
8	23.49.013 or through TDR other than housing TDR, or both, consistent with this Chapter 23.49.
9	TDR from a sending lot with a major performing arts facility shall be considered "available" only
10	to the extent that, at the time of the Master Use Permit application to gain the additional floor
11	area, The City of Seattle is offering such TDR for sale, at a price per square foot not exceeding
12	the prevailing market price for TDR other than housing TDR, as determined by the Director.
13	f. In order to gain chargeable floor area on any lot in a DMR zone outside
14	of South Downtown, an applicant may:
15	1) Use any types of TDR eligible under this Chapter 23.49 in any
16	proportions; or
17	2) Use bonuses under Section 23.49.012 or 23.49.013, or both,
18	subject to the limits for particular types of bonus under Section 23.49.013; or
19	3) Combine such TDR and bonuses in any proportions.
20	g. On any lot in a DMC 145 or DMC 240/290-440 zone, in addition to the
21	provisions of subsection 23.49.011.A.2.e, an applicant may gain chargeable floor area above the
22	first increment of FAR above the base FAR through use of DMC housing TDR, or any

1 combination of DMC housing TDR with floor area gained through other TDR and bonuses as 2 prescribed in subsection 23.49.011.A.2.e. 3 h. If the amount of bonus development sought in any permit application 4 does not exceed 5,000 square feet of chargeable floor area, the Director may permit such floor 5 area to be achieved solely through the bonus for housing and child care. 6 i. No chargeable floor area above the base FAR shall be granted to any 7 proposed development that would result in significant alteration to any designated feature of a 8 Landmark structure, unless a certificate of approval for the alteration is granted by the 9 Landmarks Preservation Board. 10 j. On a lot entirely in a DOC1 zone, additional chargeable floor area equal 11 to 1.0 FAR may be permitted above the increment achieved through a commitment as prescribed 12 in subsection 23.49.011.A.2.a, or above the base FAR after expiration of that subsection 13 23.49.011.A.2.a, on a lot that includes one or more qualifying Landmarks, subject to the 14 following conditions: 15 1) The structure is rehabilitated to the extent necessary so that all 16 features and characteristics controlled or designated by ordinance pursuant to Chapter 25.12 or 17 Ordinance 102229 are in good condition and consistent with the applicable ordinances and with 18 any certificates of approval issued by the Landmarks Preservation Board, all as determined by 19 the Director of Neighborhoods; and 20 2) A notice shall be recorded in the King County Recorder's 21 Office, in form satisfactory to the Director, regarding the bonus allowed and the effect thereof 22 under the terms of this Chapter 23.49. For purposes of this Section 23.49.011, a "qualifying 23 Landmark" is a structure that:

Brennon Staley/Dennis Meier/Eric McConaghy/Lish	Whitson
OPCD MHA Chinatown-ID Implementation ORD	
D3	

1 a) Has a gross floor area above grade of at least 5,000 2 square feet; 3 b) Is separate from the principal structure or structures 4 existing or to be developed on the lot, except that it may abut and connect with one such 5 structure along one exterior wall; 6 c) Is subject, in whole or in part, to a designating ordinance 7 pursuant to Chapter 25.12, or was designated pursuant to Ordinance 102229; and 8 d) Is on a lot on which no improvement, object, feature, or 9 characteristic has been altered or removed contrary to any provision of Chapter 25.12 or any 10 designating ordinance. A qualifying Landmark for which a bonus is allowed under this 11 subsection 23.49.011.A.2.j shall be considered a public benefit feature, but shall not be 12 considered an amenity for purposes of Section 23.49.013. For so long as any of the chargeable 13 floor area allowed under this subsection 23.49.011.A.2.j remains on the lot, each qualifying 14 Landmark for which such bonus was granted shall remain designated as a Landmark under 15 Chapter 25.12 and the owner shall maintain the exterior and interior of each qualifying 16 Landmark in good condition and repair and in a manner that preserves the features and 17 characteristics that are subject to designation or controls by ordinance, and that maintains 18 compliance with all applicable requirements of federal, state and local laws, ordinances, regulations, and restrictions. 19 20 k. On a lot entirely in a DOC1 zone, as an incentive to maintain diversity 21 in the scale of downtown development, additional floor area equal to 0.5 FAR may be granted 22 above the increment achieved through a commitment as prescribed in subsection 23 23.49.011.A.2.a, or above the base FAR after expiration of subsection 23.49.011.A.2.a, on a lot

	Brennon Staley/Dennis Meier/Eric McConaghy/Lish Whitson OPCD MHA Chinatown-ID Implementation ORD D3
1	that includes one or more qualifying small structures, subject to the conditions in this subsection
2	23.49.011.A.2.k.
3	1) A "qualifying small structure" is one that satisfies all of the
4	following standards:
5	a) The gross floor area of the structure above grade is a
6	minimum of 5,000 square feet and does not exceed 50,000 square feet;
7	b) The height of the structure is 125 feet or less, not
8	including rooftop features as specified in subsection 23.49.008.D;
9	c) The structure was not constructed or substantially
10	structurally modified since July 13, 1982; and
11	d) The structure is not occupied by parking above the
12	ground floor.
13	2) If the structure is removed from the lot or ceases to be a
14	qualifying small structure, then any development on the portion of the lot previously occupied by
15	the structure, defined by a rectangle enclosing the exterior walls of the structure as they exist at
16	the time the bonus is granted and extended to the nearest street frontage, shall be limited to a
17	maximum floor area of 50,000 square feet for all uses and a maximum height of 125 feet,
18	excluding any rooftop features as specified in subsection 23.49.008.D.
19	3) A notice shall be recorded with the King County Recorder's
20	Office, in form satisfactory to the Director, regarding the bonus allowed and the effect thereof
21	under the terms of this Chapter 23.49.
22	4) Bonus floor area under this subsection 23.49.011.A.2.k may not
23	be granted on the basis of a Landmark structure for which bonus floor area is allowed under

1	subsection 23.49.011.A.2.j, but may be allowed on the basis of a different structure or structures
2	that are on the same lot as a Landmark structure for which such bonus floor area is allowed.
3	1. Additional floor area in the PSM 85-120 zone is subject to subsection
4	23.49.180.E.
5	m. In IDM, DMR, and DMC zones within South Downtown, chargeable
6	floor area in excess of the base FAR may be obtained only by qualifying for floor area bonuses
7	pursuant to Sections 23.58A.024 and 23.49.013, or by the transfer of TDR pursuant to Section
8	23.49.014, or both, and except as permitted in subsection 23.49.011.A.2.h, only if the conditions
9	of this subsection 23.49.011.A.2.m also are satisfied:
10	1) For a new or existing structure, the applicant shall make a
11	commitment that the proposed development will meet the green building standard and shall
12	demonstrate compliance with that commitment, all in accordance with Chapter 23.58D.
13	2) Seventy-five percent of the chargeable floor area in excess of
14	base FAR shall be gained through bonuses under Section 23.58A.024 or through use of Housing
15	TDR from within South Downtown.
16	3) Twenty-five percent of the chargeable floor area in excess of
17	base FAR shall be gained by one or any combination of TDR or public open space amenities,
18	subject to the conditions and limits of this Section 23.49.011, Section 23.49.013, Section
19	23.49.014, and the following:
20	a) TDR that may be used on a lot in South Downtown are
21	limited to South Downtown Historic TDR, open space TDR from within South Downtown, or
22	any combination of these consistent with this Chapter 23.49; and

1 b) Amenities eligible for a bonus on a lot in South 2 Downtown are limited to public open space amenities pursuant to Section 23.49.013. 3 3. In a DOC1, DOC2, DRC, or DMC zone, for a lot that includes a qualifying 4 Landmark structure with a performing arts theater, the base FAR specified in Table A for 5 23.49.011 is increased by 4 FAR, or by the amount of FAR between the base and maximum FAR of the zone, whichever is less, provided that the conditions of this subsection 23.49.011.A.3 are 6 7 met. a. For purposes of this subsection 23.49.011.A.3, a "qualifying Landmark 8 structure with a performing arts theater" is a structure that is a designated Landmark pursuant to 9 10 Chapter 25.12 and that meets the following: 11 1) The structure was built before 1930; 12 2) The structure contains performing arts theater space that has 13 combined seating capacity in one or more venues for at least 800; and 14 3) The structure is subject to an ordinance granting incentives for 15 and imposing controls on the Landmark structure. 16 b. At the time a qualifying Landmark structure with a performing arts 17 theater uses the additional base FAR, either on the site or through transfer of TDR to another 18 site, the following conditions shall be met: 19 1) The performing arts theater use established under approved 20 permits, including combined seating capacity in one or more venues for at least 800, shall be 21 ensured by binding covenants between the property owner and the City for at least 40 years from 22 the first use of any of the additional base FAR, either on the site or through the first transfer of 23 any TDR to another site; and

2

3

4

5

6

7

8

9

10

11

12

13

14

15

16

17

18

19

20

21

22

23

2) The Director, after consulting with the property owner, determines, as a Type I decision, that the property owner has executed a contract(s) with one or more theater groups or performing arts organizations for regularly scheduled use of the Landmark structure for live performances and that the anticipated use of the Landmark theater structure for live theater performances, combined with any other use of the structure, is adequate to contribute sufficiently to the presence of live theater in the Downtown Historic Theatre District established by Resolution 31341 and to support the desired level of activity in the area near the Landmark structure. In making this determination, the Director shall consider the following: a) The extent and duration of the contract(s) between the property owner and one or more theater groups or performing arts organizations for regularly scheduled use of the Landmark structure for live performances; b) The presence of uses in the structure that will contribute to activity in the area beyond the typical workday hours; and c) Programmed use of the Landmark structure by other activities during periods when the structure is not in use for live performances; and 3) Any use of the additional base FAR on the site complies with all provisions of the designating ordinance and Chapter 25.12. c. If a Landmark structure is on a lot that is not entirely regulated by a designating ordinance, then the area used to calculate the additional base FAR is the area of the footprint of the Landmark structure. d. A lot that uses the additional base FAR on the site as allowed by this subsection 23.49.011.A.3 is not allowed to gain chargeable floor area under subsection 23.49.011.A.2.j.

e. If a qualifying Landmark structure with a performing arts theater is on a lot that is not entirely regulated by a designating ordinance, then the additional base FAR may be transferred as TDR to another site, or may be used on the site on the portion of the lot that is within the footprint of the Landmark structure, but shall not be used elsewhere on the lot.

4. The Master Use Permit application to establish any bonus development under this subsection 23.49.011.A.4 shall include a calculation of the amount of bonus development sought and shall identify the manner in which the conditions to such bonus development shall be satisfied. The Director shall, at the time of issuance of any Master Use Permit decision approving any such bonus development, issue a Type I decision as to the amount of bonus development to be allowed and the conditions to such bonus development, which decision may include alternative means to achieve bonus development, at the applicant's option, if each alternative would be consistent with this Section 23.49.011 and any other conditions of the permit, including Design Review if applicable.

* * *

Section 6. Section 23.49.013 of the Seattle Municipal Code last amended by the ordinance introduced as Council Bill 118940, is amended as follows:

23.49.013 Bonus floor area for amenities

A. An applicant may achieve a portion of the chargeable floor area to be established in addition to base FAR through bonuses for amenities, subject to the limits in this Chapter 23.49. Amenities for which bonuses may be allowed are limited to:

1. Public open space amenities, including hillside terraces on sites shown as eligible for bonuses on Map 1J, urban plazas in DOC1, DOC2, and DMC 340/290-440 zones, parcel parks in DOC1, DOC2, DMC, DMR, DH2, and IDM zones, public atria in DOC1, DOC2,

	Brennon Staley/Dennis Meier/Eric McConaghy/Lish Whitson OPCD MHA Chinatown-ID Implementation ORD D3
1	DMC 340/290-440, and DMC 85/((65-150)) <u>75-170</u> zones, and green street improvements and
2	green street setbacks on designated green streets;
3	2. Hillclimb assists or shopping corridors on sites shown as eligible for these
4	respective bonuses on Map 1J;
5	3. Human services uses as follows:
6	a. Information and referral for support services;
7	b. Health clinics;
8	c. Mental health counseling services;
9	d. Substance abuse prevention and treatment services;
10	e. Consumer credit counseling;
11	f. Day care services for adults; and
12	g. Jobs skills training services;
13	4. Public restrooms; and
14	5. Transit station access for fixed rail transit facilities.
15	B. Standards for amenities
16	1. Location of amenities. Amenities provided by the applicant by performance
17	shall be located on the lot using the bonus, except as follows:
18	a. Green street improvements may be located within an abutting right-of-
19	way subject to applicable Director's rules.
20	b. An open space amenity, other than green street improvements, may be
21	on a lot other than the lot using the bonus, provided that it is within a Downtown zone and all of
22	the following conditions are satisfied:

1 1) The open space must be open to the general public without 2 charge, must meet the eligibility conditions of the Downtown Amenity Standards, and must be 3 one of the open space features cited in subsection 23.49.013.A.1. 4 2) The open space must be within 1/4 mile of the lot using the 5 bonus, except as may be permitted pursuant to subsection 23.49.013.B.1.b.4. 6 3) The open space must have a minimum contiguous area of 5,000 7 square feet, except as may be permitted pursuant to subsection 23.49.013.B.1.b.4. 8 4) Departures from standards for the minimum size of off-site open 9 space and maximum distance from the project may be allowed by the Director as a Type I 10 decision if the Director determines that if such departures are approved, the proposed open space 11 will meet the additional need for open space caused by the project, and improve public access to 12 the open space compared to provision of the open space on-site. 13 5) The owner of any lot on which off-site open space is provided to 14 meet the requirements of this Section 23.49.013 shall execute and record an easement or other 15 instrument in a form acceptable to the Director assuring compliance with the requirements of this 16 Section 23.49.013, including applicable conditions of the Downtown Amenity Standards. 17 c. Public restrooms shall be on a ground floor; shall satisfy all codes and 18 accessibility standards; shall be open to the general public during hours that the structure is open 19 to the public, although access may be monitored by a person located at the restroom facility; 20 shall be maintained by the owner of the structure for the life of the structure that includes the 21 bonused space; and shall be designated by signs sufficient so that they are readily located by 22 pedestrians on an abutting street or public open space. The Director is authorized to establish 23 standards for the design, construction, operation, and maintenance of public restrooms qualifying

for a bonus, consistent with the intent of this subsection 23.49.013.B.1.c to encourage the provision of accessible, clean, safe, and environmentally sound facilities.

2. Options for provision of amenities. Amenities must be provided by performance except as expressly permitted in this Section 23.49.013. The Director may accept a cash payment for green street improvements and a related voluntary agreement from the applicant, subject to this Section 23.49.013, the Downtown Amenity Standards, and ((the Green Street)) Director's Rule 11-2007 or its successor, if the Director determines that improvement of a green street abutting or in the vicinity of the lot within a reasonable time is feasible. The cash payment must be in an amount sufficient to improve fully 1 square foot of green street space for each 5 square feet of bonus floor area allowed for such payment. The cash payment shall be maintained in a restricted account and shall be used to improve a green street abutting or in the vicinity of the lot.

3. Ratios and limits. Amenities may be used to gain floor area according to the applicable ratios, and subject to the limits in Section 23.49.011 and in Table A for 23.49.013.

Table A for 23.49.013 Downtown amenities										
Amenity	Zone location of lots eligible to use bonus							Bonus	Maximum	
	DOC1	DOC2	DMC 340/290-440	DH2, DMC 145, DMC 170, DMC 85/((65-150)) <u>75-170</u> , and DMC 240/290-440	DRC	DMR	IDM		(in square feet) of floor area eligible for a bonus or maximum floor area gain	
Hillside Terrace	5:11 6.000				6,000					
Urban Plaza	X	X	X					5:1	15,000	
Commercial Parcel Park	X	X	X	X			X	5:1	7,000	

Table A for 23.49.013
Downtown amenities

Amenity	Zone location of lots eligible to use bonus							Bonus	Maximum
	DOC1	DOC2	DMC 340/290-440	DH2, DMC 145, DMC 170, DMC 85/((65-150)) <u>75-170</u> , and DMC 240/290-440	DRC	DMR	IDM	ratio	(in square feet) of floor area eligible for a bonus or maximum floor area gain
Residential Parcel Park			X	X		X	X	5:1	12,000
Green Street Parcel Park	Eligible	for bonu	s only on lots a	abutting a design	nated gree	en street		5:1	7,000
Public Atrium	X	X	X					5:1	5,500
Green Street Improvement	Eligible for bonus only on lots abutting a designated green street 5:1					No limit			
Green Street Setback	Eligible for bonus only on lots abutting a designated green street that are not subject to property line street wall requirement 1:1 the le of green s					10 times the length of lot's green street frontage			
Hillclimb Assist	Only eligible for bonus at locations specified on Map 1J of Chapter 23.49 Not applicabl gain of 0.5 FAR								
Shopping Corridor	Only eligible for bonus at locations specified on Map 1J of Chapter 23.49 5:1 7,200								
Transit Station Access	X	X	X	X	X	X		Not Applicabl e	Maximum gain of 1.0 FAR
Public Restroom	X	X	X	X	X	X		7:1	No limit
Human Services	X	X	X	X	X	X		7:1	10,000

"X" indicates that bonus is potentially available.

4. Downtown Amenity Standards

a. The Director shall approve a feature for a bonus if the Director

determines that the feature satisfies the eligibility conditions of the Downtown Amenity

Standards, and that the feature carries out the intent of this Section 23.49.013 and the guidelines

6 in the Downtown Amenity Standards.

1

2

3

4

1	b. The Director may allow departures from the eligibility conditions in the
2	Downtown Amenity Standards as a Type I decision, if the applicant can demonstrate that the
3	amenity better achieves the intent of the amenity as described in this Chapter 23.49 and the
4	Downtown Amenity Standards, and that the departure is consistent with any applicable criteria
5	for allowing the particular type of departure in the Downtown Amenity Standards.
6	c. The Director may allow departures from the eligibility conditions in the
7	Downtown Amenity Standards as a Type I decision, to allow floor area in a Landmark structure
8	satisfying the standards of subsection 23.49.011.A.2.j or in a small structure satisfying the
9	standards of subsection 23.49.011.A.2.k to qualify as floor area eligible for a bonus if adapted to
10	serve as a hillclimb assist, museum, shopping corridor, or public atrium amenity.
11	d. The Director may condition the approval of a feature for a bonus as
12	provided in the Downtown Amenity Standards.
13	5. Open space amenities. Open space amenities must be newly constructed on a
14	lot in a Downtown zone in compliance with the applicable provisions of this Chapter 23.49 and
15	the Downtown Amenity Standards.
16	6. Declaration. If amenities are to be provided on-site for purposes of obtaining
17	bonus floor area, the owner shall execute and record a declaration in a form acceptable to the
18	Director identifying the features and the fact that the right to develop and occupy a portion of the
19	gross floor area on the site is based upon the long-term provision and maintenance of those
20	amenities.
21	7. Duration; alteration. All bonused amenities shall be provided and maintained in
22	accordance with the applicable provisions of this Section 23.49.013 and the Downtown Amenity

Brennon Staley/Dennis Meier/Eric McConaghy/Lish Whitson OPCD MHA Chinatown-ID Implementation ORD D3

- any use based upon TDR, will be issued for development that includes TDR until the applicant's
- 2 possession of TDR is demonstrated according to rules promulgated by the Director to implement
- 3 this Section 23.49.014.

Table A for 23.49.014 Permitted use of TDR

	Types of TDR							
Zones ¹	Within-block TDR	Housing TDR	DMC Housing TDR	Landmark TDR and Landmark Housing TDR	Open Space TDR	South Downtown Historic TDR		
DOC1 and DOC2	S, R	S, R	X	S, R	S, R	R		
DRC	S, R ²	S, R ²	X	S, R ²	S, R ²	R		
DMC 340/290-440	S, R	S, R	S	S, R	S, R	R		
DMC 145 and DMC 240/290-440	S ³	S, R	S, R	S, R	S, R	R		
DMC 170	X	S, R	S, R	S, R	S, R	R		
DMC ((85)) <u>95</u> and DH2	X	S, R	X	S, R	S, R	R		
DMC 75 and DMC 85/((65-150)) <u>75-170</u>	X	S	X	S	S	R		
DMR	X	S, R ⁴	X	S, R ⁴	S, R ⁴	R ⁴		
IDR	X	S	X	X	S	S		
IDR/C	X	S	X	X	S, R ⁵	S		
IDM	X	S, R	X	X	S, R ⁵	S, R		
PSM	X	S	X	X	S 5	S, R		

S = Eligible sending lot.

Footnotes to Table A for 23.49.014

R = Eligible receiving lot.

X = Not permitted.

¹ Development rights may not be transferred to or from lots in the PMM or DH1 zones.

² Transfers to lots in a DRC zone are permitted only from lots that also are zoned DRC.

Table A fo	r 23.49.014
Permitted	use of TDR

			Types of	TDR		
Zones ¹	Within-block TDR	Housing TDR	DMC Housing TDR	Landmark TDR and Landmark Housing TDR	_	South Downtown Historic TDR

³ Transfers are permitted only from lots zoned DMC to lots zoned DOC1.

1

3

4

5

6

7

8

9

10

11

12

13

14

* * *

Section 8. Subsection 23.49.023.G of the Seattle Municipal Code, which section was last amended by Ordinance 125163, is amended as follows:

23.49.023 Extra residential floor area and hotel floor area in South Downtown;

transferable development potential (TDP); limits on TDP sending sites

* * *

G. Extra floor area for hotel use in IDM ((75/85-150)) 85/85-170. In a mixed_use development that includes residential use and hotel use in an IDM ((75/85-150)) 85/85-170 zone, extra floor area for hotel use above base height limits may be gained under this Section 23.49.023 on the same terms and conditions as extra residential floor area if the structure otherwise qualifies to exceed base height limits under subsection 23.49.208.E. If extra residential floor area is gained for the same development, it shall be combined with any such extra floor area in hotel use for all purposes under this Section 23.49.023 and under Chapter 23.58A.

⁴ Transfers to lots in a DMR zone are permitted only from lots that also are zoned DMR except that transfer of TDR to a lot in a DMR zone located in South Downtown is permitted from any eligible sending lot in South Downtown.

⁵ Transfers of open space TDR to lots in South Downtown are permitted only from lots that are also located in South Downtown.

	Brennon Staley/Dennis Meier/Eric McConaghy/Lish Whitson OPCD MHA Chinatown-ID Implementation ORD D3
1	Section 9. Subsection 23.49.156.B of the Seattle Municipal Code, which section was last
2	amended by Ordinance 125291, is amended as follows:
3	23.49.156 Downtown Mixed Residential, minimum lot size
4	* * *
5	B. This subsection 23.49.156.B applies within DMR zones in South Downtown.
6	1. The minimum lot size for any structure greater than ((85)) 95 feet in height is
7	40,000 square feet.
8	2. To meet the minimum lot size requirement, a lot may be combined with one or
9	more abutting lots, whether occupied by existing structures or not, provided that the total area of
10	the combined lots meets the minimum lot size requirement and the lot coverage of the proposed
11	and any existing structures does not exceed the applicable lot coverage limits in Section
12	23.49.158.
13	* * *
14	Section 10. Subsection 23.49.158.C of the Seattle Municipal Code, last amended by the
15	ordinance introduced as Council Bill 118940, is amended as follows:
16	23.49.158 Downtown Mixed Residential, coverage and floor size limits
17	* * *
18	C. In South Downtown, the following coverage limits apply:
19	1. For structures up to $((85))$ <u>95</u> feet in height, coverage limits are shown in Table
20	B for 23.49.158:
21	((Table B for 23.49.158
22	Percent Coverage Permitted by Height Range

For Structures Up To 85 Feet in Height in South Downtown))

Table B for 23.49.158 Percent coverage permitted for structures 95 feet in height or less in South Downtown				
Height of portion of structure	Percent of lot coverage permitted			
65 feet or less	No limit			
Greater than 65 feet up to ((85)) 95 feet	75((%))			

2

3

4

5

7

requirements

8

9

11

12

13

14

15

16

17

18

2. For buildings greater than ((85)) 95 feet in height, portions of structures above 65 feet in height are limited to 50 percent lot coverage.

Section 11. Subsection 23.49.164.D of the Seattle Municipal Code, which section was last amended by Ordinance 125291, is amended as follows:

23.49.164 Downtown Mixed Residential, maximum width, depth, and separation

* * *

- D. Facade width limits and separation requirements in South Downtown. On a lot in a DMR/C zone in South Downtown, the following standards apply:
- 1. For the portion of a structure ((65)) 75 feet in height or less, the maximum width of a street-facing facade is 250 feet.
- 2. For the portion of a structure above ((65)) 75 feet in height, the maximum width of a street-facing facade is 120 feet.
- 3. At all levels above ((65)) 75 feet in height, separate structures on a lot and separate portions of the same structure must be separated at all points by a minimum horizontal distance of 20 feet, or as specified in subsections 23.49.164.D.4 and 23.49.164.D.5 for structures separated by a mid-block corridor.

1 4. At all levels above 45 feet and up to ((85)) 95 feet in height, structures 2 separated by a mid-block corridor must be separated at all points by a minimum horizontal 3 distance of 45 feet, unless subsection 23.49.164.D.6 applies. 4 5. At all levels above ((85)) 95 feet in height, structures separated by a mid-block 5 corridor must be separated at all points by a minimum horizontal distance of 55 feet, unless 6 subsection 23.49.164.D.6 applies. 7 6. If a mid-block corridor abuts a side lot line that is not a street lot line, at all 8 levels above 45 feet structures on that lot must set back from that side lot line at all points by a 9 minimum horizontal distance of 45 feet. 10 7. Waiver or modification of requirements, limits, and standards 11 a. For developments in the International Special Review District, the 12 Director may waive or modify the requirements, limits, and standards referred to in subsection 13 23.49.164.D.2 and 23.49.164.D.3 as a Type I decision if, upon consultation with the Director of 14 Neighborhoods, the Director determines that waiving or modifying a requirement, limit, or 15 standard will increase availability of affordable housing meeting the provisions of subsection 16 23.49.164.D.7.b and will better meet the goals and objectives of Section 23.66.302. 17 b. For purposes of this subsection 23.49.164.D.7, housing is affordable if 18 it receives public funding and/or an allocation of federal low-income housing tax credits, and is 19 subject to a regulatory agreement, covenant, or other legal instrument recorded on the property

title and enforceable by The City of Seattle, Washington State Housing Finance Commission,

State of Washington, King County, U.S. Department of Housing and Urban Development, or

other similar entity as approved by the Director of Housing, which restricts at least 40 percent of

36

Template last revised December 1, 2016

20

21

	Brennon Staley/Dennis Meier/Eric McConaghy/Lish Whitson OPCD MHA Chinatown-ID Implementation ORD D3
1	the units to occupancy by households earning no greater than 60 percent of median income, and
2	controls the rents that may be charged, for a minimum period of 40 years.
3	Section 12. Subsection 23.49.208.E of the Seattle Municipal Code, which section was last
4	amended by Ordinance 123589, is amended as follows:
5	23.49.208 International District Mixed, structure height
6	* * *
7	E. In an IDM ((75/85-150)) <u>85/85-170</u> zone, the applicable height limit is ((75)) <u>85</u> feet
8	unless:
9	1. ((all)) All floor area above a height of ((75)) 85 feet is in residential use; or
10	2. ((in)) In a mixed-use development that includes hotel use, the following
11	conditions are met:
12	a. ((the)) The mixed-use development is on a lot with at least 40,000
13	square feet of the lot area located in an IDM $((75/85-150))$ 85/85-170 zone;
14	b. ((fifty)) Fifty percent or more of the gross floor area on the lot,
15	excluding parking, is in residential use; and
16	c. ((hotel)) Hotel use is the only type of non-residential use located above
17	((75)) 85 feet.
18	* * *
19	Section 13. Section 23.49.212 of the Seattle Municipal Code, enacted by Ordinance
20	123589, is amended as follows:
21	23.49.212 International District Mixed, upper_level development standards
22	A. In an IDM ((75/85-150)) <u>85/85-170</u> zone, upper_level development standards include
23	upper_level setbacks and ((façade)) facade modulation.

8

9

10

11

12

13

14

15

16

17

18

19

20

21

22

Weller Street exceeding a height of 85 feet, an upper-level setback with an average depth of at 3 least 15 feet from abutting street lot lines along the entire street frontage of the structure is 4 required above a height of 45 feet. The minimum depth permitted for any portion of a setback

1. Upper-level setbacks south of S. Weller Street. For structures south of S.

- 5 required under this subsection 23.49.212.A.1 is 10 feet. The maximum depth of a setback that
- 6 can be used for calculating the average setback is 30 feet.
 - 2. Upper-level setbacks north of S. Weller Street. North of S. Weller ((St.)) Street, a continuous setback of at least 15 feet from abutting street lot lines is required for portions of a structure above 85 feet in height, except that no setback is required from street lot lines abutting S. Weller Street.
 - 3. Green street upper-level setback. If a lot abuts a designated green street, a continuous upper-level setback of at least 20 feet is required for all portions of structures above a height of 45 feet along the green street lot line.
 - 4. ((Façade)) Facade modulation. For a structure that exceeds 85 feet in height, modulation is required for the portion of a street-facing ((façade)) facade above 45 feet in height if any part of the ((façade)) facade above that height is located less than 15 feet from street lot lines and the ((façade)) facade above that height exceeds a length of 110 feet measured parallel to the street lot line. Projections from the street-facing ((façade)) facade or any other facade, such as balconies, within 15 feet of street lot lines or their projection, are included in this measurement of length. If ((facade)) facade modulation is required, a portion of the ((facade)) facade with a minimum length of 30 feet must be set back a minimum depth of 15 feet from street lot lines at all levels above 45 feet.

- B. In the IDM ((150/85-150)) 165/85-170 zone, upper_level development standards include upper-level setbacks and ((façade)) facade modulation.
- 1. Upper_level setback. For lots abutting Maynard Avenue S., a continuous upper-level setback of at least 15 feet from the lot line abutting Maynard Avenue S. is required for portions of a structure above 45 feet in height.
- 2. ((Façade)) Facade modulation. For structures exceeding 85 feet in height, modulation is required for portions of the street-facing facade exceeding 65 feet in height and located less than 10 feet from a street lot line. The maximum length of a street-facing ((façade)) facade without modulation is 110 feet, measured parallel to the street lot line. Projections from the street-facing ((façade)) facade, such as balconies, are included in the measurement of length. Where ((façade)) facade modulation is required, a portion of the ((façade)) facade must set back a minimum depth of 10 feet from street lot lines for a minimum length of 30 feet.

Section 14. Section 23.49.242 of the Seattle Municipal Code, last amended by Ordinance 124843, is amended as follows:

23.49.242 International District Residential, development standards

A. Scope((±)); application to mixed-use structures. The provisions of this Section 23.49.242 apply in IDR and IDR/C zones. If residential and non-residential uses are combined in the same structure, the standards specified for the respective categories of use apply to that portion of the structure occupied by those uses. If uses subject to different standards are combined on the same story of a structure, the standards for the predominant use in the story apply. For purposes of this Section 23.49.242, ((live/work)) live-work uses are considered entirely ((nonresidential)) non-residential.

B. Minimum lot size requirement. The minimum lot size is 21,000 square feet for any structure exceeding a height of ((150)) 170 feet excluding rooftop features.

3

C. Coverage limits((-))

4

5

excluding rooftop features on lots of 8,000 square feet or less in IDR zones, or to structures 125

6

feet in height or less excluding rooftop features on lots of any size in IDR/C zones, or to rooftop

7

features that are identified in Section 23.66.332.

8

2. For structures ((150)) 170 feet in height or less, coverage limits are shown in

1. Upper-level coverage limits do not apply to structures 85 feet in height or less

9

Table A for 23.49.242.

10

11

((Table A for 23.49.242

Coverage Limits Per Story for Structures 150 Feet in Height or Less))

Table A for 23.49.242 Coverage limits per story for structures 170 feet in height or less				
Height of story ¹	Floor area permitted per story			
	Stories with residential uses as the predominant use	Stories with non-residential/live- work uses as the predominant use		
65 feet or less	No limit	No limit		
Greater than 65 feet up to 125 feet	75% of lot area	No limit		
Greater than 125 feet up to ((150)) 170 feet	65% of lot area	Not applicable		

Footnote to Table A for 23.49.242

12

13 3. For structures exceeding ((150)) 170 feet in height excluding rooftop features

14

that include non-residential uses as the predominant use on any story wholly or in part above 45

15

feet in height, coverage limits are shown in Table B for 23.49.242.

If any part of a story is above a given height, the limit applies as if the entire story were above that height.

- 1 ((Table B for 23.49.242
- 2 Coverage Limits Per Story for Structures Exceeding 150 Feet in Height With Stories in
- 3 **Predominantly Non-Residential/Live-Work Use Above 45 feet in Height**))

Table B for 23.49.242 Coverage limits per story for structures exceeding 170 feet in height with stories in predominantly non-residential/live-work use above 45 feet in height					
Height of story ¹					
45 feet or less	No limit				
Greater than 45 feet up to 125 feet	For stories with ((nonresidential)) non-residential uses as the predominant use: no limit For stories predominantly in residential use: ((35%)) 40% of lot area, or an average gross floor area of 9,000 square feet, whichever is greater, provided that no single story exceeds a gross floor area of 11,500 square feet ²				
Greater than 125 feet ((up to 240 feet))	((35%)) 40% of lot area or an average gross floor area per story of 9,000 square feet, whichever is greater, provided that no single story exceeds a gross floor area of 11,500 square feet ²				

Footnotes to Table B for 23.49.242

- 4. For structures exceeding ((150)) <u>170</u> feet in height excluding rooftop features
- 6 that include residential uses as the predominant use on every story wholly or in part above 45
- 7 | feet in height, coverage limits are shown in Table C for 23.49.242((÷)).
- 8 ((Table C for 23.49.242

4

- 9 Coverage Limits Per Story for Structures Exceeding 150 Feet in Height
- 10 With All Stories in Residential Use Above 45 feet in Height))

¹ If any part of a story is above a given height, the limit applies as if the entire story were above that height.

² The stories eligible for coverage limit averaging are all of those that have floor areas predominantly in residential use. Averaging rules and further restrictions are in subsection 23.49.242.C.5.

Table C for 23.49.242

feet))

1

2

3

4

5

6

7

8

9

10

11

12

Coverage limits per story for structures exceeding 170 feet in height with all stories in residential use above 45 feet in height

Height of story ¹	Floor area permitted per story
45 feet or less	No limit
Greater than 45 feet up to 85 feet	75% of lot area
Greater than 85 feet ((up to 240)	((35%)) 40% of lot area, or an average gross floor area of 9,000 square feet per story, whichever is greater, provided that no single story exceeds

a gross floor area of 11,500 square feet²

Footnotes to Table C for 23.49.242

5. For any structure greater than ((150)) 170 feet in height excluding rooftop

features, gross floor area of any story that is eligible for coverage limit averaging under Table B for 23.49.242 or Table C for 23.49.242 shall not exceed ((35)) 40 percent of the lot area, unless the average gross floor area of all stories eligible for averaging is no more than 9,000 square feet per story; and in any case no single story above a height of 85 feet shall exceed a gross floor area of 11,500 square feet. For purposes of this subsection 23.49.242.C.5, gross floor area for any

story of less than 4,000 square feet is assigned a value of 4,000 square feet for the purpose of

calculating average floor area.

D. Setbacks

1. The following minimum setbacks are required for structures on lots abutting a green street designated on Map 1F or another map identified in a note to Map 1F:

¹ If any part of a story is above a given height, the limit applies as if the entire story were above that height.

² The stories eligible for coverage limit averaging are those that are above 85 feet. Averaging rules and further restrictions are in subsection 23.49.242.C.5.

a. In an IDR zone, a continuous upper-level setback of 15 feet is required from the green street lot line for all portions of the structure above 45 feet in height. This setback is not required if a structure is 65 feet in height or less, except on Maynard Avenue S.

b. In an IDR/C zone, a continuous setback of 6 feet is required at street level from the green street lot line. For a structure exceeding 85 feet in height, a continuous upper-level setback of 16 feet is required from the green street lot line for all portions of the structure above a height of 65 feet.

2. For a structure exceeding 85 feet in height excluding rooftop features, a continuous upper-level setback of 15 feet is required from each side lot line that is not a street or alley lot line for all portions of the structure above a height of 65 feet.

E. ((Façade)) Facade modulation((-))

- 1. For structures ((150)) 170 feet or less in height excluding rooftop features, modulation is required for the portion of a street-facing facade above 65 feet in height and located less than 15 feet from street lot lines. No modulation is required for portions of a ((façade)) facade set back 15 feet or more from street lot lines.
- 2. For structures exceeding ((150)) 170 feet in height, modulation is required for the portion of a street-facing facade in non-residential use between 65 feet and 125 feet in height and located less than 15 feet from street lot lines. No modulation is required for portions of a ((façade)) facade set back 15 feet or more from street lot lines.
- 3. For portions of structures subject to the modulation requirements of this subsection 23.49.242.E, the maximum length of a street-facing ((façade)) facade without modulation is prescribed in Table D for 23.49.242. For purposes of this subsection 23.49.242.E,

- length is measured parallel to each street lot line and includes projections from the street-facing
- 2 ((façade)) <u>facade</u>, such as balconies.
 - ((Table D for 23.49.242: Façade Modulation))

Table D for 23.49.242 Facade modulation				
Height of portion of structure	Maximum length of un-modulated facade if less than 15 feet from street lot line			
65 feet in height or less	No limit			
Greater than 65 feet up to 125 feet	155 feet			
Greater than 125 <u>feet</u> up to $((150))$ <u>170</u> feet ¹	125 feet			
Footnote to Table D for 23.49.24. Applies only to structures ((150))				

5

6

7

8

9

10

11

12

13

3

4. Any portion of a facade subject to modulation under subsection 23.49.242.E.1

or ((2)) 23.49.242.E.2 that exceeds the maximum length of ((façade)) facade prescribed in Table

D for 23.49.242 must include a portion set back a minimum depth of 15 feet from street lot lines

for a minimum length of 30 feet.

F. Maximum ((Width)) width. For any story predominantly in residential use above 85

feet in height in a structure that exceeds ((150)) 170 feet in height not including rooftop features,

the maximum width along the general north/south axis of a lot (parallel to the ((avenues))

Avenues) is 100 feet. The projection of unenclosed decks and balconies, and architectural

features such as cornices, is disregarded in calculating maximum width.

- 1 Section 15. Table A for 23.58B.040.A of the Seattle Municipal Code, which section was
- 2 last amended by Ordinance 125291, is amended as follows:

23.58B.040 Mitigation of impacts - payment option

4 **

3

Table A for 23.58B.040 Payment calculation amounts: In Downtown, SM-SLU, and SM-U zones

Zone	Payment calculation amount per square foot
DH1/45	Not applicable
DH2/55	Not applicable
DH2/75	\$15.00
DH2/85	Not applicable
DMC 75	\$8.25
DMC 95	\$8.00
DMC 85/((65-150)) <u>75-170</u>	((\$11.75)) <u>\$8.00</u>
DMC 145	\$10.00
DMC 170	\$8.00
DMC 240/290-440	\$10.00
DMC 340/290-440	\$12.50
DOC1 U/450-U	\$14.75
DOC2 500/300-550	\$14.25
DRC 85-170	\$13.50
DMR/C ((65/65-85)) <u>75/75-95</u>	((\$9.75)) <u>\$8.00</u>
DMR/C ((65/65-150)) <u>75/75-170</u>	((\$9.75)) <u>\$8.00</u>
DMR/C 95/75	\$17.50
DMR/C 145/75	\$17.50
DMR/C 280/125	\$14.25
DMR/R 95/65	\$14.00
DMR/R 145/65	\$16.00
DMR/R 280/65	\$16.00
<u>IDM-65-150</u>	Not applicable
<u>IDM-75-85</u>	Not applicable
((All)) IDM <u>85/85-170</u> ((zones))	\$8.00
<u>IDM 165/85-170</u>	<u>\$20.75</u>
IDR ((4 5/125-240)) <u>45/125-270</u>	((\$ 10.00)) <u>\$8.00</u>
IDR ((150)) <u>170</u>	((\$ 10.00)) <u>\$8.00</u>
IDR/C ((125/150-240)) <u>125/150-270</u>	((\$8.00)) <u>\$20.75</u>
PMM-85	Not applicable

Table A for 23.58B.040 Payment calculation amounts: In Downtown, SM-SLU, and SM-U zones

Zone	Payment calculation amount per square foot
All PSM zones	Not applicable
SM-SLU 100/65-145	\$8.00
SM-SLU 85/65-160	Not applicable
SM-SLU 85-280	\$8.00
SM-SLU 175/85-280	\$11.25
SM-SLU 240/125-440	\$10.00
SM-SLU/R 65/95	\$8.25
SM-SLU 100/95	\$8.00
SM-SLU 145	\$9.25
SM-U 85	\$7.00
SM-U/R 75-240	\$20.00
SM-U 75-240	\$20.00
SM-U 95-320	\$20.00

* * *

Section 16. Table A for 23.58B.050 of the Seattle Municipal Code, which section was

last amended by Ordinance 125291, is amended as follows:

23.58B.050 Mitigation of impacts – performance option

5 ***

Table A for 23.58B.050 Performance calculation amounts: In Downtown, SM-SLU, and SM-U zones			
Zone	Performance calculation amount per square foot		
DH1/45	Not applicable		
DH2/55	Not applicable		
DH2/75	9.1%		
DH2/85	Not applicable		
DMC 75	5.0%		
DMC 95	5.0%		
DMC 85/((65-150)) <u>75-170</u>	((7.1%)) <u>5.0%</u>		
DMC 145	6.1%		
DMC 170	5.0%		
DMC 240/290-440	6.1%		

46

1

2

3

Table A for 23.58B.050

Performance calculation amounts:

In Downtown, SM-SLU, and SM-U zones

Zone	Performance calculation amount per square foot
DMC 340/290-440	7.6%
DOC1 U/450-U	8.9%
DOC2 500/300-550	8.6%
DRC 85-170	8.2%
DMR/C ((65/65-85)) <u>75/75-95</u>	((5.9%)) <u>5.0%</u>
DMR/C ((65/65-150)) <u>75/75-170</u>	((5.9%)) <u>5.0%</u>
DMR/C 95/75	10.6%
DMR/C 145/75	10.6%
DMR/C 280/125	8.7%
DMR/R 95/65	8.5%
DMR/R 145/65	9.7%
DMR/R 280/65	9.7%
<u>IDM-65-150</u>	Not applicable
IDM-75-85	Not applicable
((All)) IDM <u>85/85-170</u> ((zones))	5.0%
IDM 165/85-170	7.0%
IDR ((4 5/125-240)) <u>45/125-270</u>	((6.1%)) <u>5.0%</u>
IDR ((150)) <u>170</u>	((6.1%)) <u>5.0%</u>
IDR/C ((125/150-240)) <u>125/150-270</u>	((5.0%)) 7.0%
PMM-85	Not applicable
All PSM zones	Not applicable
SM-SLU 100/65-145	5.0%
SM-SLU 85/65-160	Not applicable
SM-SLU 85-280	5.0%
SM-SLU 175/85-280	6.8%
SM-SLU 240/125-440	6.1%
SM-SLU/R 65/95	5.0%
SM-SLU 100/95	5.0%
SM-SLU 145	5.6%
SM-U 85	5.0%
SM-U/R 75-240	9.0%
SM-U 75-240	9.0%
SM-U 95-320	9.0%

Section 17. Subsection 23.58C.035.B of the Seattle Municipal Code, which section was last amended by Ordinance 125291, is amended as follows:

23.58C.035 Modification of payment and performance amounts

* * *

B. Inability to use certain capacity

1. In a SM-U 75-240 or SM-U 95-320 zone, the performance calculation amount according to Table B for 23.58C.050 shall be reduced to six percent and the payment calculation amount according to Table B for 23.58C.040 shall be reduced such that it is equal to the amount that applies in SM-U 85 if the applicant demonstrates that the site does not meet the minimum lot size required for a highrise structure according to subsection 23.48.615.A.2, or that one or more specific requirements of Sections 23.48.635, 23.48.645, and 23.48.646 would prevent a highrise development from being able to achieve an average highrise floor area of at least 7,500 square feet for stories subject to the highrise floor area limit according to ((subsection)) Section 23.48.645. For purposes of this subsection 23.58C.035.B.1, the following shall apply:

- a. Financial feasibility shall not be considered in determining whether a threshold could be achieved.
- b. Recommendations by a Design Review Board shall not be considered requirements of Title 23.
- 2. In Downtown and SM-SLU zones listed in Table A for 23.58C.035, the payment calculation amount according to Table A for 23.58C.040 and the performance calculation amount according to Table A for 23.58C.050 shall be reduced if all of the conditions of subsections 23.58C.035.B.2.a and 23.58C.035.B.2.b are met. The amount of the reduction shall be as identified in subsections 23.58C.035.B.2.c and 23.58C.035.B.2.d.

Brennon Staley/Dennis Meier/Eric McConaghy/Lish Whitson	
OPCD MHA Chinatown-ID Implementation ORD	
D3	

a. If the development is located in a DOC1 zone, the development has a lot 1 2 size of at least 16,000 square feet. 3 b. The applicant demonstrates that one or more specific requirements of 4 Title 23 directly prohibit the development from being able to achieve the maximum size 5 threshold or the secondary size threshold according to Table A for 23.58C.035 for the zone in which the development is located. For purposes of this subsection 23.58C.035.B.2, the following 6 7 shall apply: 8 1) Financial feasibility shall not be considered in determining 9 whether a threshold could be achieved. 10 2) Recommendations by a Design Review Board shall not be 11 considered requirements of Title 23. 12 3) The development shall be considered able to achieve the secondary or maximum size threshold according to Table A for 23.58C.035 if any portion of the 13 14 development to which this Chapter 23.58C applies containing occupiable space could achieve 15 that size threshold, excluding rooftop features. 16 c. If the project cannot achieve the secondary size threshold for the 17 applicable development standard in Table A for 23.58C.035, the payment calculation amount 18 according to Table A for 23.58C.040 and the performance calculation amount according to Table 19 A for 23.58C.050 shall be reduced by the maximum reduction percentage according to Table A 20 for 23.58C.035. 21 d. If the project can achieve the secondary size threshold, but cannot 22 achieve the maximum size threshold for the applicable development standard in Table A for 23 23.58C.035, the payment calculation amount according to Table A for 23.58C.040 and the

maximum reduction percentage.

6

performance calculation amount according to Table A for 23.58C.050 shall be reduced by a

percentage equal to the maximum reduction percentage in Table A for 23.58C.035 multiplied by

the difference of the maximum size threshold minus the size that could be achieved under

requirements of Title 23 and divided by the difference of the maximum size threshold minus the

secondary size threshold, provided that the total reduction shall never be more than the

Table A for 23.58C.035 Thresholds for modification due to inability to use certain capacity				
Zone	Development standard	Secondary size threshold	Maximum size threshold	Maximum reduction
DH2/75	Height	65 feet	75 feet	25%
DMC 75	Height	65 feet	75 feet	25%
DMC 85/75-170	<u>Height</u>	<u>150 feet</u>	<u>170 feet</u>	10%
DMC 95	Height	85 feet	95 feet	25%
DMC 145	Height	125 feet	145 feet	25%
DMC 170	Height	160 feet	170 feet	25%
DMC 240/290-440	Height	400 feet ¹	440 feet ¹	10%
DMC 340/290-440	Height	400 feet ¹	440 feet ¹	10%
DMR/C 75/75-95	<u>Height</u>	85 feet	95 feet	10%
DMR/C 75/75-170	<u>Height</u>	<u>150 feet</u>	<u>170 feet</u>	10%
DMR/C 95/75	Height	85 feet	95 feet	25%
DMR/C 145/75	Height	125 feet	145 feet	25%
DMR/C 280/125	Height	240 feet	280 feet	25%
DMR/R 95/65	Height	85 feet	95 feet	25%
DMR/R 145/65	Height	125 feet	145 feet	25%
DMR/R 280/65	Height	240 feet	280 feet	25%
DOC1 U/450-U	Average tower floor plate for floors above 160 feet in height	13,800 square feet	14,300 square feet	10%

Table A for 23.58C.035 Thresholds for modification due to inability to use certain capacity

Zone	Development standard	Secondary size threshold	Maximum size threshold	Maximum reduction
DOC2 500/300-550	Height	500 feet	550 feet	10%
DRC 85-170	Height	150 feet	170 feet	25%
<u>IDM 85/85-170</u>	<u>Height</u>	<u>150 feet</u>	<u>170 feet</u>	<u>10%</u>
<u>IDM 165/85-170</u>	<u>Height</u>	<u>150 feet</u>	<u>170 feet</u>	<u>10%</u>
IDR 45/125-270	<u>Height</u>	<u>240 feet</u>	<u>270 feet</u>	<u>10%</u>
<u>IDR 170</u>	<u>Height</u>	<u>150 feet</u>	<u>170 feet</u>	25%
IDR/C 125/150-270	<u>Height</u>	240 feet	<u>270 feet</u>	<u>10%</u>
SM-SLU 85-280	Height	240 feet((⁴))	280 feet((⁴))	10%
SM-SLU 100/65-145	Height	125 feet((⁵))	145 feet((⁵))	10%
SM-SLU 100/95	Height	85 feet	95 feet	10%
SM-SLU 145	Height	125 feet	145 feet	10%
SM-SLU 175/85-280	Height	240 feet((²))	280 feet((2)) $_{4}$	10%
SM-SLU 240/125-440	Height	400 feet((³))	440 feet((³)) <u>5</u>	10%
SM-SLU/R 65/95	Height	85 feet	95 feet	25%

Table A for 23.58C.035 Thresholds for modification due to inability to use certain capacity				
Zone	Development standard	Secondary size threshold	Maximum size threshold	Maximum reduction
Footnotes to Table A for 23		section 23.49.039	9.A, the seconda	ary size

¹ If the development meets the standards of subsection 23.49.039.A, the secondary size threshold shall be 160 feet and the maximum size threshold shall be 170 feet.

* * *

Section 18. Table A for 23.58C.040 of the Seattle Municipal Code, which section was

last amended by Ordinance 125291, is amended as follows:

23.58C.040 Affordable housing – payment option

5 ***

6

1

2

3

^{((&}lt;sup>2</sup>—If the development is located in the South Lake Union Seaport Flight Corridor as shown on Map A for 23.48.225, the secondary size threshold shall be 85 feet and the maximum size threshold shall be 95 feet. If the development is located outside the South Lake Union Seaport Flight Corridor as shown on Map A for 23.48.225 and meets the standards of subsection 23.48.231.B.1, the secondary size threshold shall be 85 feet and the maximum size threshold shall be 95 feet.

³ If the development meets the standards of subsection 23.48.231.C.1, the secondary size threshold shall be 125 feet and the maximum size threshold shall be 135 feet.

⁴ If the development meets the standards of subsection 23.48.231.B.1, the secondary size threshold shall be 85 feet and the maximum size threshold shall be 95 feet.

⁵ If the development meets the standards of subsection 23.48.231.D.1, the secondary size threshold shall be 65 feet and the maximum size threshold shall be 75 feet.))

² If the development meets the standards of subsection 23.48.231.B.1, the secondary size threshold shall be 85 feet and the maximum size threshold shall be 95 feet.

³ If the development meets the standards of subsection 23.48.231.D.1, the secondary size threshold shall be 65 feet and the maximum size threshold shall be 75 feet.

⁴ If the development is located in the South Lake Union Seaport Flight Corridor as shown on Map A for 23.48.225, the secondary size threshold shall be 85 feet and the maximum size threshold shall be 95 feet. If the development is located outside the South Lake Union Seaport Flight Corridor as shown on Map A for 23.48.225 and meets the standards of subsection 23.48.231.B.1, the secondary size threshold shall be 85 feet and the maximum size threshold shall be 95 feet.

⁵ If the development meets the standards of subsection 23.48.231.C.1, the secondary size threshold shall be 125 feet and the maximum size threshold shall be 135 feet.

Table A for 23.58C.040					
Payment calculation amounts:					
In Downtown, SM-SLU, and SM					
Zone	Payment calculation amount per square foot				
DH1/45	Not Applicable				
DH2/55	Not Applicable				
DH2/75	\$12.75				
DH2/85	Not Applicable				
DMC 75	\$12.75				
DMC 85/((65-150)) <u>75-170</u>	((Not Applicable)) \$20.75				
DMC 95	\$12.75				
DMC 145	\$13.00				
DMC 170	\$5.50				
DMC 240/290-440	\$8.25				
DMC 340/290-440	\$8.25				
DMR/C ((65/65-85)) <u>75/75-95</u>	((Not Applicable)) <u>\$20.75</u>				
DMR/C ((65/65-150)) <u>75/75-170</u>	((Not Applicable)) <u>\$20.75</u>				
DMR/C 95/75	\$12.75				
DMR/C 145/75	\$11.75				
DMR/C 280/125	\$13.00				
DMR/R 95/65	\$12.75				
DMR/R 145/65	\$11.75				
DMR/R 280/65	\$13.00				
DOC1 U/450-U	\$12.00				
DOC2 500/300-550	\$10.25				
DRC 85-170	\$10.00				
((All)) IDM <u>-65-150</u> ((zones))	Not Applicable				
<u>IDM-75-85</u>	Not Applicable				
<u>IDM 85/85-170</u>	\$20.75				
<u>IDM 165/85-170</u>	\$20.75				
All IDR and IDR/C zones	((Not Applicable)) <u>\$20.75</u>				
PMM-85	Not Applicable				
All PSM zones	Not Applicable				
SM-SLU 85/65-160	Not Applicable				
SM-SLU 85-280	\$10.00				
SM-SLU 100/95	\$7.50				
SM-SLU 100/65-145	\$7.75				
SM-SLU 145	\$7.75				
SM-SLU 175/85-280	\$10.00				
SM-SLU 240/125-440	\$10.00				
SM-SLU/R 65/95	\$12.75				
SM-U 85	\$13.25				

3

4

5

2 ***

Section 19. Table A for 23.58C.050 of the Seattle Municipal Code, which section was

last amended by Ordinance 125291, is amended as follows:

23.58C.050 Affordable housing – performance option

6

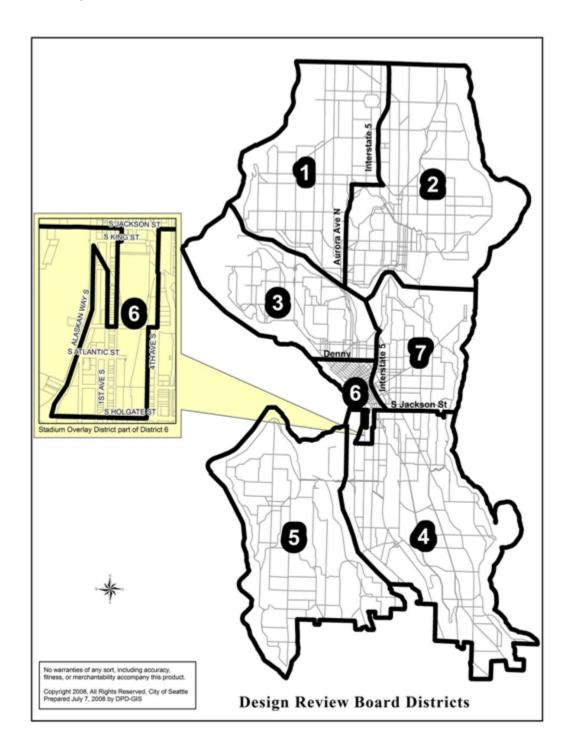
* * *

Table A for 23.58C.050 Performance calculation amounts: In Downtown, SM-SLU, and SM-U zones Percentage set-aside per total number of units to be Zone developed in each structure DH1/45 Not Applicable DH2/55 Not Applicable DH2/75 5.0% DH2/85 Not Applicable **DMC 75** 5.0% DMC 85/((65-150)) 75-170 ((Not Applicable)) 7.0% **DMC 95** 5.0% **DMC 145** 5.1% **DMC** 170 2.1% DMC 240/290-440 3.2% DMC 340/290-440 3.2% DMR/C ((65/65-85)) 75/75-95 ((Not Applicable)) 7.0% DMR/C ((65/65-150)) <u>75/75-170</u> ((Not Applicable)) 7.0% DMR/C 95/75 5.0% DMR/C 145/75 4.6% DMR/C 280/125 5.1% DMR/R 95/65 5.0% DMR/R 145/65 4.6% DMR/R 280/65 5.1% DOC1 U/450-U 4.7% DOC2 500/300-550 4.0% DRC 85-170 3.9% ((All)) IDM-65-150 ((zones)) Not Applicable Not Applicable IDM-75-85 IDM 85/85-170 7.0%

Performance calculation amount	ts:		
In Downtown, SM-SLU, and SM-U zones			
Zone	Percentage set-aside per total number of units to be		
	developed in each structure		
<u>IDM 165/85-170</u>	<u>7.0%</u>		
All IDR and IDR/C zones	((Not Applicable)) 7.0%		
PMM-85	Not Applicable		
All PSM zones	Not Applicable		
SM-SLU 85/65-160	Not Applicable		
SM-SLU 85-280	3.9%		
SM-SLU 100/95	2.9%		
SM-SLU 100/65-145	3.0%		
SM-SLU 145	3.0%		
SM-SLU 175/85-280	3.9%		
SM-SLU 240/125-440	3.9%		
SM-SLU/R 65/95	5.0%		
SM-U 85	6.0%		

Section 20. Map A for Section 23.41.006 of the Seattle Municipal Code, last amended by

Ordinance 123046, is amended as follows:



Map A for 23.41.006 Design Review Board Districts

4

1

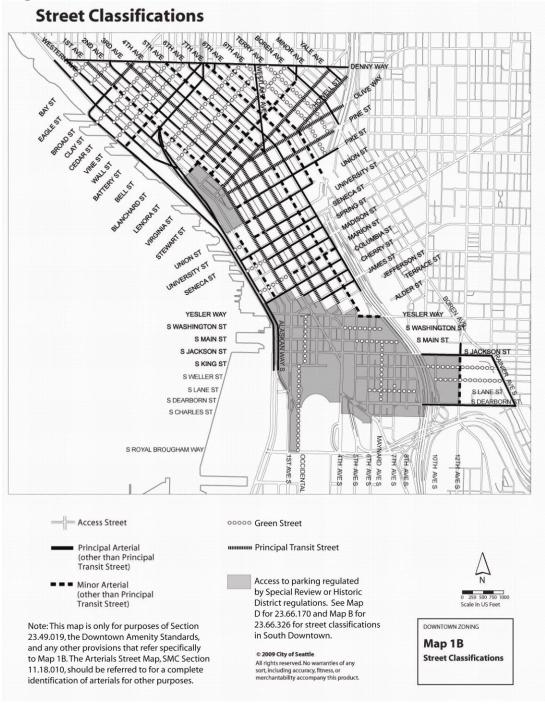
Section 21 Map 1B and Map 1C for Section 23.49 of the Seattle Municipal Code, last amended by Ordinance 123589, and Map 1F, Map 1G, and Map 1H for Section 23.49 of the Seattle Municipal Code, last amended by Ordinance 124680, are amended as follows:

Map 1B Street Classifications

1

2

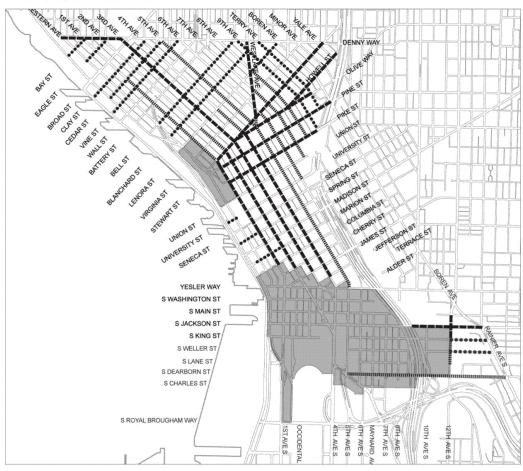
3



Map 1C Sidewalk Widths

1

Sidewalk Widths



•••••• Variable

12' applies to all unmarked streets

18' (when on a one-way street, only the side with transit stops shall be 18'; the other side shall be 15'.)

Sidewalk widths addressed by Special Review or Historic District regulations

© 2009 City of Seattle
All rights reserved. No warranties of any sort, including accuracy, fitness, or merchantability accompany this product.

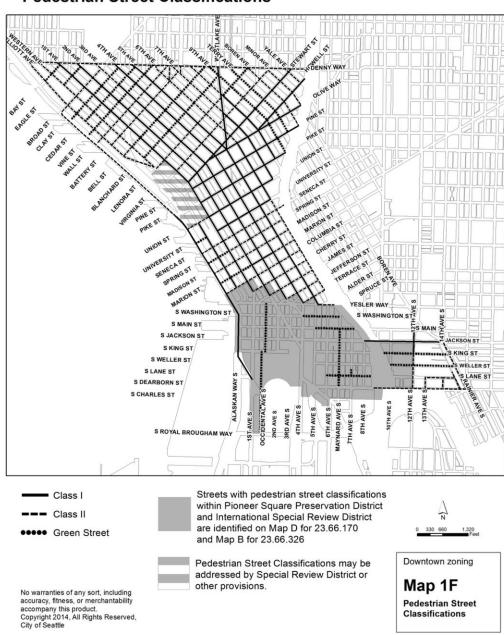
N 250 500 750 1000 cale in US Feet

DOWNTOWN ZONING

Map 1C Sidewalk Widths

Map 1F: Pedestrian Street Classifications

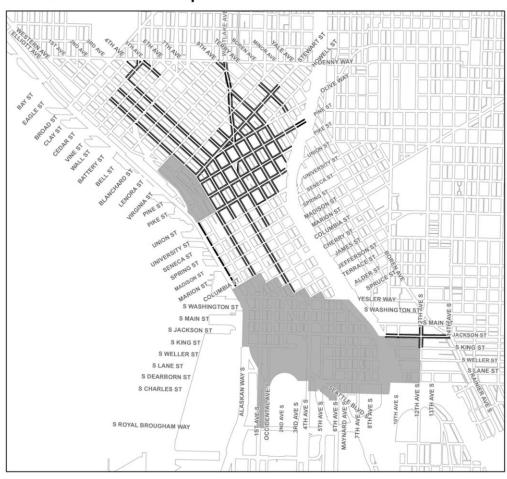
Pedestrian Street Classifications



2

Map 1G: Street Level Uses Required

Street Level Uses Required



Street Level Uses Required

Special Review or Historic Districts

0 300 600 1,200 Feet

Downtown zoning

Map 1G

Street Level Uses Required

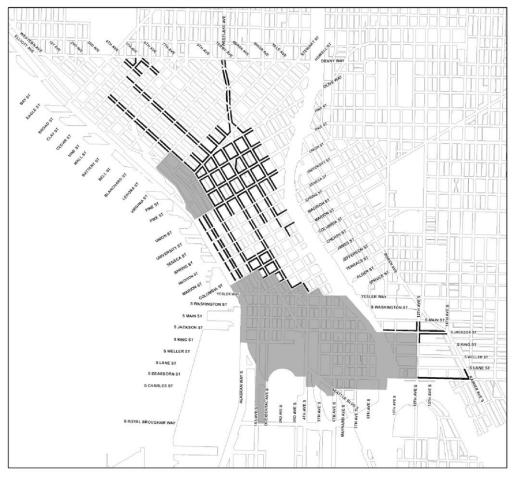
No warranties of any sort, including accuracy, fitness, or merchantability accompany this product. Copyright 2014, All Rights Reserved, City of Seattle

2

Map 1H: Property Line Facades

1

Property Line Facades



Property Line Facades Required

Street facades regulated by Special Review or Historic District Regulations

No warranties of any sort, including accuracy, fitness, or merchantability accompany this product. Copyright 2012, All Rights Reserved, City of Seattle

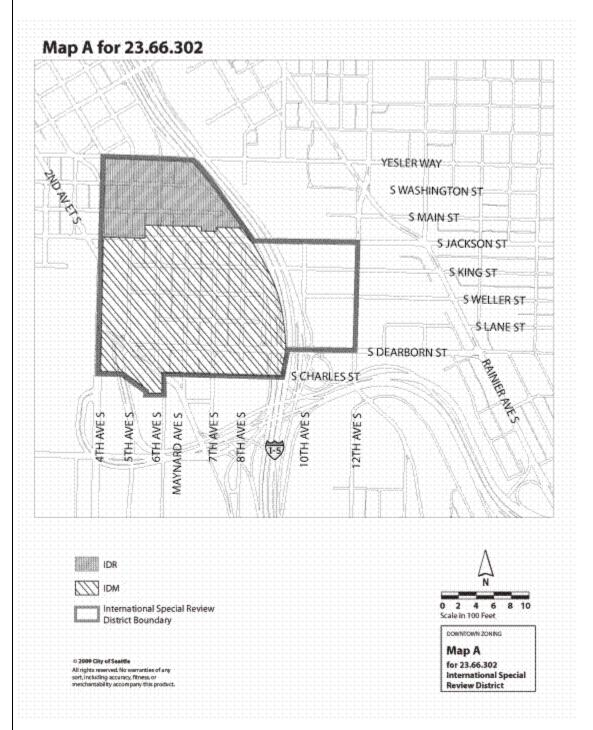


Downtown zoning

Map 1H
Property Line Facades

Section 22. Map A for Section 23.66.302 of the Seattle Municipal Code, last amended by

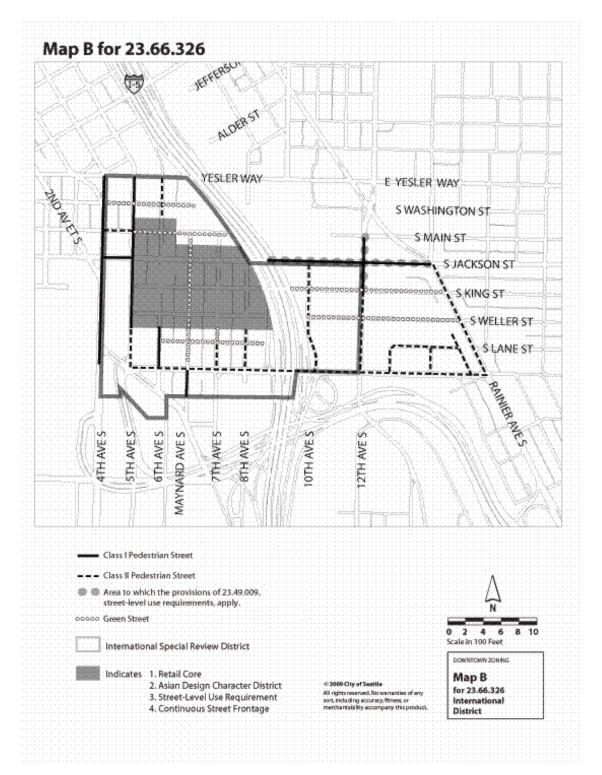
Ordinance 123589, is amended as follows:



1

Section 23. Map B for Section 23.66.326 of the Seattle Municipal Code, last amended by

Ordinance 123589, is amended as follows:



1

Brennon Staley/Dennis Meier/Eric McConaghy/Lish Whitson OPCD MHA Chinatown-ID Implementation ORD Section 24. This ordinance shall take effect and be in force 30 days after its approval by 1 2 the Mayor, but if not approved and returned by the Mayor within ten days after presentation, it 3 shall take effect as provided by Seattle Municipal Code Section 1.04.020. Passed by the City Council the ______ day of _______, 2017, 4 5 and signed by me in open session in authentication of its passage this _____ day of 6 _____, 2017. 7 President ______ of the City Council 8 Approved by me this ______ day of ______, 2017. 9 10 11 Edward B. Murray, Mayor 12 Filed by me this ______ day of _______, 2017. 13 14 Monica Martinez Simmons, City Clerk 15 (Seal) 16 17 18 19 20 21 Exhibits: 22 Exhibit A – Chinatown International District Rezone Map