



BROAD STREET SUBSTATION STREET VACATION REQUEST

Seattle City Council **Sustainability & Transportation Subcommittee**December 04, 2018



HARRISON ST





THOMAS ST



6TH AVE

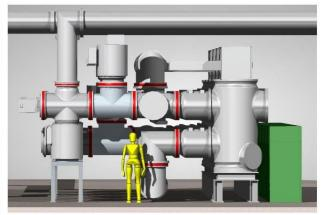
REASON FOR VACATION

Additional space is needed at the existing substation to install equipment necessary for upgrading City and regional power grids and equipment.



ADDITIONAL SUBSTATION EQUIPMENT





GIS





Inductor **Capacitor Bank LCC Cabinet**



EXISTING AND LANDMARKED FACILITIES



























COMMUNITY ENGAGEMENT SUMMARY

Briefings / Open House

Council Briefing July 17, 2018

Uptown Alliance Nov 21, 2017 & Apr 17, 2018

SLU Comm. Council Nov 21, 2017 & Apr 17, 2018

Richard Adler Sep 26, 2016 & Apr 23, 2018

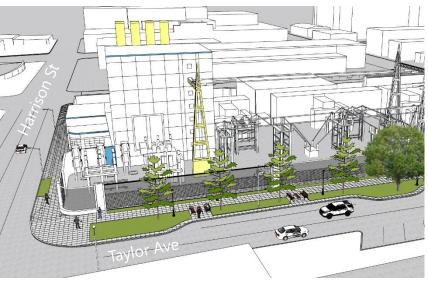
Gates Foundation Nov 2 & 2017 & May 30, 2018

Public Open House Nov 8, 2017

Other:

- Letter to 60+ area property owners and organizations
- Mailer postcard to 7,000 addresses
- Door to door outreach
- Flyers at libraries and community centers
- Website information
- Project brochure







VACATION / NO VACATION COMPARISON

Vacation

- Extend existing fencing, creating a consistent and semi-transparent frame around enclosure and new equipment.
- No impact to landmarked structures
- No impact to circulation and access, utilities, air light or views.

No Vacation

- Creates solid wall at street edge to protect new equipment, impacting pedestrian experience and views into substation.
- Impacts landmarked structures by placing equipment on top of Crane Building



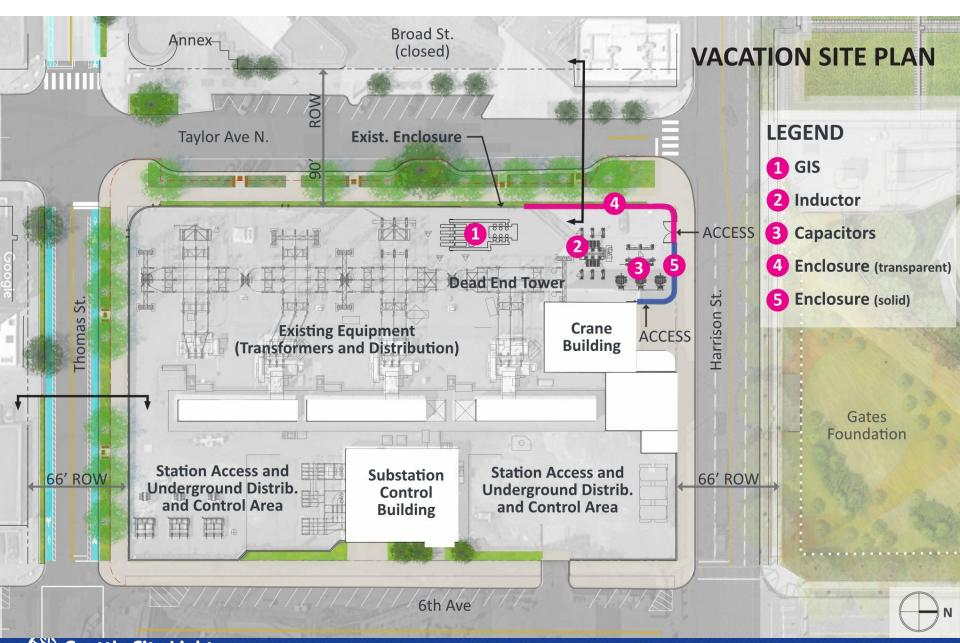
OPEN SPACE COMPARISON

VACATION

4,020 SF

NO VACATION

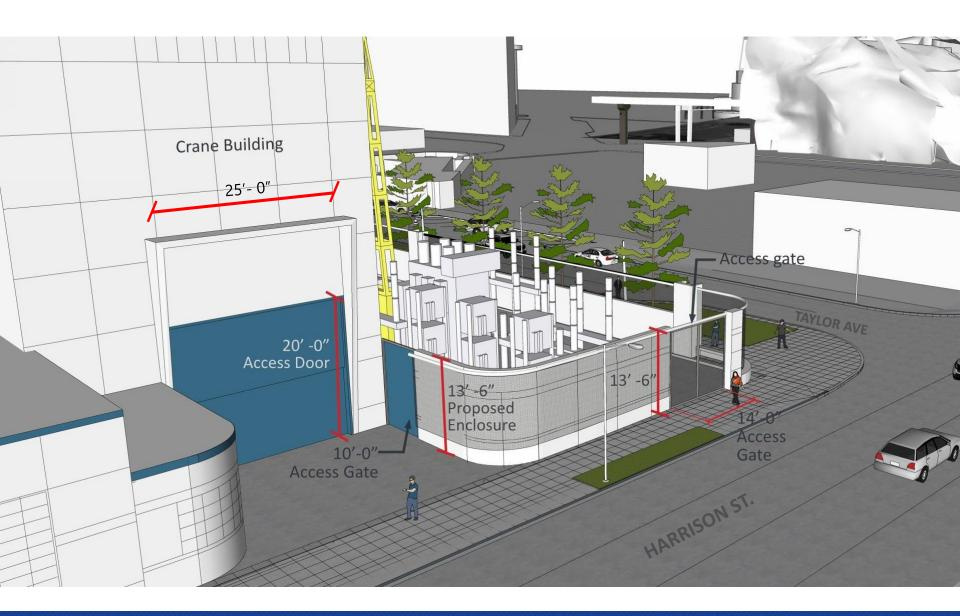
4,300 SF



VACATION PERSPECTIVE



VACATION PERSPECTIVE



VACATION PERSPECTIVE





PUBLIC BENEFITS - SUMMARY



Thomas Street Improvements

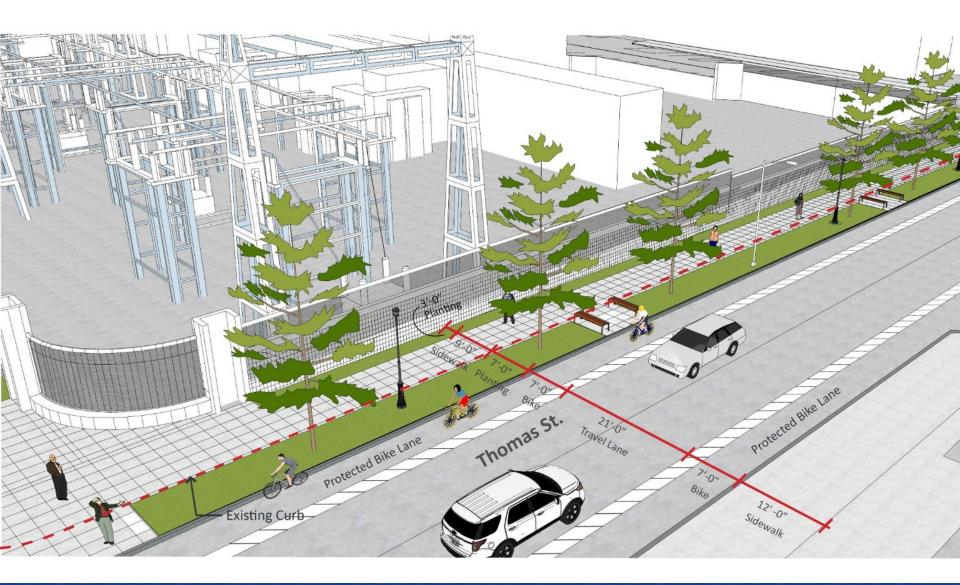
- Missing link w/in the SDOT/WSDOT improvements
- Follows adopted Thomas green street plan
- Incorporates protected bike lane
- Ped lighting, benches, sidewalk replacement & widening, street trees & planting strip
- Eliminate street parking



Taylor Ave Improvements

- Revise curb line and enhance pedestrian zone
- Wider sidewalks and planting zones
- Ped lighting, benches, sidewalk replacement & widening, street trees & planting strip
- Reduction in parking (angled to parallel)

PUBLIC BENEFITS – THOMAS STREET



PUBLIC BENEFITS – THOMAS STREET



PUBLIC BENEFITS – TAYLOR AVE



PUBLIC BENEFITS – TAYLOR AVE



PUBLIC BENEFITS MATRIX

Public Benefits Matrix				
Public Benefit	Description	Quantity	Code Requirement	Estimated Cost
Thomas Street	Sidewalk and planting area	1,960 SF	No	\$195,000
	Street trees	7	No	
	Pedestrian light fixtures	3	No	
	Benches	4	No	
	Protected Bike Lanes	460 LF	No	
	Wayfinding signs	2	No	
Taylor Ave	Sidewalk and planting area	2,060 SF	No	\$290,000
	Street trees	6	No	
	Pedestrian light fixtures	4	No	
	Benches	8	No	
	Bike racks	1	No	
	Wayfinding signs	1	No	

Total \$485,000





Thank You! Questions?