University District and Uptown Neighborhood Design Guidelines

Seattle City Council Planning, Land Use, and Zoning Committee February 6, 2019



Why Update University District Neighborhood Design Guidelin

- Priorities expressed in the University District Urban Design Framework Plan;
- Change in character of the built environment since guidelines were adopted in 2000;
- Significant public investments light rail station at Brooklyn Ave NE;
- Zoning changes adopted in 2017 allow more height and density in new development; and
- Improve compatibility with the Seattle Design Guidelines 2013 update.

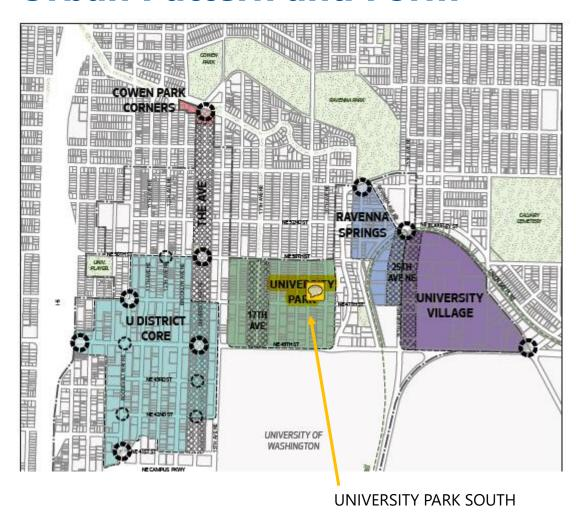


Community Involvement

- Community Workshops
 - Workshop on The Core April 2017
 - Workshop on Public Realm June 2017
 - Workshop on Subareas July 2017
- Community Open House Events
 - Kickoff Meeting March 2017
 - Open House 1 June 2017
 - Open House 2 November 2017
- Community Outreach
 - U District Street Fair May 2017
 - Office Hours
 - Coffee Shop meet ups




CS Context and Site: Urban Pattern and Form



Below

Placemaking Corner



Use upper story step-backs and reflect historic patterns

PL - Public Life Connectivity

PL1.2 Shared Alleys & Mid-Block Connections

- East-west mid-block connections are strongly encouraged
- Design facades adjacent to mid-block pedestrian connections and shared alleys as a second "front" with activating uses
- Install wayfinding elements and creative signage



Creative signage



Lined with shops and seating areas



Balconies overlook space

DC Design Concept: Tall Buildings

- Common to both University District and Uptown Neighborhood Design Guidelines (DC 2.6 "Tall Buildings")
 - Response to Context
 - Tall Form Placement & Design
 - Intermediate Scales
 - Shape & Design all Sides
 - Adjusted Base Scale
 - Ground Floor Uses
 - Façade Depth & Articulation
 - Architectural Presence
 - Landmarks & Wayfinding



Tower designs contribute to the skyline



Transitions to the sky

Uptown

Why Update Uptown Neighborhood Design

Guidelines?

- Priorities expressed in the Uptown Urban Design Framework;
- Establishment of the Uptown Arts and Cultural Coalition in 2017;
- Zoning changes adopted in 2017 to allow more height and density in new development;
- Changes to the Seattle Design Guidelines in 2013 that resulted in duplication with some Neighbor-hood Design Guidelines;
- Formation of the Uptown Alliance Land Use Review Committee to provide early input on proposed development as part of the Design Review process; and
- Future significant public investments— a light rail station and Seattle Center redevelopment.





Community Involvement

- Monthly Meetings with UA Land Use Review Committee (January – April)
- Walking Tour (Feb)
- Feedback on DRAFT (April- June)
 - What's New in North Downtown Community Open House
 - Online Engagement
 - Briefings for Uptown Alliance + Arts and **Cultural Coalition**
 - Office Hours at KEXP
- SEPA Comment Period (Nov)



WEDNESDAY, APRIL 25 Armory Lofts 2-3 4:30-6:30 PM

updates on projects and plans affecting

- North Downtown Mobility
- . Uptown Neighborhood Design
- Republican Street Concept Plan











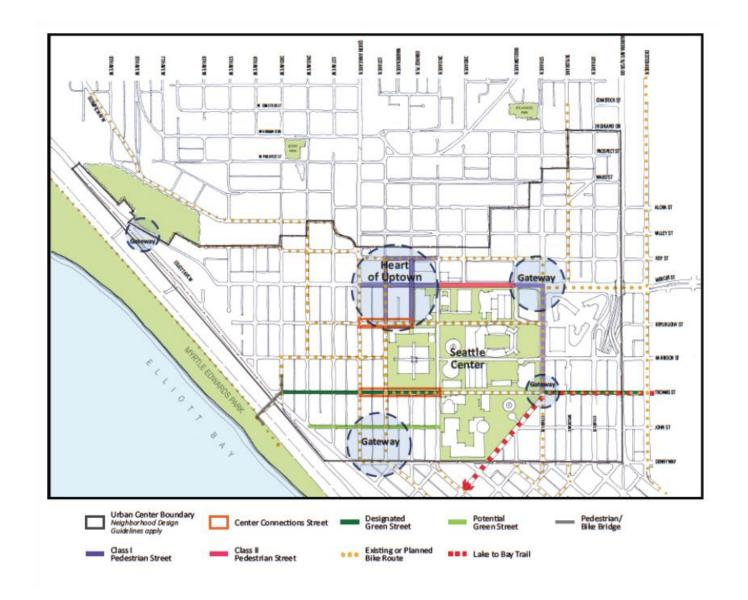
Context & Site

- Design strategies to deal with topography
- Emphasis on habitat, native species
- Important locations: Gateways, Corner Sites and sites adjacent to Seattle Center
- Ways to make the "arts district" visible




Public Life

- Walkable throughout; Outdoor dining throughout
- Most important locations:
 - adjacent to Seattle Center
 - Heart of Uptown
- Entries: pedestrian friendly, secure, enhance the street
- Additional guidance to improve edges for Live/Work
- Smaller retail spaces
- Branded bike racks
- Bus layover facilities



Design Concept

- No "preferred" architectural style
- Opportunities to integrate art
- Individualized storefronts
- Weather protection
- Tall Buildings
- Texture of building materials
- Lighting



University District and Uptown Neighborhood Design Guidelines

Thank You

