



Presentation overview

- Recent progress
- Prioritization process
- Equity
- Risk assessment
- Outreach
- 2019-2024 Proposed Implementation Plan
- Next steps



Seattle is an award-winning bike city

2018: #1 Bicycle City by Bicycling Magazine

2018: #1 New Bikeways—2nd Avenue Protected Bike Lane (PBL) by People for Bikes

2016: #1 New Bike Facility – Westlake PBL by People for Bikes

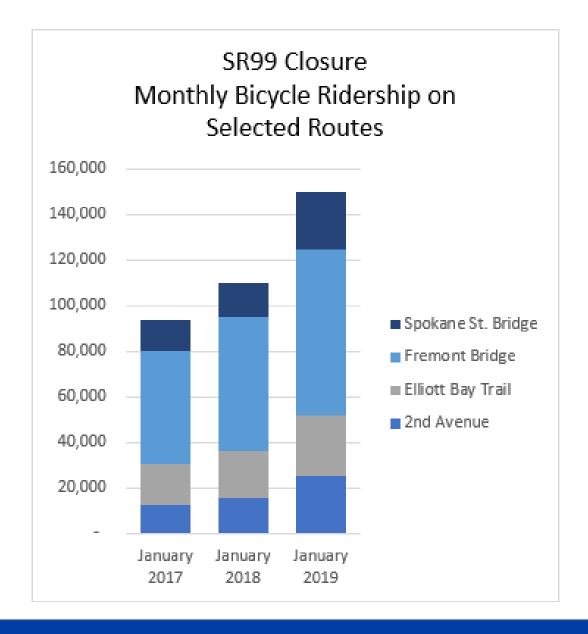
Westlake Protected Bike Lane Project





Data shows more people are riding bikes

- 2018 bike ridership increased by 12% from 2017*
 - 2nd Ave PBL increased 32%
- Bikes were a good travel option during the first chapter of the Seattle Squeeze





^{*} Data based on 4 permanent bike counters at Spokane St, Fremont Bridge, Elliot Bay, and 2nd Ave

Progress in building a complete bike network

- Recently completed
 - West Seattle NGW
 - Columbian Way NGW
 - Rainier N-S NGW
 - 7th Ave PBL
- Under construction for completion in 2019
 - NE 65th St PBL
 - Columbian Way PBL
 - Wilson Ave S PBL
 - Swift/Myrtle/Othello PBL
- In design
 - Center City Bike PBL Network
 - Stone Way and Green Lake PBL
 - N 34th St PBL
 - E Marginal Way PBL
 - Delridge Way SW PBL
 - Eastlake Ave E PBL



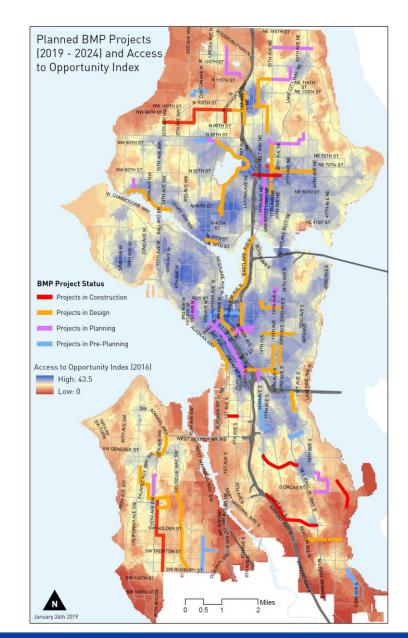
How we prioritize projects in the plan

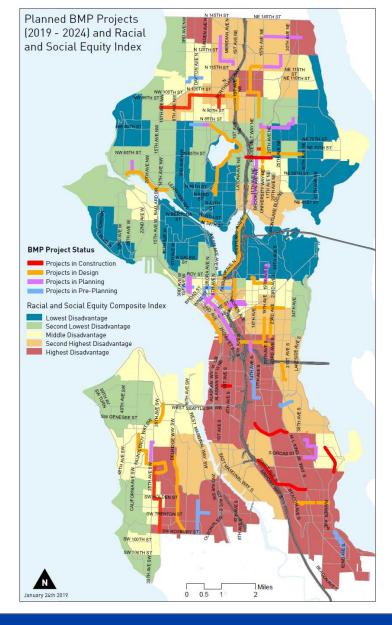
- Quantitative
 - Safety
 - Connectivity
 - Equity
 - Ridership
 - Livability
- Qualitative with Seattle Bike Advisory Board:
 - Leveraging opportunities
 - Project coordination
 - Geographic equity
 - Connectivity to light rail, transit, and Urban Villages
 - Funding availability per the Levy to Move Seattle reassessment



A commitment to equity

- Projects reviewed for geographic balance, socioeconomic factors, health, and accessibility
- Incorporated into quantitative analysis and confirmed through qualitative prioritization processes





Community engagement is welcome on each project

Once the implementation plan is finalized, outreach is conducted for each project at key planning, design and construction milestones

BICYCLE PROJECT DELIVERY PROCESS

Project selected through prioritization process for implementation



Pre-planning

- - Project development and design process:
 - Data collection and technical analysis
 - Initial public engagement
 - Conceptual design alternatives
 - · More public engagement
 - Evaluate the project through the Race and Social Justice Initiative toolkit
 - Preferred design selected
 - · Assess maintenance needs
- Further engage public and develop education materials to clearly explain new designs
- Pre-implementation marketing
- Project implementation
- Post-implementation encouragement programming to publicize new facilities
- Evaluate projects
- Bicycle facility maintenance
- Continue evaluation and consideration for upgrades



Planning



Design



Construction







Operation



New this year: a detailed risk assessment

- Objective: Increase transparency
- Considerations:
 - Design phase
 - Funding levels
 - Potential partnerships
 - Right-of-way requirements
- Next step—gather community input on projects in planning phase




Getting the word out to a wider audience

- Share value of a connected bike network and how projects were selected
- Discuss project list and gather feedback on projects in planning phase
 - April 2: Levy Oversight Committee
 - April 3: Seattle Bicycle Advisory Board (SBAB)
 - April 8 28: Outreach events in North,
 Central, and South Seattle
 - May: Report back to SBAB and Council



2019 - 2024 Implementation Plan basics

- Six-year plan to align with Levy to Move Seattle reassessment
- 62 miles of new bike facilities constructed and designed in current plan
- \$76.8 million in investments (\$63.9M is Levy funding)
- City's commitment to build a connected and safe bike network as Seattle grows



Protected bike lanes, bike lanes, and trails

- Projects address potential safety issues identified in the Bicycle and Pedestrian Safety Analysis
- Connections made:
 - 22 to existing or proposed frequent transit network routes
 - 4 to existing or soon to be open LINK stations
 - 16 provide bicycle connections near schools



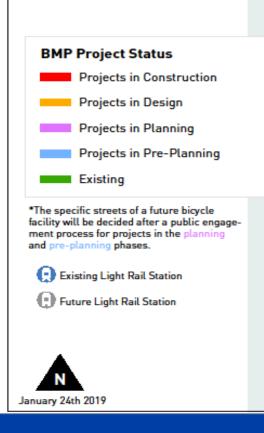
Neighborhood Greenways

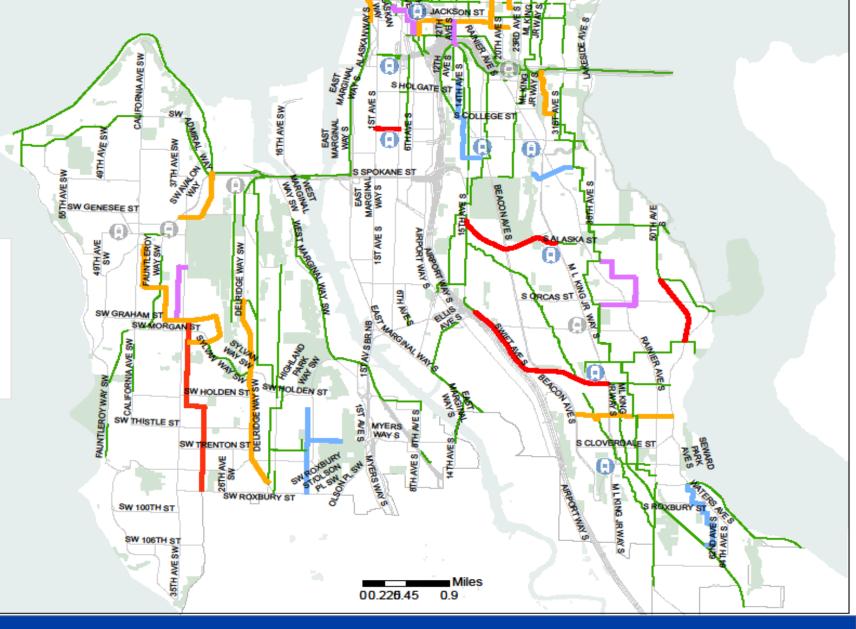
Connections made:

- 10 new Safe Routes to School connections
- 27 projects connect to frequent transit network routes
- 11 projects connect to existing or soon to be open LINK stations

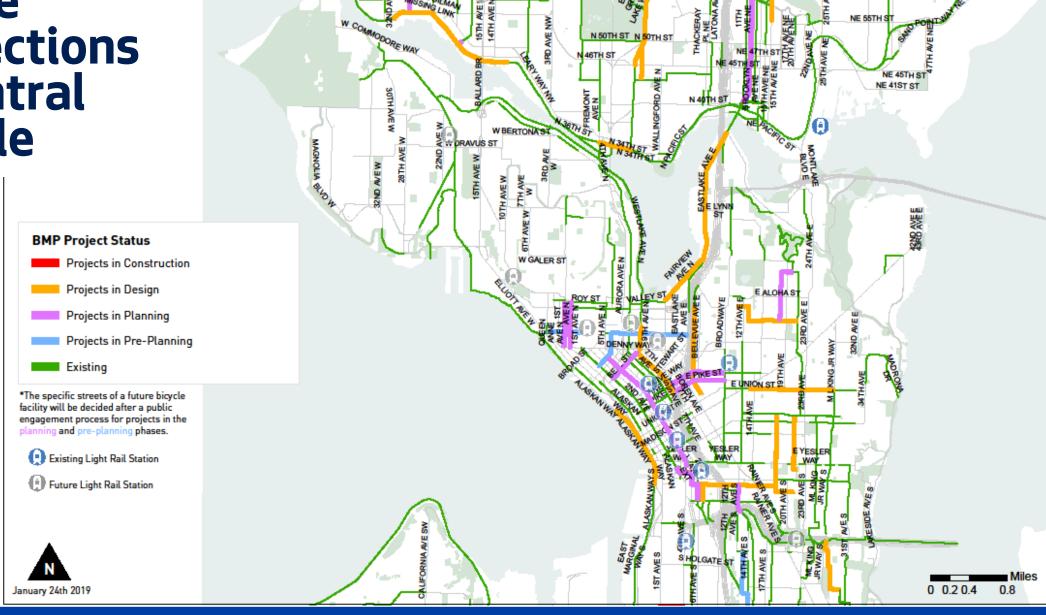


Future connections in South Seattle

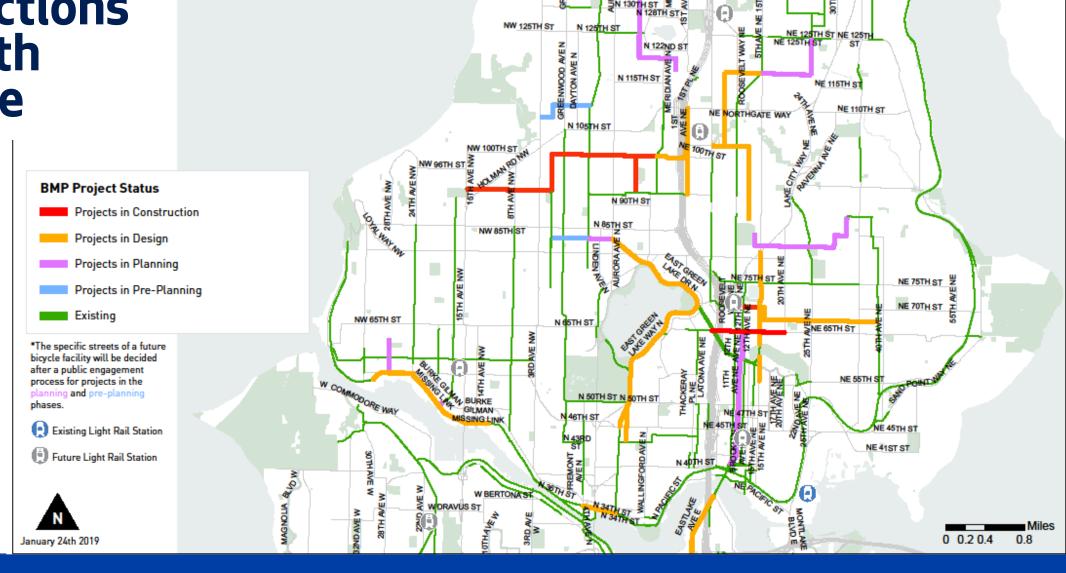




Future connections in Central Seattle



Future connections in North Seattle



N 145TH ST

NE 145TH ST

Next Steps

Date	Activity/action
April 2	Council Transportation Committee briefing
April 2	Levy Oversight Committee briefing
April 3	Seattle Bicycle Advisory Board update
April 8 – 28	Outreach events
May	Final Plan transmitted to City Council
Ongoing	Project specific outreach

Questions?

Jim.Curtin@Seattle.gov Monica.Dewald@Seattle.gov

www.seattle.gov/transportation/document-library/citywide-plans/modal-plans

www.seattle.gov/transportation









