



90% Design Update

City Council Sustainability & Transportation Committee Lorelei Williams, CJ Holt, Maria Koengeter December 3, 2019







# Our vision, mission, and core values



**Vision:** Seattle is a thriving equitable community powered by dependable transportation

Mission: to deliver a transportation system that provides safe and affordable access to places and opportunities

## **Committed to 6 core values:**

- Equity
- Safety
- Mobility
- Sustainability
- Livability
- Excellence








## **Presentation overview**



- Project area and goals
- Existing conditions and project metrics
- Project overview
- Schedule
- Community and business engagement
- Community and business feedback in 2019
- 90% design elements
- Funding
- Next Steps







# **Project area and goals**

## 3 overlapping SDOT/Metro projects

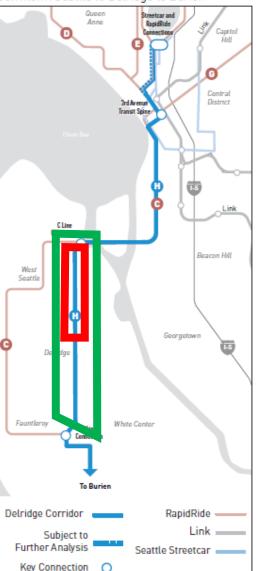
- King County Metro RapidRide H Line **Implementation**
- SDOT Delridge Way SW Paving
- SDOT Delridge Way SW Transit-Plus Multimodal Corridor

## Goals

- Faster and more frequent bus service
- Improved access to transit
- Improved safety for those walking, biking, driving, and riding the bus

#### DELRIDGE - H LINE

Downtown Seattle to Delridge to Burien





## **Delridge Line**







## Metro

- RapidRide H Line implementation
- South Lake Union to Burien via Delridge

## **SDOT**

- Paving, utility upgrades
- Delridge Way SW (north end)

## **SDOT**

- Street rechannelization
- Transit/bike/walk corridor
- Delridge Way SW (West Seattle Bridge to SW Roxbury St)







# **Existing conditions and project metrics**

# **Delridge Way SW project** area

- 4 miles of principal arterial
- 5+ feet of sidewalk on both sides
- Mix of bike lanes and sharrows
- Mix of unrestricted parking and prohibited parking areas
- Average daily traffic
  - 19,000 north end
  - 9,000 south end

## **King County Metro Route 120**

- Connects South Lake Union, downtown Seattle, Delridge, White Center, and Burien
- 9,200 trips each weekday, 5,600 on Saturdays, and 3,900 on Sundays.
- Serves 80 bus stops



### **Evaluation metrics**

<b>+7,100</b>	New Daily Boardings (2035)
187k	Jobs Served (2035)
49k	Residents Served (2035)
39%	of Residents Served are Low Income
48%	of Residents Served are People of Color
34%	of Households Served Do Not Own A Car
10-15%	Travel Time Savings

\*Evaluation based on representative concept, does not include the segment from Seattle City limits to Burien.

Data Sources: King County Metro, Puget Sound Regional Council, US Census American Community Survey 2015 5-Year Estimates

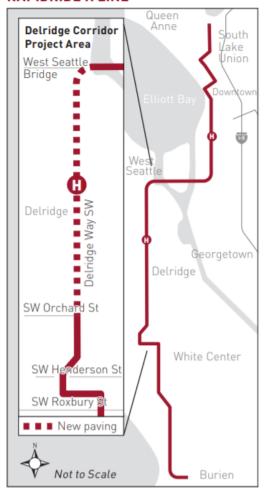






# **Project overview**

#### DELRIDGE WAY SW RAPIDRIDE H LINE



#### **DEDICATED BUS LANES**

Bus-only lanes and queue jumps separate buses from traffic, increasing speed and reliability.



#### SPECIALIZED BUSES

RapidRide buses offer lower floors for easier loading and unloading.



#### **ENHANCED BUS STOPS**

RapidRide stations include real-time arrival information, larger shelters, lighting, and other amenities.



#### COL COL Off-

## OFF-BOARD FARE COLLECTION

Off-board fare collection helps buses move faster as riders can pay fares without waiting in line.

#### SMART SIGNALS

Transit signal priority extends or activates green lights to reduce waiting times for buses at signals.



## BIKE AND PEDESTRIAN CONNECTIONS

Improvements to crossings, neighborhood greenways, and bike lanes will help people access new RapidRide lines and improve safety along the corridor.



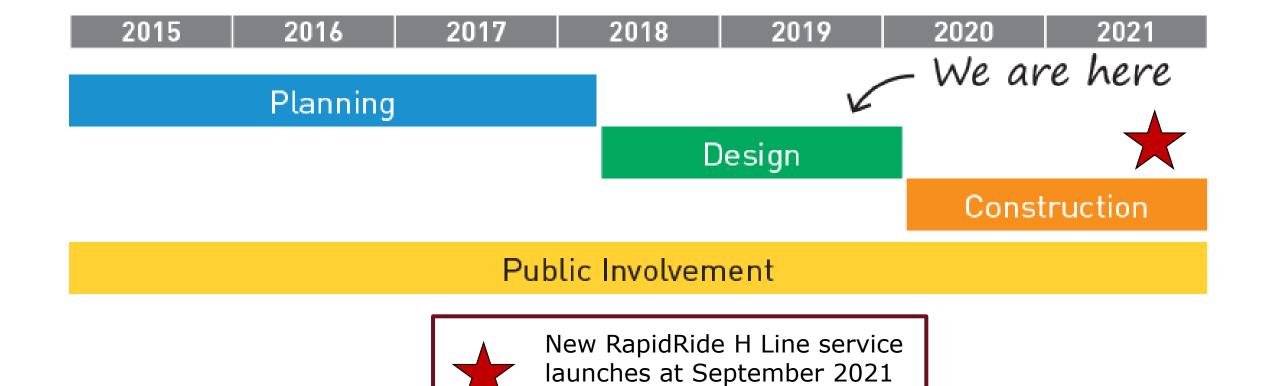






## **Schedule**





Metro service change
















# **Community and business engagement**

#### **Notification and outreach**

- Mailings, social media ads, email listsery updates, flyers, doorto-door outreach, SDOT advisory board briefings
- Public meetings, workshops, open houses, drop-in sessions, online and paper surveys, phone conversations, email correspondence, website updates
- West Seattle Blog, Seattle Transit Blog, Seattle Bike Blog

## **Equity approach**

- Outreach subconsultants: The Vida Agency, G3 Associates, Rule 7, and Latina Creative bring expertise to the team
- In-language: Materials, face-to-face meetings, business discussions, social media postings, digital ads, project phone line
- Translators/interpreters at public events co-hosted with Metro in Seattle and Burien









# Community and business feedback in 2019





## Themes from last phase of outreach

- Add more bike lanes and upgrades to existing neighborhood greenways
- Keep turn lane for Youngstown Cultural Center
- Improve crossing at new SW Findlay St station
- Work with businesses where parking is changing
- Reduce street flooding

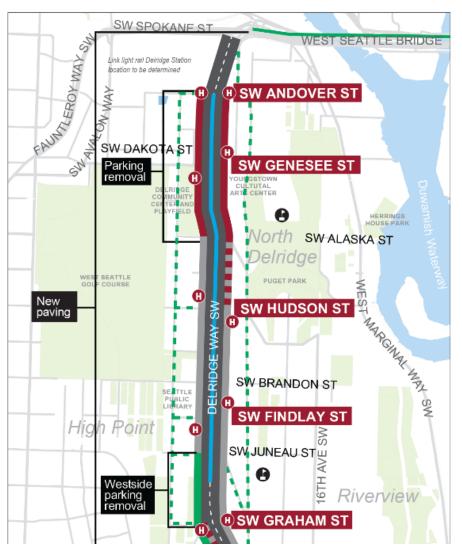


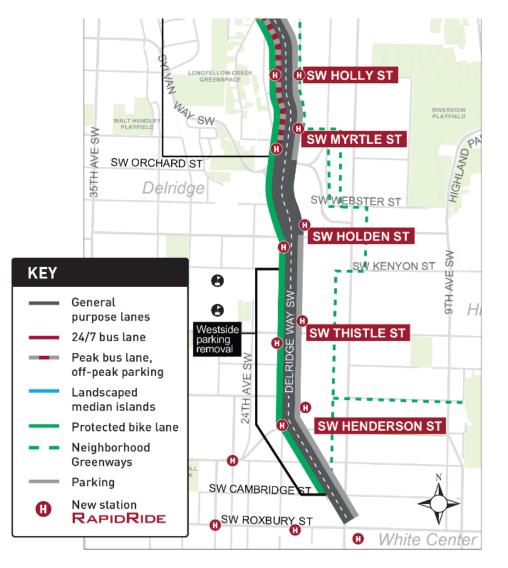




# 90% design elements

- Transit
- Bicycle
- Pedestrian
- Paving
- Parking
- Utilities





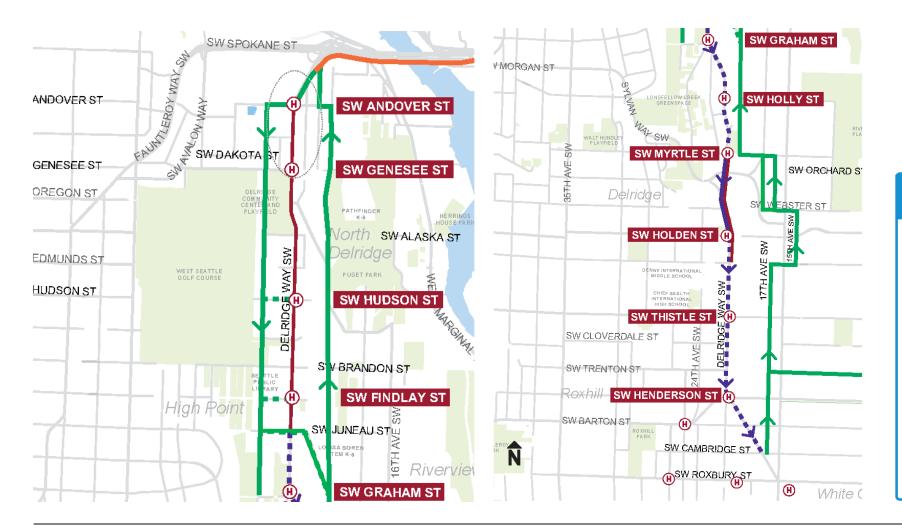






# Delridge Line

# 90% design: Bike facilities













# 90% design: Pedestrian facilities

- At all RapidRide Stations:
  - Curb ramps will be upgraded to Americans with Disabilities Act standards
  - There will be at least one marked crosswalk across Delridge Way SW
  - Crosswalks will have either full signal, walk/bike signal, or rapid flashing beacon
- Sidewalk repair at key locations and trouble spots
- Coordination with Seattle Parks & Recreation to create a trail and wayfinding plan to High Point from SW Findlay St station





# **Funding**



Move Seattle Levy: Transit-plus Multimodal	\$9.5 M
Move Seattle Levy: Paving	\$38.5 M
Local vehicle license fee	\$0.3 M
TIB Complete Streets grant	\$0.5 M
WSDOT Regional Mobility Grant	\$10 M
King County Metro	\$14 M
TOTAL	\$72.8 M





# **Next steps**



Date	Milestone
Q4 2019	90% design
Q1 2020	Final design
Q2/Q3 2020	Construction starts
Q3 2021	RapidRide H Line service starts
Q4 2021	Construction ends







# **Delridge Line**











## **Contact us**

CJ Holt, Project Manager Dan Anderson, Outreach Lead

206-684-8105 DelridgeTransit@Seattle.gov







