

Transportation and Utilities Committee Briefing Elizabeth Sheldon 08/19/2020 Department of Transportation



### Our vision, mission, and core values

**Vision:** Seattle is a thriving equitable community powered by dependable transportation

Mission: to deliver a transportation system that provides safe and affordable access to places and opportunities

#### Committed to 6 core values:

- Equity
- Safety
- Mobility
- Sustainability
- Livability
- Excellence

### Presentation overview

- Street Use fees overview
- Summary of proposed fee changes
- Considerations for proposed fee changes
- Proposed use fee model
- Use fee impacts
- Project example
- Next steps



### Street Use fees overview

# Permit and Renewal Fees

- Issuance, amendment and renewal fees
- Recovery: Administrative, some review time and overhead

### Hourly Service Rates

- Review and inspection rates
- Recovery: Review or inspection time and overhead

# Use and Occupation Fees

- Non-transportation uses of the right-of-way charged by the square footage
- Discretionary: Used to encourage shorter and more efficient use of the public right-of-way

## Summary of proposed fee schedule updates

#### Sidewalk cafes and vending - Now

Establish a new free permit type for temporary sidewalk cafes and vending

#### Eliminate permit fees for sign permits – Nov 7

- Eliminate renewal and occupation fees for sign installations
- In support of the collaboration work with the SBAC

#### Use Fees – Nov 7

- Reduce data entry and permit review time
- Further disincentivize use of sidewalk, bike and transit lanes during construction
- Offset lost revenue from sign fee elimination

### Temporary business recovery permit update



Broadway Ct street closure

As of 8/11, we have received 158 applications



Ballard Ave NE curb space cafe

## Considerations for proposed changes



**Advance Priorities** 

Improved alignment with modal priorities
Increase transparency in the system
Focus fees on areas of greatest impact to the public



Improved User Experience

Align with the new permit system (Accela) implementation
Improve transparency by simplifying calculation of estimates
Increase efficiency that will reduce permit timelines



**Support Mayoral Priorities** 

Support the City's work with SBAC to reduce permit fees for small businesses

Reduce fees for projects outside urban zones

## Proposed use fee model - factor changes

 Increased factors for blocked transit, bike, and pedestrian facilities to deter mobility closures

 Reduced fees for work outside urban zones and on non-arterial streets to support Affordable Housing development

Use Fee Rate Changes Summary  Mobility/Safety Factors				
Transit Blocked	\$0.015	\$0.20	+\$0.185	
Bike Blocked	\$0.015	\$0.20	+\$0.185	
Pedestrian Blocked	\$0.015	\$0.20	+\$0.185	
Pedestrian Impacted	\$0.010	\$0.10	+\$0.090	
Density Factors				
Facility and Use	Current (2019)	Proposed	Delta	
Urban Center	\$1.00	\$1.10*	+\$0.10	
Urban Village	\$0.70	\$0.70	-	
Neither	\$0.40	\$0.20	-\$0.20	

<sup>\*</sup>Factor adjusted to offset sign fee removal

### Proposed use fee model - calculation changes

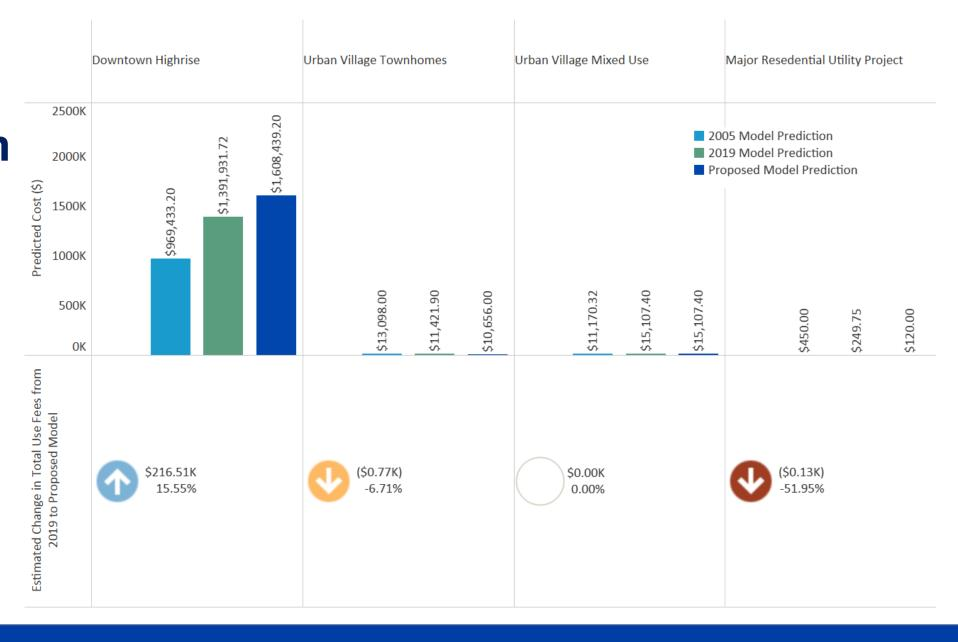
 Revised calculation to capture impacts by frontage instead of for each street section (e.g. parking lane, sidewalk etc.)

Current Use Fee Calculation	Additive per use by frontage: (Base Rate + Mobility/Safety Factors x (s.f. occupied/100) x (Days in the ROW) x (Escalation Rate)
Example	Construction project on 4 <sup>th</sup> Ave S would have a separate use fee line for:  -Sidewalk -Planting strip -Parking lane -Travel lane

 Reduces permit review time by simplifying data entry


	Summation of all uses by frontage: (Sum of all Factors) x (s.f. occupied/100) x (Duration) x (Escalation Rate)
Example	Same construction project on 4 <sup>th</sup> Ave S would have <b>one</b> use fee line

Potential use fee impacts on selected example projects

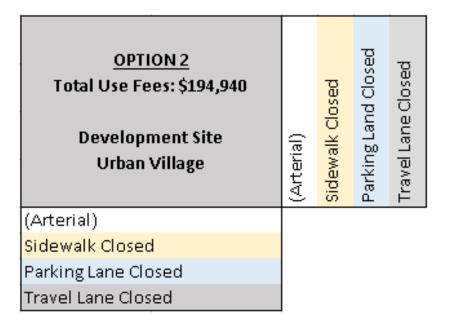




# Project example: how to change mobility closures to not incur increased use fees



Main staging area located on a major arterial that requires a bike and transit lane closure



Moved main staging area to minor arterial and re-strip major arterial to shift the bike lane and transit lane and keep open.

# **Next steps**

Date	Activity/action	
June	Submit legislation / Implement temporary closure permits	
August	Council briefing	
August - November	Accela and use fee update outreach	
August	Council adoption	
October	Accela and use fee update external workshops	
November 7 <sup>th</sup>	Accela update and use fee update effective	

### **Questions?**

Elizabeth.Sheldon@seattle.gov | (206) 684-7945

#### www.seattle.gov/transportation











