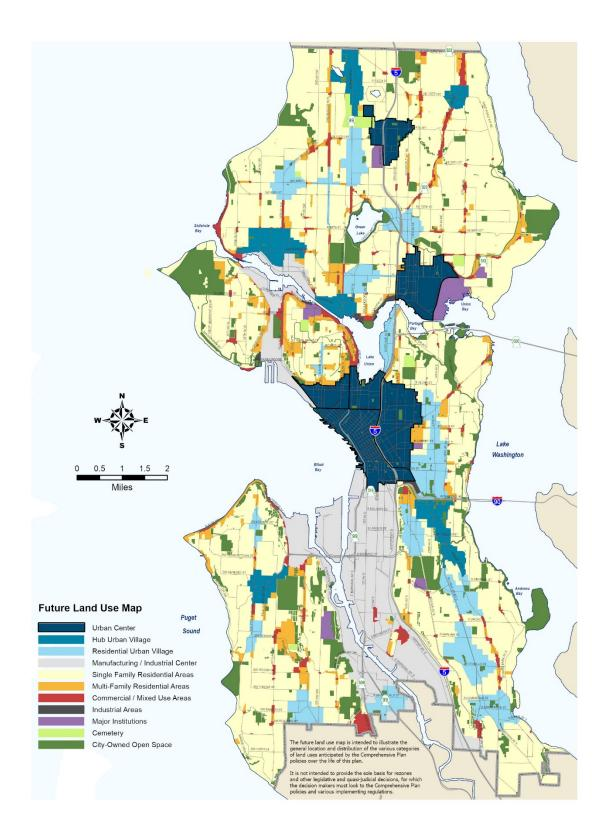


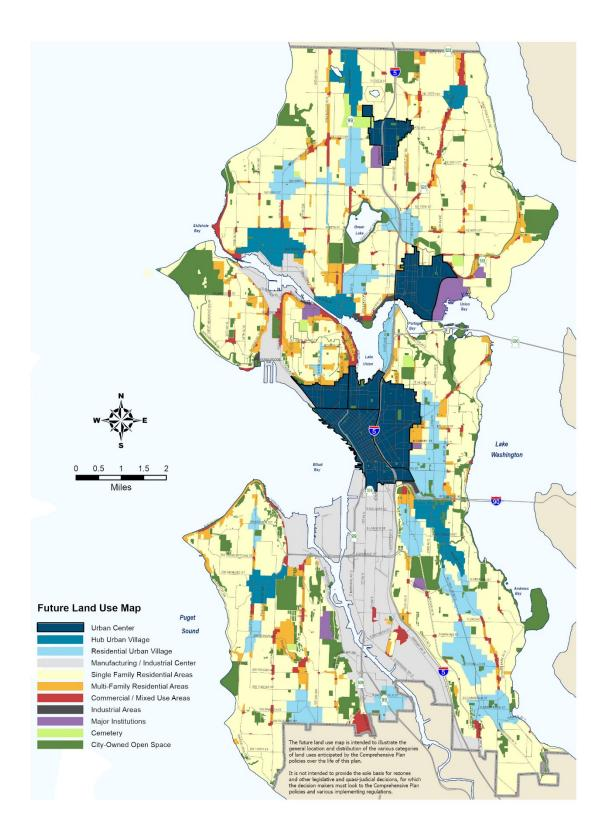
Att. 1 – West Seattle Future Land Use Map Amendment V2 $% \left({{{\rm{V}}_{\rm{F}}}} \right)$

Map A: Future Land Use Map Before Change



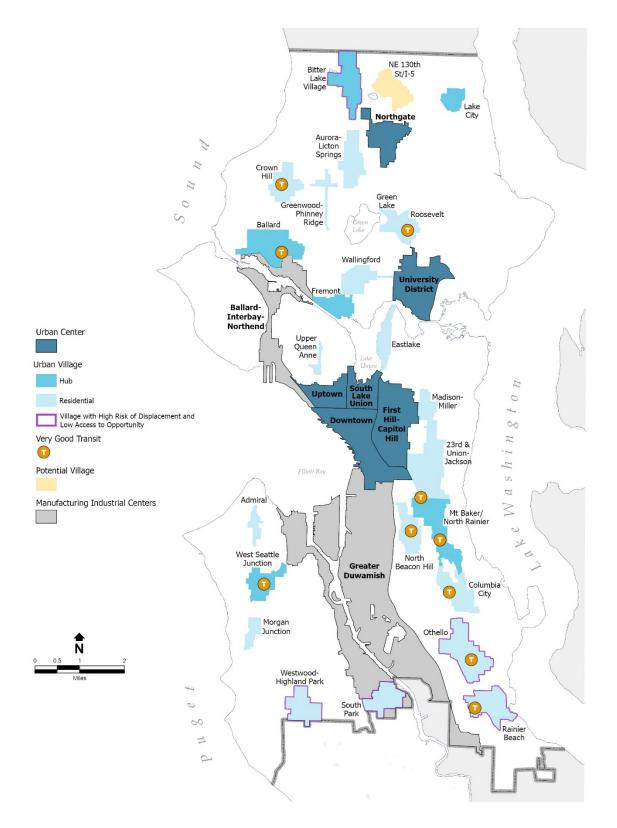
Att. 1 – West Seattle Future Land Use Map Amendment V2 $% \left({{{\rm{V}}_{\rm{F}}}} \right)$

Map B: Future Land Use Map After Change



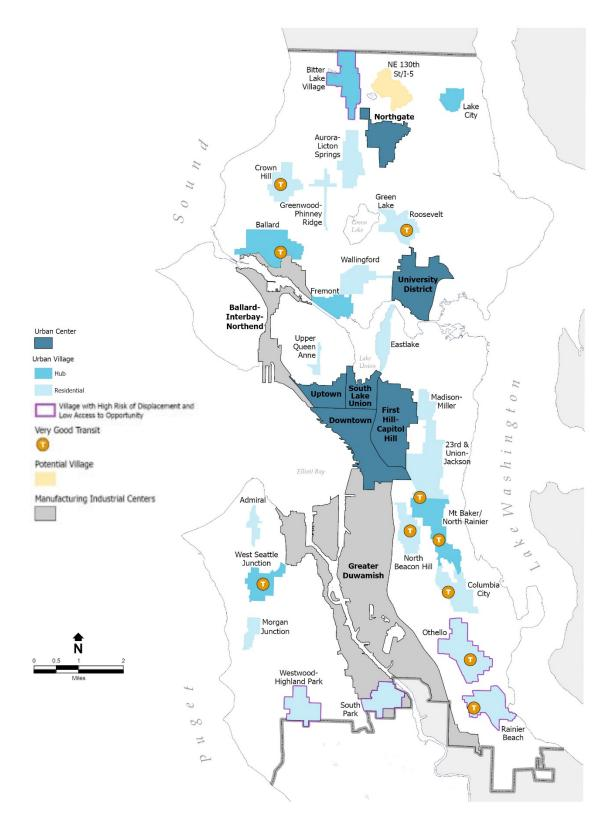
Att. 1 – West Seattle Future Land Use Map Amendment V2 $% \mathcal{O}(\mathcal{O})$

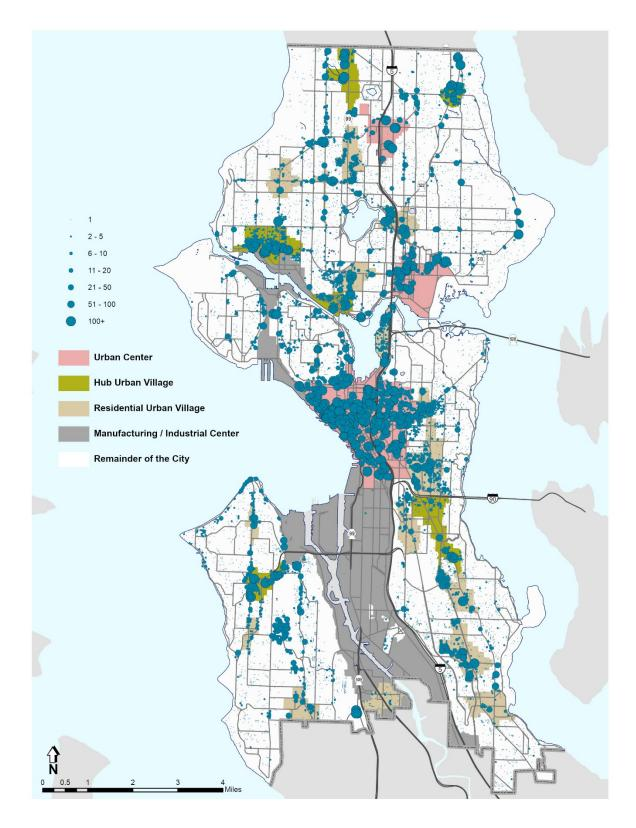
Map C: Growth Strategy Figure 4 Before Change

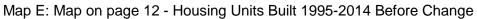


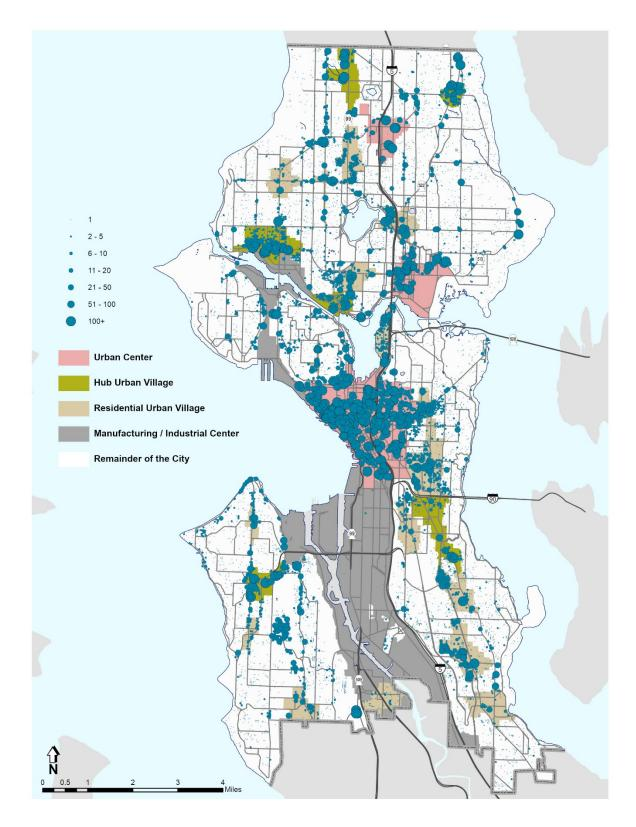
Att. 1 – West Seattle Future Land Use Map Amendment V2

Map D: Growth Strategy Figure 4 After Change



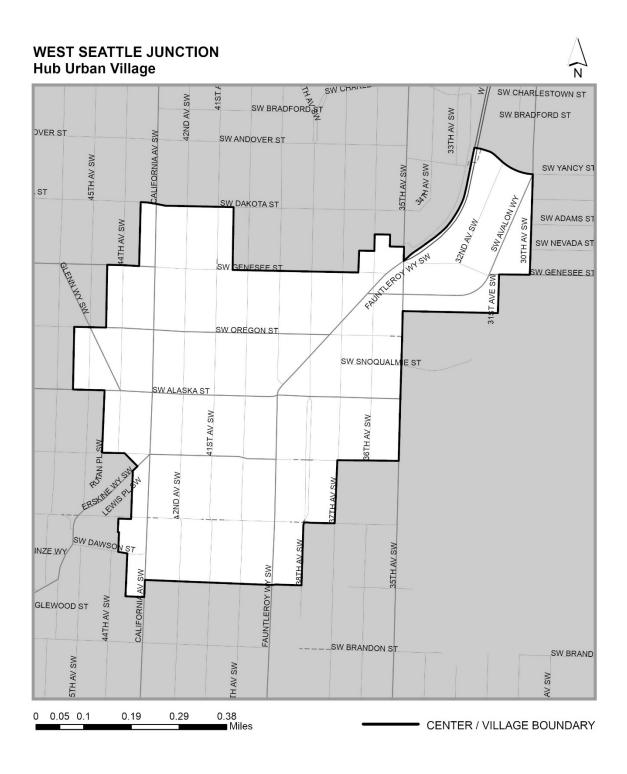






Map F: Map on page 12 - Housing Units Built 1995-2014 After Change

Map G: Map on page 407 - West Seattle Junction Hub Urban Village Before Change



Map H: Map on page 407 - West Seattle Junction Hub Urban Village After Change

