

ALASKAN WAY & ELLIOTT WAY STREET NAMING ORDINANCE AND RESOLUTION FOR HONORARY TRIBAL DESIGNATION

February 7, 2023

TRANSPORTATION & SEATTLE PUBLIC UTILITIES COMMITTEE



TODAY'S AGENDA



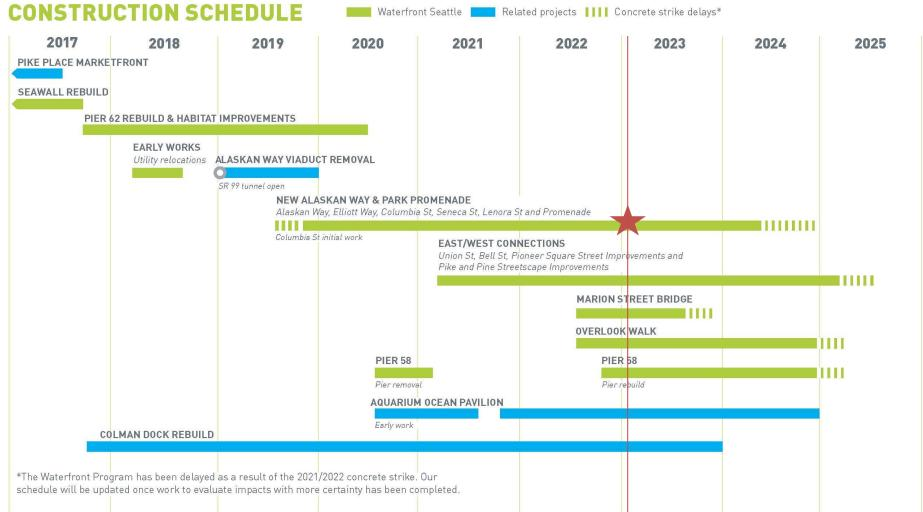
- Waterfront Program Construction Update
- Proposed Ordinance and Resolution
- City/OWCP and Tribes Partnership and Engagement
- Honorary Street Name Designation
- Street Naming Designation

WATERFRONT SEATTLE PROGRAM









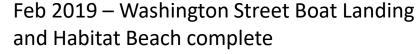








KEY WATERFRONT CONSTRUCTION MILESTONES 2019-2021



Sept 2019 - Alaskan Way/Elliott Way began

Feb 2020 – Columbia St open (2-way transit)

Sept 2020 – Pier 62 open

Sept 2020 - Pier 58 Emergency Demo began

Feb 2021 – Pier 58 Emergency Demo complete

Feb 2021 – Union St Pedestrian Bridge began

July 2021 – Alaskan Way open (King to Columbia)











KEY WATERFRONT CONSTRUCTION MILESTONES 2022

June 2022- Marion St Pedestrian Bridge began

June 2022 – Overlook Walk began

Aug 2022 – Alaskan Way open (King to Union)

+ Promenade starts

Sept 2022 – Pier 58 Replacement and Pier 63 Demo began

Dec 2022 – Union St Pedestrian Bridge open



OVERLOOK WALK, AQUARIUM, ALASKAN WAY INTERFACE 2021/2022









PUBLIC 1
KAPKEL
CENTERL

Promenade and Roadway work, Overlook Walk, Pier 58 work continues throughout 2023

Feb 2023 – Pike & Pine St Improvements begin

Feb 2023 – Kicking off Bell Street Improvements Design

March/April 2023 – Alaskan Way & Elliott Way open (King to Bell);

Summer 2023 – Pioneer Square Improvements begin

Fall 2023 – Marion St Pedestrian Bridge open

Fall 2023 – Advertise Restroom for construction

Early 2024 – Bell St Improvements and Waterfront Restroom begin

PROPOSED ORDINANCE AND RESOLUTION

- Resolution authorizes honorary designation of "Dzidzilalich" (dzee-dzuh-lah-leech)
- Provides an honorary naming designation of Alaskan Way between Dearborn and Pine Streets, and Elliott Way between Pine and Bell Street as "Dzidzilalich"

Alaskan Way

- Ordinance authorizes Alaskan Way and Elliott Way street naming
 - Formally establishes "Elliott Way" as street name of the new roadway section from Pine Street north to Bell Street, "Alaskan Way" for one-block segment north of Aquarium Ocean Pavilion Project. Consistent with Waterfront Seattle Framework and Concept plans published in July 2012 and October 2016 Final Environmental Impact Statement

Dzidzilalich

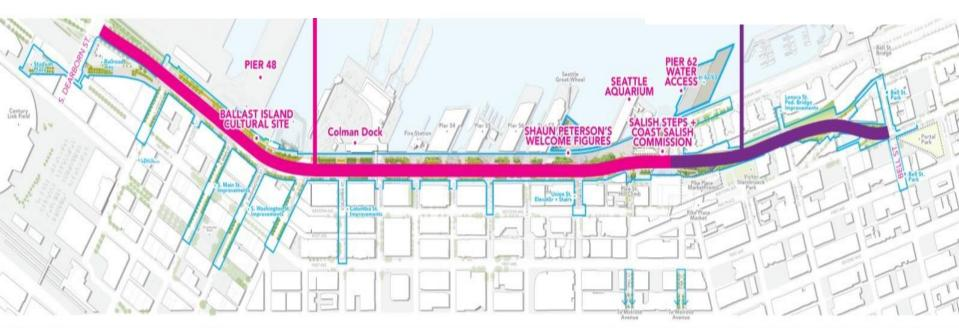
HONORARY NAMING



"DZIDZILALICH" ESTABLISHED AS HONORARY NAME

"ALASKAN WAY" REMAINS OFFICIAL NAME

NEW ROADWAY SECTION: "ELLIOTT WAY" OFFICIAL NAME



TRIBAL ENGAGEMENT ON THE WATERFRONT



2012

2013

Ongoing coordination to fulfill Seawall Section 106 requirements to include interpretation of tribal culture and history

2014

Visits to Suguamish, Muckleshoot, Stillaguamish and Tulalip reservations and Daybreak Star Cultural Center

2015

2016

Selection of Coast Salish artist for tribal art commission

2017

Tribal Roundtables at Office of the Waterfront

2018

2019

2020

2021

2022

2023

2024

Urban Indian Storytelling Event at Chief Seattle Club

Coordination on Pier 62 design and permitting

Pier 62 opening

Muckleshoot on

plant selection


Working with

Selection of Coast Salish artists for Salish Steps by an Indigenous committee

Partnership with tribes on cultural events at Waterfront Park and Pier 62

Surface Street opens to traffic

Promenade, Overlook Walk, Pier 58 open




PRIORITIES FOR THE TRIBES: WHAT WE LEARNED



- Protect salmon habitat and marine environment
- Create design features that **reflect tribal history**, **art and culture** of the waterfront
- Provide **gathering spaces** that can be used for traditional celebrations
- Coordinate on public programming that celebrates tribal history and culture
- Incorporate native plants with native uses

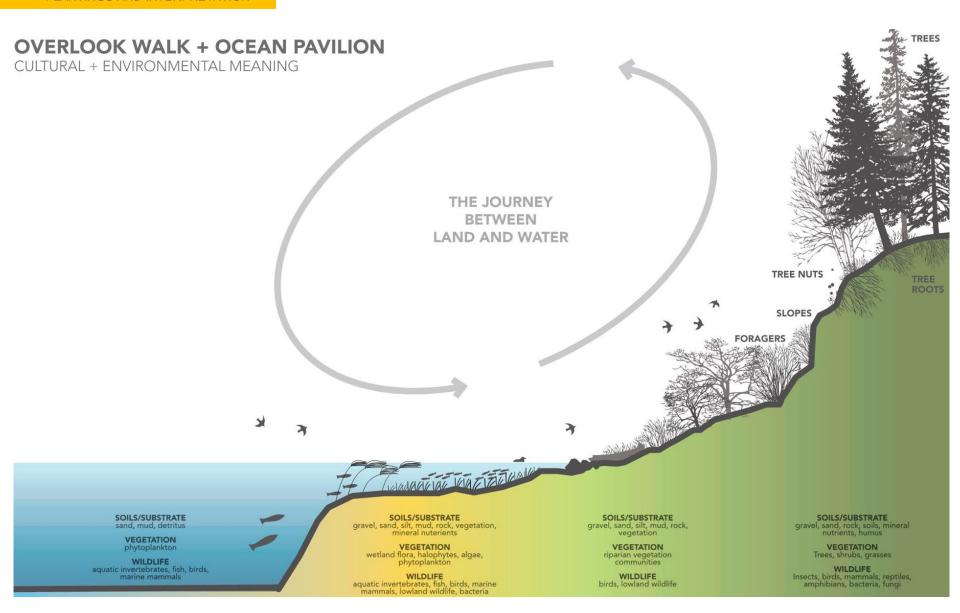






TRIBAL CONSULTATION

PLANTINGS AND INTERPRETATION



ART INSTALLATIONS AND ACTIVATIONS TRIBAL PRESENCE

Family by Shaun Peterson is one of several permanent artworks planned for the waterfront



Oscar Tuazon is collaborating with Randi Purser of the Suquamish Tribe and Keith Stevenson Tyson Simmons of the Muckleshoot Indian Tribe



The MTK Matriarchs – Malynn Foster, Tamela LaClair and Kimberly Deriana – represent both local and Urban Natives and will create a place of cultural learning at the Salish Steps





Muckleshoot Canoe Family performing – public spaces provide opportunities for Indigenous programming



LAND ACKNOWLEDGEMENT



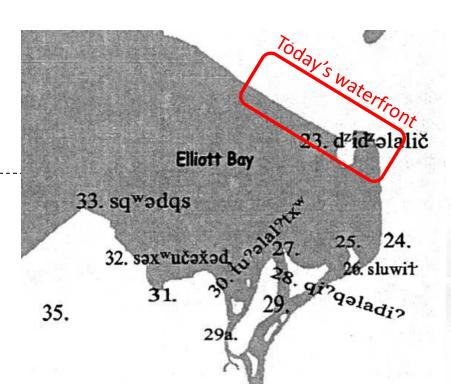
Seattle's Waterfront – Dzidzilalich – stands on the lands and shared waters of the Puget Sound Coast Salish People, whose ancestors resided here since time immemorial. With gratitude, we honor the land, the water and its peoples.





DZIDZILALICH dzee-dzuh-lah-leech "Little crossing over place"





A23 Djidjila'l1tc, a diminutive meaning "a little place where one crosses over." In the vicinity of the present King Street Station in the city of Seattle was formerly a little promontory topped by a few trees with a lagoon behind it. Behind this clump of trees, a trail led from the beach over to the lagoon, which gave rise to the name. There was an Indian village on each side of this promontory. In the lagoon, flounders were plentiful. The native term for crossover is now used by the Indians as the name for the whole city of Seattle. The headman here, during the early days of white occupation, was "Seattle Curly," whose native name was Ts³aqw³a'L. Another prominent person was Old Charley, Tsai'lkut1d.





QUESTIONS?

STREET NAME DESIGNATION ORDINANCE



