SPU Foy Pump Station Property Sale and Temporary Easement Acceptance Ordinance

Seattle City Council

Transportation & Seattle Public Utilities Committee

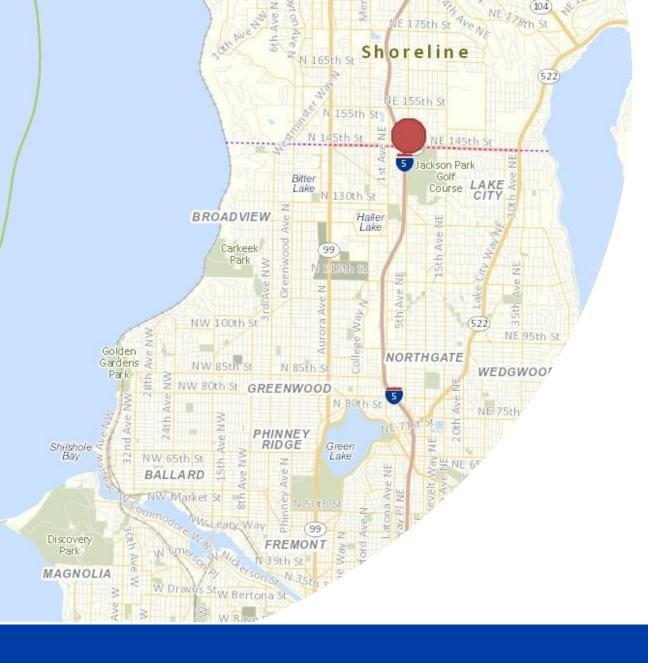
May 16, 2023



Overview

This Legislation Authorizes the City & Seattle Public Utilities to:

- Sell a portion of Foy Pump Station property to City of Shoreline
 - 2 small slivers of land (911 sf) to be dedicated as public street right-of-way
- Grant 2 Temporary Construction Easements to City of Shoreline
 - 3-Year Duration with an option to extend for 1 additional year
- Declare the Parcels to be Surplus to the City



Transaction Location

Foy Pump Station

501 NE 145th St City of Shoreline

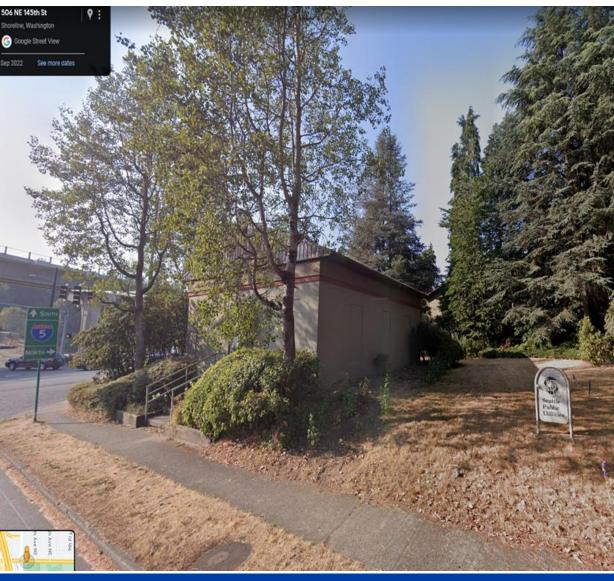
Foy Pump Station - Purpose & Function

- 2 parcels purchased in 1933 for SPU-Water Dept.
- Controls Pressure and Maintains Flow
- Delivers Drinking Water to area residents






Foy Pump Station - Front View



Foy Pump Station -Side View





Major Interagency Regional Transportation Projects

Lynnwood Link Extension Project

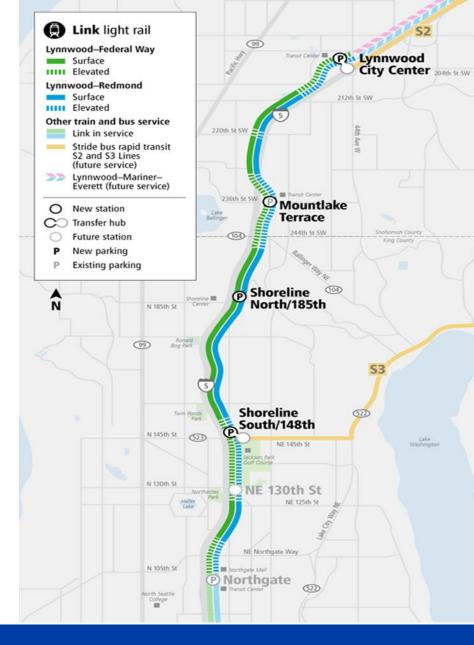
Shoreline South/148th Station

145th St & I-5 Interchange Project

Foy Pump Station Sale

Lead Agencies

- Sound Transit
- WSDOT
- City of Shoreline





Shoreline South/148th Station

- Connects to new Bus Rapid Transit
 Service
- New Parking Garage
- Design Plans Require Improvements to Transportation Corridor to address safety and mobility concerns

145th St & I-5 Interchange Project

- New Roundabout at intersection of NE 145th St & 5th Ave
 - Foy Pump Station Transaction





145th St & I-5 Interchange Improvements Project

- Intersection redesigned for improved safety and multimodal access
- Project needs include acquiring small portion of City property to be dedicated as street ROW to enlarge an intersection and accommodate a new roundabout
- Conveyance of the Foy Parcels are required for Shoreline to receive Federal Grant funds

NE 145th St & I-5 Interchange Improvements Project

Details

 Replaces Signalized Intersection with new Roundabout

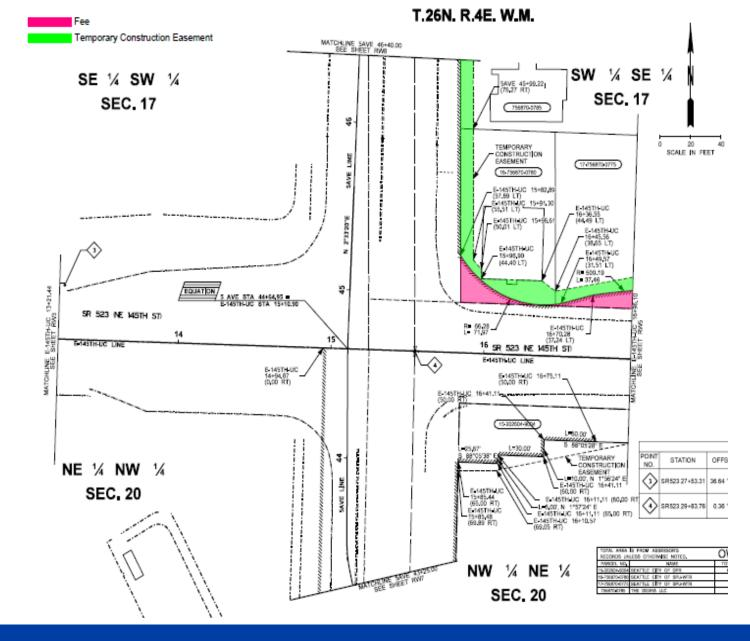
 Requires the Acquisition of portion of Foy Pump Station property

 Construction plans also require two Temporary Construction Easements



Parcels to be Sold in PINK

Temporary Construction Easement Areas in GREEN





Transaction Details

Property Right & Terms		Area	Purchase Price
Quitclaim Deed	Sale of Portion of Parcel 0775	460 sq.ft	\$69,000.00
Quitclaim Deed	Sale of Portion of Parcel 0780	451 sq.ft	\$67,650.00
Temporary Easement	Parcel 0780 (3-Year Duration)	1201 sq.ft	\$54,045.00
Temporary Easement	Parcel 0775 (3-Year Duration with option to extend for 1 yr.)	453 sq. ft	\$20,385.00
TOTAL SALE PROCEEDS (rounded)			\$211,000.00

Seattle & Shoreline agreed on terms and Fair Market Value

Appraisals were completed and reviewed for all property rights

Impacts of Sale

- No Significant Impact to Operations
- No negative impact to current or future operations of the Foy Pump Station

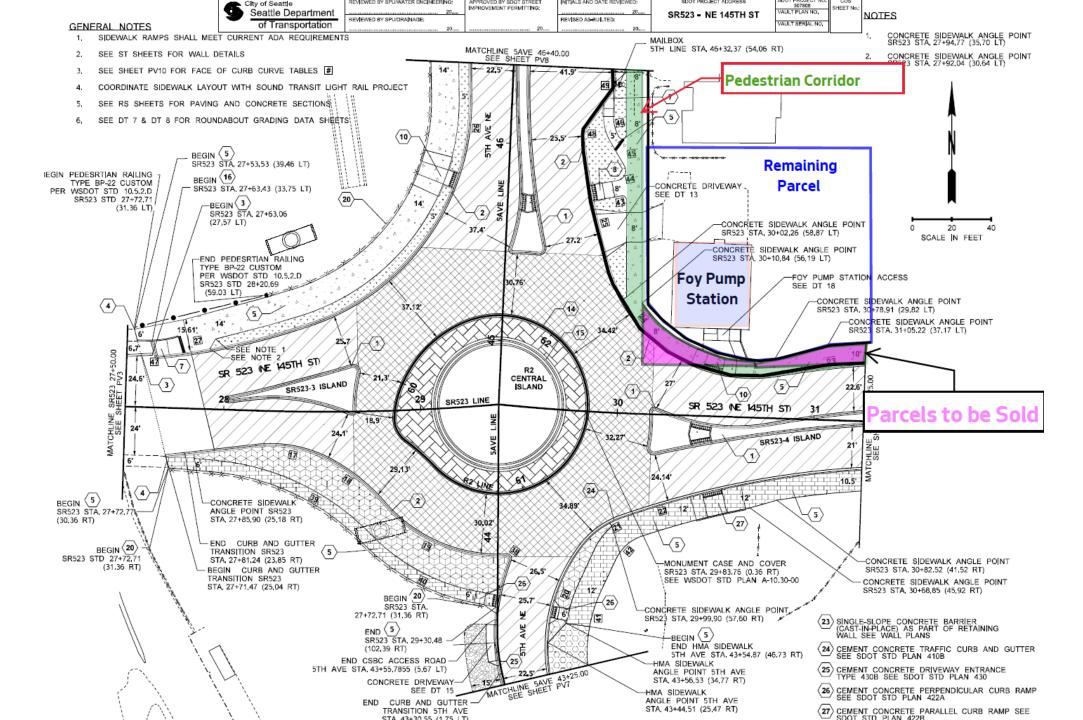
Benefits of Sale

- SPU will receive \$211,100
- Improved Transportation
 Corridor benefits regional intermodal transportation
- City supports of regional mobility with Shoreline and Sound Transit

Questions?

Gerry Caruso, Sr. Real Property Agent Real Property Division Financial & Risk Services Branch Seattle Public Utilities







- Sidewalks
- Rapid-flashing beacons (4)
- Two-way bike lane
- Connection to Jackson Park Trail
- Sound Transit, Shoreline South/ 148th Station roadway improvements
- City of Shoreline, 145th Street Corridor Project
- Sound Transit, Stride Bus Rapid Transit
- Seattle Department of Transportation, future traffic revisions and cycle track

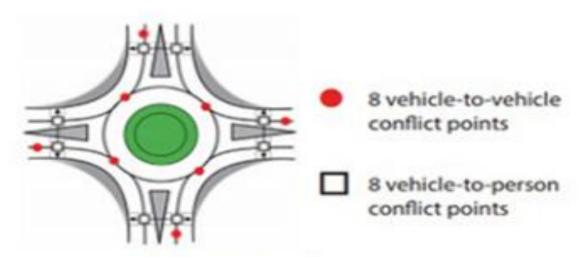


Benefits of Roundabout vs. Signalized Intersection

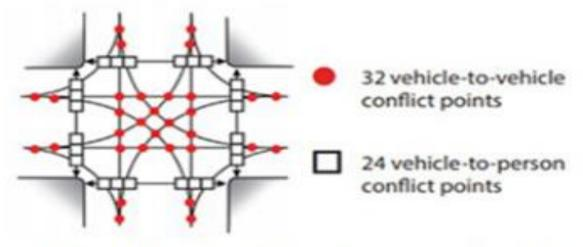
Curved lanes & one-way travel reduce head-on and right angle (T-bone) contact

Roundabouts have lower design speeds (15-20 mph) & collisions tend to be minor.

Potential conflict points are fewer. A single lane roundabout has 8 vehicle and 8 pedestrian conflict points compared to 32 vehicle and 24 pedestrian conflict points at a comparable signalized intersection.



Roundabout vehicle and pedestrian conflict points



Signalized intersection vehicle and pedestrian conflict points