	Dla			
1	CITY OF SEATTLE			
2	<b>ORDINANCE</b> 126832			
3	COUNCIL BILL <u>120557</u>			
4				
5	AN ORDINANCE relating to the Department of Transportation's Hazard Mitigation Program;			
6	authorizing the Director of the Department of Transportation to acquire, accept, and			
7 8	record, on behalf of The City of Seattle, a Catchment Wall Easement from Paul Tan and Ly Ngoc Tan, a married couple, located in a portion of Lot 7, Block 35, Rainier Beach,			
9	and a Catchment Wall Easement from Gracie Lee Young, located in a portion of Lot 8,			
10	Block 35, Rainier Beach; for the purpose of extending the protection of the adjacent			
11	roadway of superficial surface erosion of the adjacent slopes along a portion of Rainier			
12	Avenue South; placing the real property rights under the jurisdiction of the Seattle			
13 14	Department of Transportation; and ratifying and confirming certain prior acts.			
15	WHEREAS, the Landslide Mitigation Project under the Hazard Mitigation Program (the			
16	"Project") provides the Seattle Department of Transportation ("SDOT") with resources to			
17	identify landslide concerns that affect the right-of-way, undertake reconnaissance			
18	engineering and geotechnical studies of the problem areas, and prioritize and make			
19	repairs as necessary to maintain public safety; and			
20	WHEREAS, historically, many landslides have occurred along Rainier Avenue South between			
21	Carver Street and South Norfolk Street ("Impacted Area"); and			
22	WHEREAS, Ordinances 124374 and 126045 were passed in 2013 and 2020, respectively,			
23	accepting several easements to construct and maintain a retaining wall along portions of			
24	the Impacted Area to mitigate potential adverse impacts to Rainier Avenue South and the			
25	surrounding residences in the event of reoccurring landslides in the Impacted Area; and			
26	WHEREAS, another landslide occurred in the Impacted Area due to heavy rainfall in February			
27	2022 that damaged a new portion of the Impacted Area as well as a portion of the			
28	existing retaining wall; and			

Gretchen M. Havdel SDOT Rainier Avenue South Hazard Mitigation Easement Acceptance #3 ORD Dla

WHEREAS, SDOT has repaired the damaged portion of the retaining wall and plans to extend it in the Impacted Area between South Perry Street and South Norfolk Street; and WHEREAS, acceptance of the two new catchment wall easements is necessary and advisable to construct and maintain the retaining wall extension; NOW, THEREFORE,

### **BE IT ORDAINED BY THE CITY OF SEATTLE AS FOLLOWS:**

Section 1. The Catchment Wall Easement dated July 12, 2022, granted by Paul Tan and Ly Ngoc Tan, a married couple, recorded under King County Recording Number 20220728000531 and attached as Attachment 1 to this ordinance, granting to The City of Seattle (the "City") an easement to construct, repair, replace, and maintain a catchment wall and any 10 other modifications associated with the catchment wall as described in the easement over property legally described and depicted in Exhibit A of Attachment 1 to this ordinance is accepted (a portion of Tax Parcel Number 712930-1765).

13 Section 2. The Catchment Wall Easement dated July 12, 2022, granted by Gracie Lee 14 Young, recorded under King County Recording Number 20220728000533 and attached as 15 Attachment 2 to this ordinance, granting to the City an easement to construct, repair, replace, and 16 maintain a catchment wall and any other modifications associated with the catchment wall as 17 described in the easement over property legally described and depicted in Exhibit A of Attachment 2 to this ordinance is accepted (a portion of Tax Parcel Number 712930-1775). 18

19 Section 3. The easements accepted in Sections 1 and 2 of this ordinance are placed under 20 the jurisdiction of the Seattle Department of Transportation.

21 22

1

2

3

4

5

6

7

8

9

11

12

Section 4. Any act consistent with the authority of this ordinance taken prior to its effective date is ratified and confirmed.

Gretchen M. Haydel SDOT Rainier Avenue South Hazard Mitigation Easement Acceptance #3 ORD D1a

1	Section 5. This ordinance shall take effect and be in force 30 days after its approval by		
2	the Mayor, but if not approved and returned by the Mayor within ten days after presentation, it		
3	shall take effect as provided by Seattle Municipal Code Section 1.04.020.		
4	Passed by the City Council the 23rd day of May, 2023,		
5	and signed by me in open session in authentication of its passage this $23rd$ day of May 2023		
6 7 8	, 2023. <i>Ause Charles Market</i> President <u>Pro Tem</u> of the City Council		
9	Approved / $\Box$ returned unsigned / $\Box$ vetoed this <u>lst</u> day of <u>June</u> , 2023.		
10	Bruce Q. Hanel		
11	Bruce A. Harrell, Mayor		
12	Filed by me this 1st day of June , 2023.		
13	Am2		
14	Anne Frantilla, Interim City Clerk		
15	(Seal)		
16 17 18 19 20	Attachments: Attachment 1 - Recorded Catchment Wall Easement granted by Paul Tan and Ly Ngoc Tan Attachment 2 - Recorded Catchment Wall Easement granted by Gracie Lee Young		

### Instrument Number: 20220728000531 Document:EAS Rec: \$208.50 Page-1 of 6 Excise Docs: 3202368 Selling Price: \$0.00 Tax Amount: \$10.00 Record Date:7/28/2022 1:23 P Electronically Recorded King County, WA

After recording return document to:

City of Seattle Department of Transportation 700 5th Avenue – Suite 3800 PO Box 34996 Seattle, WA 98124-4966 Attn: Mary Jung

Document Title: Catchment Wall Easement Reference Number of Related Document: N/A Grantor(s): Paul Tan and Ly Ngoc Tan Grantee: City of Seattle Abbreviated Legal Description: Ptn of Lot 7 of Block 35, Rainier Beach, according to the plat thereof recorded in Volume 8 of Plats, Page 11, records of King County, WA. Additional Legal Description is on Page(s) 5 and 6 of Document. Assessor's Tax Parcel Number(s): 712930-1765

### CATCHMENT WALL EASEMENT

Project: Rainier Avenue South Hazard Mitigation

The Grantors, **PAUL TAN and LY NGOC TAN, a married couple**, for and in consideration of mutual and offsetting benefits, other valuable consideration and the covenants and promises of the City hereinafter set forth, the receipt and sufficiency of which is hereby acknowledged, convey and warrant unto the **CITY OF SEATTLE**, a municipal corporation of the State of Washington, and its assigns, an Easement over, under, across and upon the hereinafter described lands ("the Easement area") for the purposes of constructing, repairing, replacing and maintaining a catchment wall and other modifications associated therewith, to the same extent and purpose as if the rights herein granted had been acquired under Eminent Domain statutes of the State of Washington.

Tax Parcel Number 712930-1765 Project Parcel 1

Page 1 of 6 pages

## Instrument Number: 20220728000531 Document:EAS Rec: \$208.50 Page-2 of 6 Record Date:7/28/2022 1:23 PM King County, WA

#### CATCHMENT WALL EASEMENT

The Grantors reserve the right to use the Easement area for purposes that will not unreasonably interfere with the Grantee's full enjoyment of the rights granted by this Easement. Neither the Grantors nor their successors and assigns may erect or construct any building or structure, or excavate, within the Easement area without the prior written consent of the Seattle Department of Transportation ("SDOT"). Further, planting trees or any other vegetation, except for grass, shall not be allowed within the Easement area. Grantor will submit a proposed work plan to SDOT at least 120 days before any work is commenced in the Easement area. As used in this Easement, "building or structure" means anything constructed or erected on the ground or any improvement built up or composed of parts joined together in some definite manner and affixed to the ground, including fences, walls and signs.

To the extent allowed by law, Grantors, their successors and assigns agree to indemnify Grantee from and against any and all claims, demands, suits, damages, loss or liability of any kind arising out of, or resulting from, erosion and/or landslides. The foregoing indemnity shall run with the land and bind Grantor(s) successors and assigns.

Said lands being situated in King County, State of Washington, and described as follows:

See Exhibit A attached hereto and made a part hereof.

Grantors:

By	Paul Tan
	6

By:	My Jan	
	Ly Ngoc Tan	
Date:	6/29/2022	_, 2022

Tax Parcel Number 712930-1765 Project Parcel 1

Page 2 of 6 pages


## Instrument Number: 20220728000531 Document:EAS Rec: \$208.50 Page-3 of 6 Record Date:7/28/2022 1:23 PM King County, WA

### CATCHMENT WALL EASEMENT

STATE OF WASHINGTON ) : § County of King )

On this  $\cancel{39^{\text{tr}}}$  day of  $\cancel{3000}$ , 2022, before me personally appeared PAUL TAN and LY NGOC TAN, known to be the individuals described in and who executed the foregoing instrument, and acknowledged that they signed the same as their free and voluntary act and deed, for the uses and purposes therein mentioned.

WITNESS MY HAND AND OFFICIAL SEAL hereto affixed the day and year first above written.



Jar H Notary (print hame) MARY (A. Janda

Notary Public in and for the State of Washington, residing at <u>Seartle</u>, WA My Appointment expires <u>March 5, 2024</u>

> Tax Parcel Number 712930-1765 Project Parcel 1

Page 3 of 6 pages

## Instrument Number: 20220728000531 Document:EAS Rec: \$208.50 Page-4 of 6 Record Date:7/28/2022 1:23 PM King County, WA

### CATCHMENT WALL EASEMENT

Approved and Accepted By: CITY OF SEATTLE

By:


Kristen Simpson, Interim Director Seattle Department of Transportation

Date: \_\_\_\_\_\_, 2022

STATE OF WASHINGTON ) : § County of King )

On this <u>A</u> day of <u>2006</u>, 2022, before me personally appeared KRISTEN SIMPSON, to me known to be the Interim Director of the Seattle Department of Transportation of the City of Seattle, a Washington Municipal Corporation, the municipal corporation that executed the within and foregoing instrument, and acknowledged the said instrument to be the free and voluntary act and deed of said municipal corporation for the uses and purposes therein mentioned, and on oath stated that she was authorized to execute said instrument.

WITNESS MY HAND AND OFFICIAL SEAL hereto affixed the day and year first above written.



Notary (print hame) \_\_\_\_\_\_ MARY A. JUNG

Notary Public in and for the State of Washington," residing at <u>Scartle</u>, UM My Appointment expires <u>March 5, 2024</u>

Tax Parcel Number 712930-1765 Project Parcel 1

Page 4 of 6 pages

## Instrument Number: 20220728000531 Document:EAS Rec: \$208.50 Page-5 of 6 Record Date:7/28/2022 1:23 PM King County, WA

#### CATCHMENT WALL EASEMENT

### EXHIBIT A

#### PERMANENT EASEMENT DESCRIPTION

#### FOR LOT 7, BLOCK 35

#### RAINIER BEACH

THAT PORTION OF LOT 7 BLOCK 35, OF RAINIER BEACH, AS RECORDED IN VOLUME 8 OF PLATS, PAGE 11, RECORDS OF KING COUNTY, WASHINGTON, SITUATED IN THE NORTHEAST QUARTER OF THE NORTHEAST QUARTER OF SECTION 2, TOWNSHIP 23 NORTH, RANGE 4 EAST, W.M., DESCRIBED AS FOLLOWS;

COMMENCING AT THE INTERSECTION OF THE SOUTHERLY MARGIN OF RAINIER AVENUE SOUTH AND SOUTHERLY MARGIN OF SOUTH PERRY STREET, ALSO KNOWN AS THE NORTHWESTERLY CORNER OF LOT 1, OF SAID BLOCK 35, TOGETHER WITH THAT PORTION OF SOUTH PERRY STREET AS VACATED BY COUNTY COMMISSION UNDER VOLUME 14-247 AND WHICH ATTACHED BY OPERATION OF LAW; THENCE ALONG SAID MARGIN OF RAINIER AVENUE SOUTH, S 40° 18' 47" E A DISTANCE OF 337.40 FEET TO THE POINT OF BEGINNING;

THENCE CONTINUING ALONG SAID RIGHT OF WAY MARGIN S 40° 18' 47" E A DISTANCE OF 20.60 FEET TO THE SOUTHEASTERLY PROPERTY LINE OF LOT 7; THENCE ALONG SAID PROPERTY LINE S 49° 42' 00" W 5.00 FEET; THENCE LEAVING SAID PROPERTY LINE N 40° 18' 47" W 20.60 FEET; N 49° 42' 00" E A DISTANCE OF 5.00 FEET TO THE POINT OF BEGINNING.

SITUATED IN THE CITY OF SEATTLE, COUNTY OF KING, STATE OF WASHINGTON.

CONTAINING 103 SQ. FT., MORE OR LESS

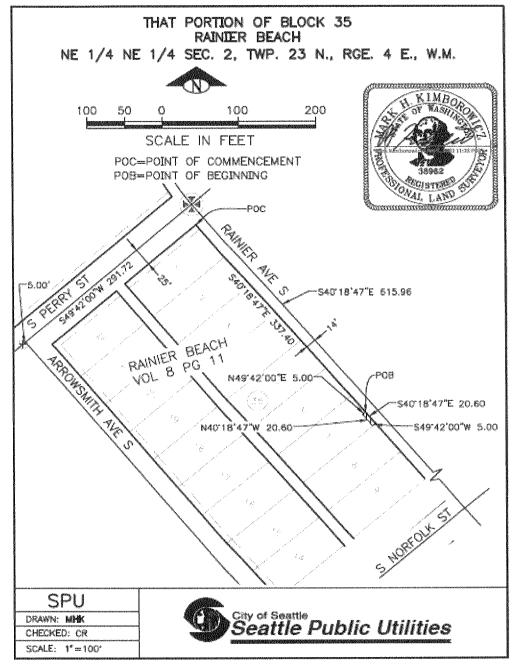


Tax Parcel Number 712930-1765 Project Parcel 1

Page 5 of 6 pages

# Instrument Number: 20220728000531 Document:EAS Rec: \$208.50 Page-6 of 6 Record Date:7/28/2022 1:23 PM King County, WA





Tax Parcel Number 712930-1765 Project Parcel 1

Page 6 of 6 pages

## Instrument Number: 20220728000533 Document:EAS Rec: \$208.50 Page-1 of 6 Excise Docs: 3202370 Selling Price: \$0.00 Tax Amount: \$10.00 Record Date:7/28/2022 1:25 I Electronically Recorded King County, WA

After recording return document to:

City of Seattle Department of Transportation 700 5th Avenue – Suite 3800 PO Box 34996 Seattle, WA 98124-4966 Attn: Mary Jung

Document Title: Catchment Wall Easement Reference Number of Related Document: N/A Grantor(s): Gracie Lee Young Grantee: City of Seattle Abbreviated Legal Description: Ptn of Lot 8 of Block 35, Rainier Beach, according to the plat thereof recorded in Volume 8 of Plats, Page 11, records of King County, WA. Additional Legal Description is on Page(s) 5 and 6 of Document. Assessor's Tax Parcel Number(s): 712930-1775

### CATCHMENT WALL EASEMENT

Project: Rainier Avenue South Hazard Mitigation

The Grantor, **GRACIE LEE YOUNG**, for and in consideration of mutual and offsetting benefits, other valuable consideration and the covenants and promises of the City hereinafter set forth, the receipt and sufficiency of which is hereby acknowledged, conveys and warrants unto the **CITY OF SEATTLE**, a municipal corporation of the State of Washington, and its assigns, an Easement over, under, across and upon the hereinafter described lands ("the Easement area") for the purposes of constructing, repairing, replacing and maintaining a catchment wall and other modifications associated therewith, to the same extent and purpose as if the rights herein granted had been acquired under Eminent Domain statutes of the State of Washington.

Tax Parcel Number 712930-1775 Project Parcel 2

Page 1 of 6 pages

### Instrument Number: 20220728000533 Document:EAS Rec: \$208.50 Page-2 of 6 Record Date:7/28/2022 1:25 PM King County, WA

#### CATCHMENT WALL EASEMENT

The Grantor reserves the right to use the Easement area for purposes that will not unreasonably interfere with the Grantee's full enjoyment of the rights granted by this Easement. Neither the Grantor nor her successors and assigns may erect or construct any building or structure, or excavate, within the Easement area without the prior written consent of the Seattle Department of Transportation ("SDOT"). Further, planting trees or any other vegetation, except for grass, shall not be allowed within the Easement area. Grantor will submit a proposed work plan to SDOT at least 120 days before any work is commenced in the Easement area. As used in this Easement, "building or structure" means anything constructed or erected on the ground or any improvement built up or composed of parts joined together in some definite manner and affixed to the ground, including fences, walls and signs.

To the extent allowed by law, Grantor, her successors and assigns agree to indemnify Grantee from and against any and all claims, demands, suits, damages, loss or liability of any kind arising out of, or resulting from, erosion and/or landslides. The foregoing indemnity shall run with the land and bind Grantors successors and assigns.

Said lands being situated in King County, State of Washington, and described as follows:

See Exhibit A attached hereto and made a part hereof.

Grantor:

By: <u>Aracie Tee Jourg</u> Gracie Lee Young

Date: 6 - 2-2, 2022

Tax Parcel Number 712930-1775 Project Parcel 2

Page 2 of 6 pages

## Instrument Number: 20220728000533 Document:EAS Rec: \$208.50 Page-3 of 6 Record Date:7/28/2022 1:25 PM King County, WA

### CATCHMENT WALL EASEMENT

STATE OF WASHINGTON ) : § County of King )

On this 23<sup>M</sup> day of <u>JUM</u>, 2022, before me personally appeared GRACIE LEE YOUNG, known to be the individual described in and who executed the foregoing instrument, and acknowledged that she signed the same as her free and voluntary act and deed, for the uses and purposes therein mentioned.

WITNESS MY HAND AND OFFICIAL SEAL hereto affixed the day and year first above written.

WASH Please stay mithin block.

Notary (print name) Lorette A. Gilban

> Tax Parcel Number 712930-1775 Project Parcel 2

Page 3 of 6 pages

## Instrument Number: 20220728000533 Document:EAS Rec: \$208.50 Page-4 of 6 Record Date:7/28/2022 1:25 PM King County, WA

### CATCHMENT WALL EASEMENT

Approved and Accepted By: CITY OF SEATTLE

By:


Kristen Simpson, Interim Director Seattle Department of Transportation

, 2022 Date:

STATE OF WASHINGTON ) : § County of King )

On this <u>12</u> day of \_\_\_\_\_\_, 2022, before me personally appeared KRISTEN SIMPSON, to me known to be the Interim Director of the Seattle Department of Transportation of the City of Seattle, a Washington Municipal Corporation, the municipal corporation that executed the within and foregoing instrument, and acknowledged the said instrument to be the free and voluntary act and deed of said municipal corporation for the uses and purposes therein mentioned, and on oath stated that she was authorized to execute said instrument.

WITNESS MY HAND AND OFFICIAL SEAL hereto affixed the day and year first above written.



Notary (print name) OMARY A. JUNI

Notary Public in and for the State of Washington, residing at <u>Seattle</u>, WA My Appointment expires <u>March 5, 2024</u>

> Tax Parcel Number 712930-1775 Project Parcel 2

Page 4 of 6 pages

## Instrument Number: 20220728000533 Document:EAS Rec: \$208.50 Page-5 of 6 Record Date:7/28/2022 1:25 PM King County, WA

### CATCHMENT WALL EASEMENT

### EXHIBIT A

#### PERMANENT EASEMENT DESCRIPTION

#### FOR LOT 8, BLOCK 35

#### RAINIER BEACH

THAT PORTION OF LOT & BLOCK 35, OF RAINIER BEACH, AS RECORDED IN VOLUME & OF PLATS, PAGE 11, RECORDS OF KING COUNTY, WASHINGTON, SITUATED IN THE NORTHEAST QUARTER OF THE NORTHEAST QUARTER OF SECTION 2, TOWNSHIP 23 NORTH, RANGE 4 EAST, W.M., DESCRIBED AS FOLLOWS;

COMMENCING AT THE INTERSECTION OF THE SOUTHERLY MARGIN OF RAINIER AVENUE SOUTH AND SOUTHERLY MARGIN OF SOUTH PERRY STREET, ALSO KNOWN AS THE NORTHWESTERLY CORNER OF LOT 1, OF SAID BLOCK 35, TOGETHER WITH THAT PORTION OF SOUTH PERRY STREET AS VACATED BY COUNTY COMMISSION UNDER VOLUME 14-247 AND WHICH ATTACHED BY OPERATION OF LAW; THENCE ALONG SAID MARGIN OF RAINIER AVENUE SOUTH, S 40° 18' 47" E A DISTANCE OF 358.00 FEET TO THE NORTHWESTERLY PROPERTY LINE OF LOT 8 AND THE POINT OF BEGINNING;

THENCE CONTINUING ALONG SAID RIGHT OF WAY MARGIN S 40° 18' 47" E A DISTANCE OF 39.90 FEET; THENCE LEAVING SAID RIGHT OF WAY MARGIN S 49° 42' 00" W 5.00 FEET; THENCE N 40° 18' 47" W A DISTANCE OF 39.90 FEET TO THE NORTHWESTERLY PROPERTY LINE OF SAID LOT 8; THENCE ALONG SAID PROPERTY LINE N 49° 42' 00" E 5.00 FEET TO THE POINT OF BEGINNING.

SITUATED IN THE CITY OF SEATTLE, COUNTY OF KING, STATE OF WASHINGTON.

CONTAINING 200 SQ. FT., MORE OR LESS

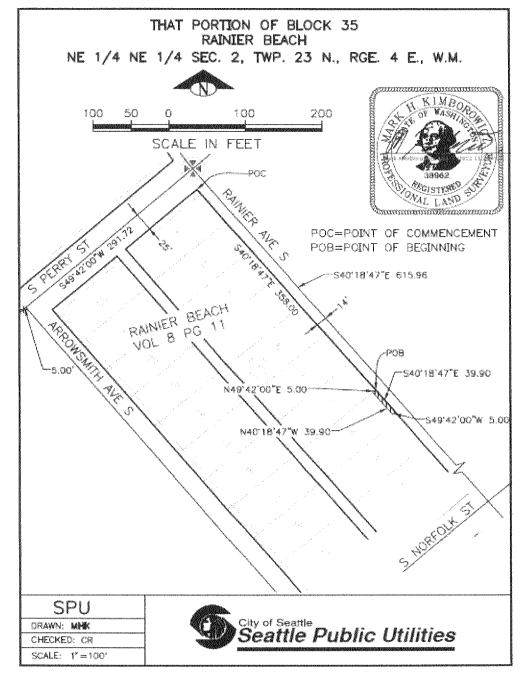


Tax Parcel Number 712930-1775 Project Parcel 2

Page 5 of 6 pages

# Instrument Number: 20220728000533 Document:EAS Rec: \$208.50 Page-6 of 6 Record Date:7/28/2022 1:25 PM King County, WA





Tax Parcel Number 712930-1775 Project Parcel 2

Page 6 of 6 pages