

#### WATERFRONT PROGRAM UPDATE

May 19, 2017

PARKS, SEATTLE CENTER, LIBRARIES, AND WATERFRONT COMMITTEE

### **TODAY'S AGENDA**



#### WATERFRONT PROGRAM UPDATE


- Review of 2017 completed and upcoming milestones
- Preview anticipated legislation and briefings to Council this year

## INTRODUCTION OF ORDINANCE TO RATIFY ALLIANCE FOR PIONEER SQUARE AGREEMENT

- Review agreement terms
- Q&A and discussion

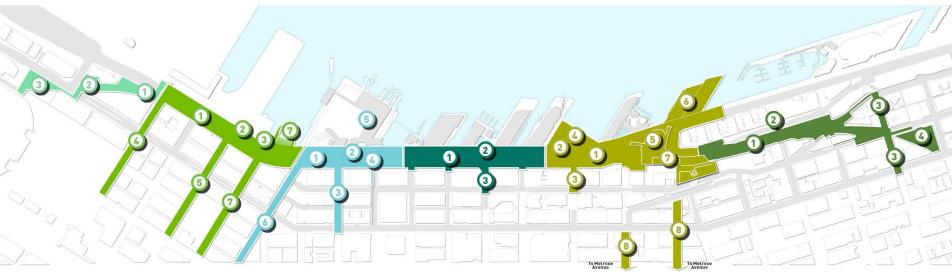
## **BREAKTHROUGH!**





## WATERFRONT SEATTLE PROGRAM

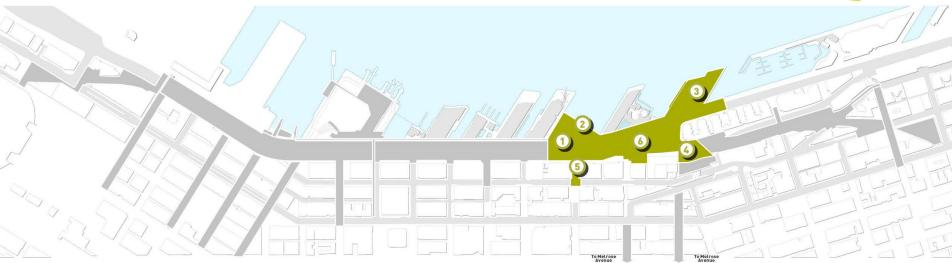




RAILROAD WAY	PIONEER SQUARE	TRANSIT HUB	HISTORIC PIERS	CENTRAL PUBLIC SPACE	BELLTOWN
1 WATERFRONT	1 ALASKAN WAY	1 ALASKAN WAY	1 ALASKAN WAY	1 ELLIOTT WAY	1 ELLIOTT WAY
2 PIONEER SQUARE	2 WATERFRONT PROMENADE	2 WATERFRONT PROMENADE	2 WATERFRONT PROMENADE	2 WATERFRONT PROMENADE	2 LENORA ST. PED BRIDGE RETROFIT
3 STADIUMS	WASHINGTON ST. BOAT LANDING	3 COLUMBIA ST.	3 SENECAST.	3 UNION ST.  WATERFRONT PARK REBUILD	3 BELL ST. 4 PORTAL PARK
	S. KING ST.	MARION ST. PEDESTRIAN BRIDGE		WATERFRONT PARK REBUILD  S OCEAN PAVILION	FORIAL FARM
	5 S. MAIN ST.	5 COLMAN DOCK		6 PIERS 62/63 PHASE 1 REBUILD	
	6 S. WASHINGTON ST.	TERMINAL REPLACEMENT		OVERLOOK WALK	
	1 HABITAT INTERTIDAL ZONE	YESLER WAY		8 PIKE/PINE STS.	<b>◯</b> 500 ft.

### **CENTRAL PUBLIC SPACES**






#### CENTRAL PUBLIC SPACE

- 1) WATERFRONT PROMENADE
- 2 WATERFRONT PARK REBUILD
- PIER 62/63 PHASE 1 REBUILD
- OVERLOOK WALK
- 5 UNION STREET
- 6 ELLIOTT WAY



## **MARKETFRONT OPENS JUNE 29**





## PIER 62 REBUILD





## WASHINGTON STREET BOAT LANDING PERGOLA





## WASHINGTON STREET BOAT LANDING PERGOLA





## **COUNCIL LOOK AHEAD**



SPRING	Alliance for Pioneer Square agreement
SUMMER	<ul> <li>Waterfront construction funding agreement</li> <li>Waterfront construction sequencing plan</li> <li>Waterfront governance, operations and maintenance approach</li> </ul>
FALL	<ul> <li>Update Waterfront Program budget reflecting funding agreements</li> </ul>

# ALLIANCE FOR PIONEER SQUARE (APS) SETTLEMENT



	Commitment	Timeline/Deadlines	
	Allow public access to Habitat Bench (immediately north of Washington Street Boat Landing pergola)	Accessible to public by end of 2022	
Construction	Increase LID funding for east/west connections in Pioneer Square from \$12M to \$20M (subject to future Council budget approval)		
Mitigation Period	Provide \$75,000/year (pro-rated as appropriate) to APS for construction coordination and communication	Begin 6 months prior to constructionend of construction	
	Extend existing low-rate parking agreements with off- street parking operators at First and Columba Garages		
	KC Metro will not operate more than 650 buses/day on Alaskan Way	Until ST Light Rail operating to West Seattle Alaska Junction Station	
	Reduce bus volumes to not more than 30% of current	Once ST Light Rail operating to West Seattle Alaska Junction Station	
Final Conditions	Narrow Alaskan Way from 7/8 lanes to 5/6 lanes by removing the dedicated transit lanes (subject to WSDOT approval and future Council budget approval)	Within 15 months of opening Alaskan Junction Light Rail Station	
	Allow general purpose traffic movement on Columbia St in both directions	Once Alaskan way narrowing is completed	

