CITY OF SEATTLE 1 ORDINANCE _____ 2 3 COUNCIL BILL 4 ..title 5 AN ORDINANCE relating to land use and zoning; amending the Official Land Use Map (Chapter 23.32) to rezone certain land in the Chinatown/International District; amending 6 7 Sections 23.49.007, 23.49.008, 23.49.011, 23.49.013, 23.49.014, 23.49.023, 23.49.156, 8 23.49.158, 23.49.164, 23.49.208, 23.49.212, 23.49.242, 23.58B.040, 23.58B.050, 9 23.58C.035, 23.58C.040, and 23.58C.050 to implement Mandatory Housing Affordability requirements in the Chinatown/International District; and amending Map A 10 11 for Section 23.41.006, Design Review Board Districts, Map 1B, Map 1C, Map 1F, Map 12 1G and Map 1H for Section 23.49, Downtown Overlay Maps, Map A for Section 13 23.66.302, International Special Review District and Map B for Section 23.66.326, 14 International District. 15 ..body WHEREAS, in May 2013, the City Council adopted Resolution 31444, which established a work 16 program for reviewing and potentially modifying the City's affordable housing incentive 17 18 programs; and 19 WHEREAS, according to Resolution 31444, the City Council commissioned reports examining 20 national best practices for increasing the availability of affordable housing to identify 21 new strategies for Seattle; and 22 WHEREAS, in September 2014, the City Council adopted Resolution 31546, in which the 23 Council and Mayor proposed that a Seattle Housing Affordability and Livability Agenda 24 (HALA) Advisory Committee be jointly convened by the Council and the Mayor to 25 evaluate potential housing strategies; and 26 WHEREAS, the HALA Advisory Committee provided final recommendations to the Mayor and 27 City Council on July 13, 2015; and 28 WHEREAS, the HALA Advisory Committee recommended extensive citywide upzoning of 29 residential and commercial zones and, in connection with such upzones, implementation

1 WHEREAS, according to the Affordable Housing Incentives Program Act, jurisdictions may 2 establish a minimum amount of affordable housing that must be provided by all 3 residential developments in areas where increased residential development capacity has 4 been provided; and 5 WHEREAS, the July 13, 2015, Statement of Intent for Basic Framework for Mandatory 6 Inclusionary Housing and Commercial Linkage Fee (commonly referred to as the "Grand 7 Bargain") states that the mandatory housing affordability requirements for residential and 8 commercial development should achieve a projected production level over ten years of no 9 less than 6,000 units of housing affordable to households with incomes no greater than 60 10 percent of median income, and that, if the projected production level falls below the 11 target, all parties agree to develop and consider options to achieve the agreed-upon 12 production target; and 13 WHEREAS, in November 2015, the City Council adopted Ordinance 124895, which established 14 the framework for an Affordable Housing Impact Mitigation Program for commercial 15 development; and 16 WHEREAS, in August 2016, the City Council adopted Ordinance 125108, which established the 17 framework for mandatory housing affordability for residential development; and 18 WHEREAS, this ordinance was informed by public feedback gathered at an Open House 19 conducted on February 24, 2016 and presentations and conversations with the Building 20 Owners and Managers Association (BOMA), Chinatown-International District Business 21 Improvement Association, Downtown Residents Alliance, Downtown Resident's 22 Council, Downtown Seattle Association, InterIM, International District Special Review 23 Board, NAIOP, Seattle Chinatown-International District Preservation and Development

2

3

4

6

7

8

9

10

11

12

13

14

15

16

17

18

19

20

21

22

23

All PSM zones; and

PMM-85.

Section 5Section 4. Section 23.49.008 of the Seattle Municipal Code, last amended by

5 Ordinance 125291, is amended as follows:

23.49.008 Structure height

The following provisions regulating structure height apply to all property in Downtown zones except the DH1 zone. Structure height for PSM, IDM, and IDR zones is regulated by this Section 23.49.008, and by Sections 23.49.178, 23.49.208, and 23.49.236.

A. Base and maximum height limits

- 1. Except as otherwise provided in this Section 23.49.008, maximum structure heights for Downtown zones are as designated on the Official Land Use Map. In certain zones, as specified in this Section 23.49.008, the maximum structure height may be allowed only for particular uses or only on specified conditions, or both. If height limits are specified for portions of a structure that contain specified types of uses, the applicable height limit for the structure is the highest applicable height limit for the types of uses in the structure, unless otherwise specified.
- 2. Except in the PMM zone, the base height limit for a structure is the lowest of the maximum structure height or the lowest other height limit, if any, that applies pursuant to this Title 23 based upon the uses in the structure, before giving effect to any bonus for which the structure qualifies under this Chapter 23.49 and to any special exceptions or departures authorized under this Chapter 23.49. In the PMM zone the base height limit is the maximum height permitted pursuant to urban renewal covenants.

3. In zones listed below in this subsection 23.49.008.A.3, the applicable height limit for portions of a structure that contain non-residential and live-work uses is shown as the first figure after the zone designation (except that there is no such limit in DOC1), and the base height limit for portions of a structure in residential use is shown as the first figure following the "/". The third figure shown is the maximum residential height limit. Except as stated in subsection 23.49.008.D, the base residential height limit is the applicable height limit for portions of a structure in residential use if the structure does not use the bonus available under Section 23.49.015, and the maximum residential height limit is the height limit for portions of a structure in residential use if the structure uses the bonus available under Section 23.49.015:

DOC1 Unlimited/450-unlimited

DOC2 500/300-550

DMC 340/290-440

DMC 240/290-440.

- 4. A structure in a DMC 340/290-440 zone on a lot comprising a full block that abuts a DOC1 zone along at least one street frontage may gain additional structure height of 30 percent above the maximum residential height limit if the structure uses the bonus available under Section 23.49.015, or 35 percent above 340 feet if that bonus is not used, in either case under the following conditions:
 - a. Only one tower is permitted on the lot;
- b. Any additional floor area above the maximum height limit for non-residential or live-work use, as increased under this subsection 23.49.008.A.4, is occupied by residential use;

3 not exceed the limits prescribed in subsection 23.49.058.C.1;

4 5

6

8

7

9

10

11

12

13

14 15

16

17 18

19

20

21

22

23

area of any story in the portion of the tower permitted above the base residential height limit do

d. Any residential floor area allowed above the base residential height

limit under this provision is gained through voluntary agreements to provide low-income or

moderate-income housing according to Section 23.49.015;

e. At least 35 percent of the lot area, or a minimum of 25,000 square feet, whichever is greater, is in open space use substantially at street level meeting the following standards, and subject to the following allowances for coverage:

c. The average residential gross floor area and maximum residential floor

1) The location and configuration of the space shall enhance solar exposure, allow easy access to entrances to the tower serving all tenants and occupants from streets abutting the open space, and allow convenient pedestrian circulation through all portions of the open space. The open space shall be entirely contiguous and physically accessible. To offset the impact of the taller structure allowed, the open space shall have frontage at grade abutting sidewalks, and be visible from sidewalks, on at least two streets. The elevation of the space may vary, especially on sloping lots where terracing the space facilitates connections to abutting streets, provided that grade changes are gradual and do not significantly disrupt the continuity of the space, and no part of the open space is significantly above the grade of the nearest abutting street. The Director may allow greater grade changes, as necessary, to facilitate access to transit tunnel stations.

2) Up to 20 percent of the area used to satisfy the open space condition to allowing additional height may be covered by the following features: permanent, freestanding structures, such as retail kiosks, pavilions, or pedestrian shelters; structural

2) At least 25 percent of the gross floor area of all structures on a

lot is in residential use; or

3) A minimum of 1.5 FAR of eating and drinking establishments, retail sales, and service or entertainment uses, or any combination thereof, is provided on the lot.

b. For residential floor area created by infill of a light well on a Landmark structure, the base height limit is the lesser of 170 feet or the highest level at which the light well is enclosed by the full length of walls of the structure on at least three sides. For the purpose of this subsection 23.49.008.A.5.b, a light well is defined as an inward modulation on a non-street-facing facade that is enclosed on at least three sides by walls of the same structure, and infill is defined as an addition to that structure within the light well.

6. Restrictions on demolition and alteration of existing structures

a. Any structure in a DRC zone that would exceed the 85-foot base height limit shall incorporate the existing exterior street-front facade(s) of each of the structures listed below, if any, located on the lot of that project. The City Council finds that these structures are significant to the architecture, history, and character of downtown. The Director may permit changes to the exterior facade(s) to the extent that significant features are preserved and the visual integrity of the design is maintained. The degree of exterior preservation required will vary, depending upon the nature of the project and the characteristics of the affected structure(s).

b. The Director shall evaluate whether the manner in which the facade is proposed to be preserved meets the intent to preserve the architecture, character, and history of the Retail Core. If a structure on the lot is a Landmark structure, approval by the Landmarks Preservation Board for any proposed modifications to controlled features is required prior to a decision by the Director to allow or condition additional height for the project. The Landmarks

Former Woolworth's Building

- 1 Preservation Board's decision shall be incorporated into the Director's decision. Inclusion of a 2 structure on the list below is solely for the purpose of conditioning additional height under this 3 subsection 23.49.008.A.6.b, and shall not be interpreted in any way to prejudge the structure's 4 merit as a Landmark: Sixth and Pine Building 523 Pine Street Decatur 1513 6th Avenue Coliseum Theater 5th and Pike Seaboard Building 1506 Westlake Avenue
 - Fourth and Pike Building 1424 4th Avenue Pacific First Federal Savings 1400 4th Avenue Joshua Green Building 1425 4th Avenue **Equitable Building** 1415 4th Avenue Mann Building 1411 3rd Avenue Olympic Savings Tower 217 Pine Street Fischer Studio Building 1519 3rd Avenue 3rd and Pine Bon Marche (Macy's) Melbourne House 1511 3rd Avenue

c. The restrictions in this subsection 23.49.008.A.6 are in addition to, and not in substitution for, the requirements of the Landmarks Ordinance, Chapter 25.12.

1512 3rd Avenue

- 7. The applicable height limit for a structure is the base height limit plus any height allowed as a bonus under this Chapter 23.49 and any additional height allowed by special exception or departure, or by subsection 23.49.008.A.4. The height of a structure shall not exceed the applicable height limit, except as provided in subsections 23.49.008.B, 23.49.008.C, and 23.49.008.D.
- 8. The height of rooftop features, as provided in subsection 23.49.008.D, is allowed to exceed the applicable height limit.

5

6

7

8

9

10

11

12

13

- 2. The enclosed space is occupied only by those uses or features otherwise permitted in this Section 23.49.008 as an exception above the height limit. The exception in this subsection 23.49.008.B shall not be combined with any other height exception for screening or rooftop features to gain additional height.
 - C. Height in Downtown Mixed Residential (DMR) zones is regulated as follows:
- 1. A structure that contains only non-residential or live-work uses may not exceed the lowest height limit established on the Official Land Use Map, except for rooftop features permitted by subsection 23.49.008.D.
- 2. In DMR zones for which only two height limits are established, only those portions of structures that contain only residential uses may exceed the lower height limit, and they may extend to the higher height limit established on the Official Land Use Map.
- 3. On lots in the DMR/C ((65/65-150)) 75/75-170 zone, the base height limit is ((65)) 75 feet, and it is the applicable height limit for all structures, except that:
- a. The applicable height limit is 85 feet if the applicant qualifies for extra floor area under Section 23.49.023 and Chapter 23.58A, the structure has no non-residential or live-work use above ((65)) 75 feet, and the structure does not qualify for a higher height limit under this subsection 23.49.008.C.3.
- b. The applicable height limit is ((150)) 170 feet if the applicant qualifies for extra floor area under Section 23.49.023 and Chapter 23.58A; the structure has no non-residential or live-work use above ((65)) 75 feet; the lot includes all or part of a mid-block corridor that satisfies the conditions of Section 23.58A.040, except to the extent any waiver of such conditions is granted by the Director; and the standards of subsection 23.49.156.B and Section 23.49.163 are satisfied.

ı	Brennon Staley/Dennis Meier/Eric McConaghy/Lish Whitson
ı	OPCD MHA Chinatown-ID Implementation ORD
ı	D4D5

	<u> </u>
1	4. On lots in the DMR/C ($(65/65-85)$) $75/75-95$ zone, the base height limit is
2	((65)) 75 feet, and it is the applicable height limit for all structures, except that the applicable
3	height limit is ((85)) 95 feet if the applicant qualifies for extra floor area under Section 23.49.023
4	and Chapter 23.58A and the structure has no non-residential or live-work use above ((65)) 75
5	feet.
6	* * *
7	F. In all Downtown zones except the IDM 75-85 and PMM-85 zones and all DH1, DH2,
8	and PSM zones, and except for projects that receive additional height pursuant to subsection
9	23.49.008.G, an additional 10 feet in height is permitted above the otherwise applicable
10	maximum height limit for residential uses for a structure that includes residential dwelling units
11	that comply with all of the following conditions:
12	1. Unit number and size. The structure includes a minimum of ten dwelling units that
13	each have a minimum area of 900 gross square feet and include three or more bedrooms; and
14	2. Amenity area. Each dwelling unit shall have access to an outdoor amenity area that is
15	located on the same story as the dwelling unit and meets the following standards:
16	a. The amenity area has a minimum area of 1300 square feet and a
17	minimum horizontal dimension of 20 feet; and
18	b. The amenity area must be common amenity area, except that up to 40%
19	of the amenity area may be private provided that: the private and common amenity area are
20	continuous and are not separated by barriers more than 4 feet in height; and the private amenity
21	areas are directly accessible from units meeting these requirements; and
22	c. The common amenity area includes children's play equipment; and
23	d. The common amenity area is located at or below a height of 85 feet.

1	G. In DMC 85/75-170, DMR/C 75/75-95, DMR/C 75/75-170, IDM 85/85-170, IDM
2	165/85-170, IDR/C 125/150-270, and IDR 45/125-270 districts, and except for projects that
3	receive additional height pursuant to subsection 23.49.008.F, an additional 10 feet in height is
4	permitted above the otherwise applicable maximum height limit for residential uses for a
5	structure that meets the following conditions:
6	1. For purposes of application of Chapter 23.58C to the portion of the structure below the
7	otherwise applicable maximum height limit for residential uses:
8	a. At least ten units are provided in the structure to comply with Chapter
9	23.58C through the performance option pursuant to the calculation under subsection
10	23.58C.050.A;
11	b. Notwithstanding any contrary requirements of subsections
12	23.58C.050.C.3.a.2 and 23.58C.050.C.6.a, at least ten of the units provided to comply with
13	Chapter 23.58C through the performance option shall, for a rental unit with net unit area of
14	greater than 400 square feet, (1) at initial occupancy by a household, serve households with
15	incomes no greater than 50 percent of median income, and (2) have rent levels such that monthly
16	rent shall not exceed 30 percent of 50 percent of median income.
17	2. Units contained in the 10 additional feet of height available under subsection
18	23.49.008.G shall not be included for purposes of the calculation under subsection 23.58C.050.A
19	and gross floor area contained in the 10 additional feet of height available under this subsection
20	23.49.008.G shall not be included for purposes of the calculation under subsection
21	23.58C.040.A.
22	Section 6Section 5. Subsection 23.49.011.A of the Seattle Municipal Code, which section
23	was last amended by Ordinance 125291, is amended as follows:

23.49.011 Floor area ratio

1

2

3

4

A. General standards

1. The base and maximum floor area ratio (FAR) for each zone is provided in

Table A for 23.49.011.

Table A for 23.49.011
Base and maximum floor area ratios (FARs)

Zone designation	Base FAR	Maximum FAR
Downtown Office Core 1 (DOC1)	6	21
Downtown Office Core 2 (DOC2)	5	15
Downtown Retail Core (DRC)	3	6
Downtown Mixed Commercial (DMC)	4 in DMC 75 4.5 in DMC 95 5 in DMC 145, DMC 170, DMC 240/290-440, and DMC 340/290-440 3 in DMC 85/((65-150)) 75-170	5 in DMC 75 5.5 in DMC 95 6 in DMC 170, except 9 for hotels 8 in DMC 145 and DMC 240/290-440 11 in DMC 340/290-440 ((\$5))\(\delta\) in DMC 85/((\(\delta\)5-150)) 75-170
Downtown Mixed Residential/Residential (DMR/R)	1 in DMR/R 95/65 1 in DMR/R 145/65 1 in DMR/R 280/65	1.5 in DMR/R 95/65 2.5 in DMR/R 145/65 2.5 in DMR/R 280/65
Downtown Mixed Residential/Commercial (DMR/C)	1 in DMR/C 95/75 1 in DMR/C 145/75 2 in DMR/C 280/125 2.5 in DMR/C ((65/65-85)) <u>75/75-95</u> 2.5 in DMR/C ((65/65 - <u>150</u>)) <u>75/75-170</u>	4.5 in DMR/C 95/75 4.5 in DMR/C 145/75 5.5 in DMR/C 280/125 ((4))4.5 in DMR/C ((65/65-85)) 75/75-95 ((4))4.5 in DMR/C ((65/65-150)) 75/75-170
Pioneer Square Mixed (PSM)	NA ⁽¹⁾	NA ⁽¹⁾

Table A for 23.49.011 Base and maximum floor area ratios (FARs)

Zone designation	Base FAR	Maximum FAR
International District Mixed (IDM)	3, except 6 for hotels ⁽²⁾ , in IDM 75- 85 ((and IDM 75/85-150)) 4, except 7 for hotels ⁽³⁾ , in IDM 85/85-170 3 in IDM ((150/85-150)) 165/85-170	3, except 6 for hotels ⁽²⁾ , in IDM 75-85 4, except 7 for hotels ⁽³⁾ , in ((and)) IDM ((75/85- 150))85/85-170 ((6))7 in IDM ((150/85- 150))165/85-170
International District Residential (IDR)	((1)) <u>1.5</u>	2 if 50 percent or more of the total gross floor area on the lot is in residential use
International District Residential/Commercial (IDR/C)	$((3))$ 4, except $((6))$ 7 for hotels $((^{(2)}))$ (3)	$((3))\underline{4}$, except $((6))\underline{7}$ for hotels $(((2)))^{(3)}$
Downtown Harborfront 1 (DH1)	NA	NA
Downtown Harborfront 2 (DH2)	2.5	Development standards regulate maximum FAR
Pike Market Mixed (PMM)	7	7

Footnotes to Table A for 23.49.011

2. Chargeable floor area shall not exceed the applicable base FAR except as expressly authorized pursuant to this Chapter 23.49.

a. In DOC1, DOC2, and DMC zones that are located outside of South

- Downtown, if chargeable floor area above the base FAR is allowed on a lot for development that
- 6 includes a new structure and the project is located within the Local Infrastructure Project Area
- 7 | for Downtown and South Lake Union as shown on Map A for 23.58A.044, the first increment of

1

2

3

4

⁽¹⁾ NA = Not Applicable, except in subsection 23.49.180.E.

⁽²⁾ In the IDM 75-85 ((and IDM 75/85 150 zones)) zone, hotel use may be combined with up to 3 FAR of other chargeable floor area, up to a total of 6 FAR.

⁽³⁾ In the IDM 85/85-170 and the IDR/C zones, hotel use may be combined with other chargeable floor area, provided that the total chargeable floor area of uses other than hotel use does not exceed 4 FAR, and the total chargeable floor area of all uses does not exceed 7 FAR.

be gained by acquiring regional development credits pursuant to Section 23.58A.044.

Table B for 23.49.011 First increment of FAR above the base FAR achieved <u>through</u> acquisition of regional development credits

Zone	FAR
All DOC1 zones	1.0
All DOC2 zones	0.75
DMC 340/290-440	0.50
DMC 145, DMC 170, and DMC 240/290- 440	0.25

3

5

6

7

8

9

11

12

13

14

15

16

17

2

b. In DOC1, DOC2, DH2, and DMC zones outside of South Downtown,

additional chargeable floor area above the first increment of FAR that exceeds the base FAR

may be obtained only by qualifying for floor area bonuses pursuant to Section 23.49.012 or

Section 23.49.013, or by the transfer of TDR pursuant to Section 23.49.014, or both, except as

otherwise expressly provided in this subsection 23.49.011.A.2. If the requirements of subsection

23.49.011.A.2.a do not apply, the first increment of floor area that exceeds the base FAR shall be

10 zero.

c. In no event shall the use of bonuses, TDR, or regional development credits, or any combination of them, be allowed to result in chargeable floor area in excess of the maximum as set forth in Table A for 23.49.011, except that a structure on a lot in a planned community development pursuant to Section 23.49.036 or a combined lot development pursuant to Section 23.49.041 may exceed the FAR otherwise permitted on that lot, provided the chargeable floor area on all lots included in the planned community development or combined lot development as a whole does not exceed the combined total permitted chargeable floor area.

1	i. No chargeable floor area above the base FAR shall be granted to any
2	proposed development that would result in significant alteration to any designated feature of a
3	Landmark structure, unless a certificate of approval for the alteration is granted by the
4	Landmarks Preservation Board.
5	j. On a lot entirely in a DOC1 zone, additional chargeable floor area equal
6	to 1.0 FAR may be permitted above the increment achieved through a commitment as prescribed
7	in subsection 23.49.011.A.2.a, or above the base FAR after expiration of that subsection
8	23.49.011.A.2.a, on a lot that includes one or more qualifying Landmarks, subject to the
9	following conditions:
10	1) The structure is rehabilitated to the extent necessary so that all
11	features and characteristics controlled or designated by ordinance pursuant to Chapter 25.12 or
12	Ordinance 102229 are in good condition and consistent with the applicable ordinances and with
13	any certificates of approval issued by the Landmarks Preservation Board, all as determined by
14	the Director of Neighborhoods; and
15	2) A notice shall be recorded in the King County Recorder's
16	Office, in form satisfactory to the Director, regarding the bonus allowed and the effect thereof
17	under the terms of this Chapter 23.49. For purposes of this Section 23.49.011, a "qualifying
18	Landmark" is a structure that:
19	a) Has a gross floor area above grade of at least 5,000
20	square feet;
21	b) Is separate from the principal structure or structures
22	existing or to be developed on the lot, except that it may abut and connect with one such
23	structure along one exterior wall;

1	a) The gross floor area of the structure above grade is a
2	minimum of 5,000 square feet and does not exceed 50,000 square feet;
3	b) The height of the structure is 125 feet or less, not
4	including rooftop features as specified in subsection 23.49.008.D;
5	c) The structure was not constructed or substantially
6	structurally modified since July 13, 1982; and
7	d) The structure is not occupied by parking above the
8	ground floor.
9	2) If the structure is removed from the lot or ceases to be a
10	qualifying small structure, then any development on the portion of the lot previously occupied by
11	the structure, defined by a rectangle enclosing the exterior walls of the structure as they exist at
12	the time the bonus is granted and extended to the nearest street frontage, shall be limited to a
13	maximum floor area of 50,000 square feet for all uses and a maximum height of 125 feet,
14	excluding any rooftop features as specified in subsection 23.49.008.D.
15	3) A notice shall be recorded with the King County Recorder's
16	Office, in form satisfactory to the Director, regarding the bonus allowed and the effect thereof
17	under the terms of this Chapter 23.49.
18	4) Bonus floor area under this subsection 23.49.011.A.2.k may not
19	be granted on the basis of a Landmark structure for which bonus floor area is allowed under
20	subsection 23.49.011.A.2.j, but may be allowed on the basis of a different structure or structures
21	that are on the same lot as a Landmark structure for which such bonus floor area is allowed.
22	1. Additional floor area in the PSM 85-120 zone is subject to subsection
23	23.49.180.E.
	1

1	m. In IDM, DMR, and DMC zones within South Downtown, chargeable
2	floor area in excess of the base FAR may be obtained only by qualifying for floor area bonuses
3	pursuant to Sections 23.58A.024 and 23.49.013, or by the transfer of TDR pursuant to Section
4	23.49.014, or both, and except as permitted in subsection 23.49.011.A.2.h, only if the conditions
5	of this subsection 23.49.011.A.2.m also are satisfied:
6	1) For a new or existing structure, the applicant shall make a
7	commitment that the proposed development will meet the green building standard and shall
8	demonstrate compliance with that commitment, all in accordance with Chapter 23.58D.
9	2) Seventy-five percent of the chargeable floor area in excess of
10	base FAR shall be gained through bonuses under Section 23.58A.024 ((or through use of
11	Housing TDR from within South Downtown).
12	3) Twenty-five percent of the chargeable floor area in excess of
13	base FAR shall be gained by one or any combination of TDR or public open space amenities,
14	subject to the conditions and limits of this Section 23.49.011, Section 23.49.013, Section
15	23.49.014, and the following:
16	a) TDR that may be used on a lot in South Downtown are
17	limited to South Downtown Historic TDR, open space TDR from within South Downtown,
18	Housing TDR from within South Downtown, or any combination of these consistent with this
19	Chapter 23.49; and
20	b) Amenities eligible for a bonus on a lot in South
21	Downtown are limited to public open space amenities pursuant to Section 23.49.013.
22	3. In a DOC1, DOC2, DRC, or DMC zone, for a lot that includes a qualifying
23	Landmark structure with a performing arts theater, the base FAR specified in Table A for

4. The Master Use Permit application to establish any bonus development under this subsection 23.49.011.A.4 shall include a calculation of the amount of bonus development sought and shall identify the manner in which the conditions to such bonus development shall be satisfied. The Director shall, at the time of issuance of any Master Use Permit decision approving any such bonus development, issue a Type I decision as to the amount of bonus development to be allowed and the conditions to such bonus development, which decision may include alternative means to achieve bonus development, at the applicant's option, if each alternative would be consistent with this Section 23.49.011 and any other conditions of the permit, including

* * *

<u>Section 7</u>Section 6. Section 23.49.013 of the Seattle Municipal Code last amended by the ordinance introduced as Council Bill 118940, is amended as follows:

23.49.013 Bonus floor area for amenities

Design Review if applicable.

A. An applicant may achieve a portion of the chargeable floor area to be established in addition to base FAR through bonuses for amenities, subject to the limits in this Chapter 23.49. Amenities for which bonuses may be allowed are limited to:

- 1. Public open space amenities, including hillside terraces on sites shown as eligible for bonuses on Map 1J, urban plazas in DOC1, DOC2, and DMC 340/290-440 zones, parcel parks in DOC1, DOC2, DMC, DMR, DH2, and IDM zones, public atria in DOC1, DOC2, DMC 340/290-440, and DMC 85/((65-150)) 75-170 zones, and green street improvements and green street setbacks on designated green streets;
- 2. Hillclimb assists or shopping corridors on sites shown as eligible for these respective bonuses on Map 1J;

4

5

6 7

8

9

10

11

12 13

14

15

16

17 18

19

20

21

22

23

3) The open space must have a minimum contiguous area of 5.000

square feet, except as may be permitted pursuant to subsection 23.49.013.B.1.b.4.

4) Departures from standards for the minimum size of off-site open space and maximum distance from the project may be allowed by the Director as a Type I decision if the Director determines that if such departures are approved, the proposed open space will meet the additional need for open space caused by the project, and improve public access to the open space compared to provision of the open space on-site.

5) The owner of any lot on which off-site open space is provided to meet the requirements of this Section 23.49.013 shall execute and record an easement or other instrument in a form acceptable to the Director assuring compliance with the requirements of this Section 23.49.013, including applicable conditions of the Downtown Amenity Standards.

c. Public restrooms shall be on a ground floor; shall satisfy all codes and accessibility standards; shall be open to the general public during hours that the structure is open to the public, although access may be monitored by a person located at the restroom facility; shall be maintained by the owner of the structure for the life of the structure that includes the bonused space; and shall be designated by signs sufficient so that they are readily located by pedestrians on an abutting street or public open space. The Director is authorized to establish standards for the design, construction, operation, and maintenance of public restrooms qualifying for a bonus, consistent with the intent of this subsection 23.49.013.B.1.c to encourage the provision of accessible, clean, safe, and environmentally sound facilities.

2. Options for provision of amenities. Amenities must be provided by performance except as expressly permitted in this Section 23.49.013. The Director may accept a cash payment for green street improvements and a related voluntary agreement from the

applicant, subject to this Section 23.49.013, the Downtown Amenity Standards, and ((the Green Street)) Director's Rule 11-2007 or its successor, if the Director determines that improvement of a green street abutting or in the vicinity of the lot within a reasonable time is feasible. The cash payment must be in an amount sufficient to improve fully 1 square foot of green street space for each 5 square feet of bonus floor area allowed for such payment. The cash payment shall be maintained in a restricted account and shall be used to improve a green street abutting or in the vicinity of the lot.

3. Ratios and limits. Amenities may be used to gain floor area according to the applicable ratios, and subject to the limits in Section 23.49.011 and in Table A for 23.49.013.

Table A for 23.49.013 Downtown amenities										
Amenity	menity Zone location of lots eligible to use bonus							Bonus	Maximum	
	DOC1	DOC2	DMC 340/290-440	DH2, DMC 145, DMC 170, DMC 85/((65-150)) <u>75-170</u> , and DMC 240/290-440	DRC	DMR	IDM	ratio	(in square feet) of floor area eligible for a bonus or maximum floor area gain	
Hillside Terrace	Only eli 23.49	gible for	bonus at locati	ons specified or	n Map 1J	of Chapt	ter	5:1	6,000	
Urban Plaza	X	X	X					5:1	15,000	
Commercial Parcel Park						X	5:1	7,000		
Residential X X X X 5:1						12,000				
Green Street Parcel Park	Eligible for bonus only on lots abutting a designated green street 5:1 7,000									
Public Atrium	X	X	X					5:1	5,500	
Green Street Improvement	Eligible for bonus only on lots abutting a designated green street 5:1 No limit									

Amenity	Zone location of lots eligible to use bonus								Maximum	
·	DOC1	DOC2	DMC 340/290-440	DH2, DMC 145, DMC 170, DMC 85/((65-150)) 75-170, and DMC 240/290-440	DRC	DMR	IDM	ratio	(in square feet) of floor area eligible for a bonus or maximum floor area gain	
Green Street Setback	Setback not subject to property line street wall requirement 1:1 of lot's green street								the length of lot's	
Hillclimb Assist	Only eli 23.49	gible for	bonus at locati	ons specified or	ı Map 1J	of Chap	ter	Not applicabl e	Maximum gain of 0.5 FAR	
Shopping Corridor	Only eli 23.49	gible for	bonus at locati	ons specified or	Map 1J	of Chap	ter	5:1	7,200	
Transit Station Access	X	X X X X X X Applicabl gain of 1.0 e FAR								
Public Restroom	X	X	X	X	X	X		7:1	No limit	
Human Services	X	X	X	X	X	X		7:1	10,000	

4. Downtown Amenity Standards

a. The Director shall approve a feature for a bonus if the Director determines that the feature satisfies the eligibility conditions of the Downtown Amenity Standards, and that the feature carries out the intent of this Section 23.49.013 and the guidelines in the Downtown Amenity Standards.

b. The Director may allow departures from the eligibility conditions in the Downtown Amenity Standards as a Type I decision, if the applicant can demonstrate that the amenity better achieves the intent of the amenity as described in this Chapter 23.49 and the

- Downtown Amenity Standards, and that the departure is consistent with any applicable criteria for allowing the particular type of departure in the Downtown Amenity Standards.
- c. The Director may allow departures from the eligibility conditions in the Downtown Amenity Standards as a Type I decision, to allow floor area in a Landmark structure satisfying the standards of subsection 23.49.011.A.2.j or in a small structure satisfying the standards of subsection 23.49.011.A.2.k to qualify as floor area eligible for a bonus if adapted to serve as a hillclimb assist, museum, shopping corridor, or public atrium amenity.
- d. The Director may condition the approval of a feature for a bonus as provided in the Downtown Amenity Standards.
- 5. Open space amenities. Open space amenities must be newly constructed on a lot in a Downtown zone in compliance with the applicable provisions of this Chapter 23.49 and the Downtown Amenity Standards.
- 6. Declaration. If amenities are to be provided on-site for purposes of obtaining bonus floor area, the owner shall execute and record a declaration in a form acceptable to the Director identifying the features and the fact that the right to develop and occupy a portion of the gross floor area on the site is based upon the long-term provision and maintenance of those amenities.
- 7. Duration; alteration. All bonused amenities shall be provided and maintained in accordance with the applicable provisions of this Section 23.49.013 and the Downtown Amenity Standards for as long as the portion of the chargeable floor area gained by the amenities exists. A permit is required to alter or remove any bonused amenity.

any use based upon TDR, will be issued for development that includes TDR until the applicant's

- 1 possession of TDR is demonstrated according to rules promulgated by the Director to implement
- 2 this Section 23.49.014.

Table A for 23.49.014 Permitted use of TDR

	Types of TDR									
Zones ¹	Within-block TDR	Housing TDR	DMC Housing TDR	Landmark TDR and Landmark Housing TDR	Open Space TDR	South Downtown Historic TDR				
DOC1 and DOC2	S, R	S, R	X	S, R	S, R	R				
DRC	S, R ²	S, R ²	X	S, R ²	S, R ²	R				
DMC 340/290-440	S, R	S, R	S	S, R	S, R	R				
DMC 145 and DMC 240/290-440	S ³	S, R	S, R	S, R	S, R	R				
DMC 170	X	S, R	S, R	S, R	S, R	R				
DMC ((85)) <u>95</u> and DH2	X	S, R	X	S, R	S, R	R				
DMC 75 and DMC 85/((65-150)) <u>75-170</u>	X	S	X	S	S	R				
DMR	X	S, R ⁴	X	S, R ⁴	S, R ⁴	$ m R^{4}$				
IDR	X	S	X	X	S	S				
IDR/C	X	S	X	X	S, R ⁵	S				
IDM	X	S, R	X	X	S, R ⁵	S, R				
PSM	X	S	X	X	S 5	S, R				

S = Eligible sending lot.

Footnotes to Table A for 23.49.014

R = Eligible receiving lot.

X = Not permitted.

¹ Development rights may not be transferred to or from lots in the PMM or DH1 zones.

² Transfers to lots in a DRC zone are permitted only from lots that also are zoned DRC.

³ Transfers are permitted only from lots zoned DMC to lots zoned DOC1.

⁴ Transfers to lots in a DMR zone are permitted only from lots that also are zoned DMR except

Table A for 23.49.014 Permitted use of TDR

1

3

4

5

6

7

8

9

10

11

12

13

14

15

16

	Types of TDR					
Zones ¹	Within-block TDR	Housing TDR	DMC Housing TDR	Landmark TDR and Landmark Housing TDR	Open Space TDR	South Downtown Historic TDR

that transfer of TDR to a lot in a DMR zone located in South Downtown is permitted from any eligible sending lot in South Downtown.

2 ***

Section 9Section 8. Section 23.49.023 of the Seattle Municipal Code, which section was

last amended by Ordinance 125163, is amended as follows:

23.49.023 Extra residential floor area and hotel floor area in South Downtown;

transferable development potential (TDP); limits on TDP sending sites

A. Zones where extra residential floor area may be allowed. In South Downtown, extra residential floor area, as defined in subsection 23.58A.004.B, is permitted in DMC, DMR, IDM, and IDR zones and in PSM zones except the PSM 100 and PSM 85-120 zones according to this Section 23.49.023 and Chapter 23.58A.

B. Means to achieve extra residential floor area.

1. Except as provided in subsection 23.49.023.B.2, if ((\(\frac{14}{5}\))) the maximum height limit for residential use is ((\(\frac{85}{5}\)))95 feet or lower, the applicant shall use housing bonus residential floor area, as defined in subsection 23.58A.004.B, to achieve all extra residential floor area on the lot. If the maximum height limit for residential use is greater than ((\(\frac{85}{5}\)))95 feet, the applicant shall use housing bonus residential floor area, as defined in subsection 23.58A.004.B, to achieve

⁵ Transfers of open space TDR to lots in South Downtown are permitted only from lots that are also located in South Downtown.

3. As a condition to using the bonus residential floor area under this subsection 23.49.023.C, except from a City-owned sending lot, the fee owner of the lot shall execute and record an agreement running with the land, in form and content acceptable to, and accepted in writing by, the Director of Neighborhoods, providing for the rehabilitation and maintenance of the historically significant structure or structures on the lot. The Director may require evidence that each holder of a lien has effectively subordinated the lien to the terms of the agreement, and that any holders of interests in the property have agreed to its terms. To the extent that the contributing structure requires restoration or rehabilitation for the long-term preservation of the structure or its historically or architecturally significant features, the Director of Neighborhoods may require, as a condition to acceptance of the necessary agreement, that the owner of the lot apply for and obtain a certificate of approval from the Director of Neighborhoods after review by the International Special Review District Board, as applicable, for the necessary work, or post security satisfactory to the Director of Neighborhoods for the completion of the restoration or rehabilitation, or both.

D. Transferable Development Potential (TDP)

- 1. Open space TDP may be transferred from a lot in any zone in South Downtown, subject to Section 23.58A.040, but only to a lot in South Downtown that is eligible to use TDP.
- 2. South Downtown Historic TDP may be transferred from a lot in any zone within the Pioneer Square Preservation District or the International Special Review District, subject to Section 23.58A.040, but only to a lot in South Downtown that is eligible to use TDP.
 - E. Limits on TDP sending sites

- 1. Development on any lot from which TDP is transferred is limited pursuant to Section 23.58A.040, any other provision of this Title 23 notwithstanding.
- 2. Lot coverage on any lot from which open space TDP is transferred is limited pursuant to Section 23.58A.040.
- F. For new structures in PSM, IDM, DMR, and DMC zones within South Downtown that include extra residential floor area pursuant to Chapter 23.58A, the applicant shall make a commitment that the proposed development will meet the green building standard and shall demonstrate compliance with that commitment, all in accordance with Chapter 23.58D.
- G. Extra floor area for hotel use in IDM ((75/85-150)) 85/85-170. In a mixed_use development that includes residential use and hotel use in an IDM ((75/85-150)) 85/85-170 zone, extra floor area for hotel use above base height limits may be gained under this Section 23.49.023 on the same terms and conditions as extra residential floor area if the structure otherwise qualifies to exceed base height limits under subsection 23.49.208.E. If extra residential floor area is gained for the same development, it shall be combined with any such extra floor area in hotel use for all purposes under this Section 23.49.023 and under Chapter 23.58A.

<u>Section 10</u>Section 9. Subsection 23.49.156.B of the Seattle Municipal Code, which section was last amended by Ordinance 125291, is amended as follows:

23.49.156 Downtown Mixed Residential, minimum lot size

- B. This subsection 23.49.156.B applies within DMR zones in South Downtown.
- 1. The minimum lot size for any structure greater than ((85)) 95 feet in height is 40,000 square feet.

2

3

4

5

6

7

8

9

10

11

12 13

14

15

16

18

17

19

2. To meet the minimum lot size requirement, a lot may be combined with one or more abutting lots, whether occupied by existing structures or not, provided that the total area of the combined lots meets the minimum lot size requirement and the lot coverage of the proposed and any existing structures does not exceed the applicable lot coverage limits in Section 23.49.158.

* * *

Section 11Section 10. Subsection 23.49.158.C of the Seattle Municipal Code, last

* * *

amended by the ordinance introduced as Council Bill 118940, is amended as follows:

23.49.158 Downtown Mixed Residential, coverage and floor size limits

C. In South Downtown, the following coverage limits apply:

1. For structures up to ((85)) 95 feet in height, coverage limits are shown in Table

B for 23.49.158:

((Table B for 23.49.158

Percent Coverage Permitted by Height Range

For Structures Up To 85 Feet in Height in South Downtown))

<u>Table B for 23.49.158</u> <u>Percent coverage permitted for structures 95 feet in height or less in South Downtown</u>	
Height of portion of structure	
65 feet or less	No limit
Greater than 65 feet up to ((85)) 95 feet	75((%))

2. For buildings greater than ((85)) 95 feet in height, portions of structures above 65 feet in height are limited to 50 percent lot coverage.

corridor must be separated at all points by a minimum horizontal distance of 55 feet, unless

subsection 23.49.164.D.6 applies.

20

6. If a mid-block corridor abuts a side lot line that is not a street lot line, at all levels above 45 feet structures on that lot must set back from that side lot line at all points by a minimum horizontal distance of 45 feet.

7. Waiver or modification of requirements, limits, and standards

a. For developments in the International Special Review District, the Director may waive or modify the requirements, limits, and standards referred to in subsection 23.49.164.D.2 and 23.49.164.D.3 as a Type I decision if, upon consultation with the Director of Neighborhoods, the Director determines that waiving or modifying a requirement, limit, or standard will increase availability of affordable housing meeting the provisions of subsection 23.49.164.D.7.b and will better meet the goals and objectives of Section 23.66.302.

b. For purposes of this subsection 23.49.164.D.7, housing is affordable if it receives public funding and/or an allocation of federal low-income housing tax credits, and is subject to a regulatory agreement, covenant, or other legal instrument recorded on the property title and enforceable by The City of Seattle, Washington State Housing Finance Commission, State of Washington, King County, U.S. Department of Housing and Urban Development, or other similar entity as approved by the Director of Housing, which restricts at least 40 percent of the units to occupancy by households earning no greater than 60 percent of median income, and controls the rents that may be charged, for a minimum period of 40 years.

Section 13 Section 12. Subsection 23.49.208.E of the Seattle Municipal Code, which section was last amended by Ordinance 123589, is amended as follows:

23.49.208 International District Mixed, structure height

* * *

- 2
- 3
- 4

S. Weller Street.

- 5
- 6
- 7
- 8
- 9
- 10
- 11
- 13
- 14
- 15
- 16
- 17
- 19

- 20
- 22

- 2. Upper-level setbacks north of S. Weller Street. North of S. Weller ((St.)) Street, a continuous setback of at least 15 feet from abutting street lot lines is required for portions of a
- structure above 85 feet in height, except that no setback is required from street lot lines abutting
 - 3. Green street upper-level setback. If a lot abuts a designated green street, a
- continuous upper-level setback of at least 20 feet is required for all portions of structures above a
- height of 45 feet along the green street lot line.
 - 4. ((Facade)) Facade modulation. For a structure that exceeds 85 feet in height,
- modulation is required for the portion of a street-facing ((facade)) facade above 45 feet in height
 - if any part of the ((facade)) facade above that height is located less than 15 feet from street lot
- lines and the ((façade)) facade above that height exceeds a length of 110 feet measured parallel
- 12 to the street lot line. Projections from the street-facing ((façade)) facade or any other facade, such
- as balconies, within 15 feet of street lot lines or their projection, are included in this
 - measurement of length. If ((facade)) facade modulation is required, a portion of the ((facade))
- facade with a minimum length of 30 feet must be set back a minimum depth of 15 feet from
- street lot lines at all levels above 45 feet.
 - B. In the IDM ((150/85-150)) 165/85-170 zone, upper-level development standards
 - include upper-level setbacks and ((façade)) facade modulation.
 - 1. Upper_level setback. For lots abutting Maynard Avenue S., a continuous upper-
 - level setback of at least 15 feet from the lot line abutting Maynard Avenue S. is required for
- 21 portions of a structure above 45 feet in height.
 - 2. ((Façade)) Facade modulation. For structures exceeding 85 feet in height,
- 23 modulation is required for portions of the street-facing facade exceeding 65 feet in height and

4

5

6

7

8

9

10

11

12

13

14

15

16

17

18

19

20

21

22

located less than 10 feet from a street lot line. The maximum length of a street-facing ((façade))

2 <u>facade</u> without modulation is 110 feet, measured parallel to the street lot line. Projections from

the street-facing ((façade)) facade, such as balconies, are included in the measurement of length.

Where ((façade)) facade modulation is required, a portion of the ((façade)) facade must set back

a minimum depth of 10 feet from street lot lines for a minimum length of 30 feet.

<u>Section 15</u>Section 14. Section 23.49.242 of the Seattle Municipal Code, last amended by Ordinance 124843, is amended as follows:

23.49.242 International District Residential, development standards

A. Scope((÷)) : application to mixed-use structures. The provisions of this Section 23.49.242 apply in IDR and IDR/C zones. If residential and non-residential uses are combined in the same structure, the standards specified for the respective categories of use apply to that portion of the structure occupied by those uses. If uses subject to different standards are combined on the same story of a structure, the standards for the predominant use in the story apply. For purposes of this Section 23.49.242, ((live/work)) live-work uses are considered entirely ((nonresidential)) non-residential.

B. Minimum lot size requirement. The minimum lot size is 21,000 square feet for any structure exceeding a height of ((150)) 170 feet excluding rooftop features.

C. Coverage limits((-))

1. Upper_level coverage limits do not apply to structures 85 feet in height or less excluding rooftop features on lots of 8,000 square feet or less in IDR zones, or to structures 125 feet in height or less excluding rooftop features on lots of any size in IDR/C zones, or to rooftop features that are identified in Section 23.66.332.

- 2. For structures ((150)) $\underline{170}$ feet in height or less, coverage limits are shown in
- 2 Table A for 23.49.242.

5

6

7

- 3 ((Table A for 23.49.242
- 4 | Coverage Limits Per Story for Structures 150 Feet in Height or Less))

Table A for 23.49.242 Coverage limits per story for structures 170 feet in height or less		
Height of story ¹	ry ¹ Floor area permitted per story	
	Stories with residential uses as the predominant use	Stories with non-residential/live- work uses as the predominant use
65 feet or less	No limit	No limit
Greater than 65 feet up to 125 feet	75% of lot area	No limit
Greater than 125 feet up to ((150)) <u>170</u> feet	65% of lot area	Not applicable

Footnote to Table A for 23.49.242

3. For structures exceeding ((150)) $\underline{170}$ feet in height excluding rooftop features

- that include non-residential uses as the predominant use on any story wholly or in part above 45
- 8 | feet in height, coverage limits are shown in Table B for 23.49.242.
- 9 ((Table B for 23.49.242
- 10 Coverage Limits Per Story for Structures Exceeding 150 Feet in Height With Stories in
- 11 **Predominantly Non-Residential/Live-Work Use Above 45 feet in Height**))

Table B for 23.49.242 Coverage limits per story for structures exceeding 170 feet in height with stories in predominantly non-residential/live-work use above 45 feet in height	
Height of story ¹	Floor area permitted per story
45 feet or less	No limit

¹ If any part of a story is above a given height, the limit applies as if the entire story were above that height.

Table B for	23.49.242
-------------	-----------

Coverage limits per story for structures exceeding 170 feet in height with stories in predominantly non-residential/live-work use above 45 feet in height

Height of story ¹	Floor area permitted per story
Greater than 45 feet up to 125 feet	For stories with ((nonresidential)) non-residential uses as the predominant use: no limit For stories predominantly in residential use: ((35%)) 40% of lot area, or an average gross floor area of 9,000 square feet, whichever is greater, provided that no single story exceeds a gross floor area of 11,500 square feet ²
Greater than 125 feet ((up to 240 feet))	((35%)) 40% of lot area or an average gross floor area per story of 9,000 square feet, whichever is greater, provided that no single story exceeds a gross floor area of 11,500 square feet ²

Footnotes to Table B for 23.49.242

- 4. For structures exceeding ((150)) 170 feet in height excluding rooftop features
- 3 that include residential uses as the predominant use on every story wholly or in part above 45
- 4 | feet in height, coverage limits are shown in Table C for 23.49.242((÷)).
- 5 ((Table C for 23.49.242

1

2

- 6 Coverage Limits Per Story for Structures Exceeding 150 Feet in Height
- 7 With All Stories in Residential Use Above 45 feet in Height))

Table C for 23.49.242

Coverage limits per story for structures exceeding 170 feet in height with all stories in residential use above 45 feet in height

Height of story ¹	Floor area permitted per story	
45 feet or less		No limit
Greater than 45		75% of lot area
feet up to 85 feet		

¹ If any part of a story is above a given height, the limit applies as if the entire story were above that height.

² The stories eligible for coverage limit averaging are all of those that have floor areas predominantly in residential use. Averaging rules and further restrictions are in subsection 23.49.242.C.5.

D4 <u>D5</u>	
Table C for 23.49.242 Coverage limits per story for structures exceeding 170 feet in height with all stories in residential use above 45 feet in height	
Height of story ¹	Floor area permitted per story
Greater than 85 feet ((up to 240 feet))	((35%)) 40% of lot area, or an average gross floor area of 9,000 square feet per story, whichever is greater, provided that no single story exceeds a gross floor area of 11,500 square feet ²
above that height. The stories eligib	C for 23.49.242 cory is above a given height, the limit applies as if the entire story were sole for coverage limit averaging are those that are above 85 feet. Averaging strictions are in subsection 23.49.242.C.5.

5. For any structure greater than ((450)) 170 feet in height excluding rooftop features, gross floor area of any story that is eligible for coverage limit averaging under Table B for 23.49.242 or Table C for 23.49.242 shall not exceed ((35)) 40 percent of the lot area, unless the average gross floor area of all stories eligible for averaging is no more than 9,000 square feet per story; and in any case no single story above a height of 85 feet shall exceed a gross floor area of 11,500 square feet. For purposes of this subsection 23.49.242.C.5, gross floor area for any story of less than 4,000 square feet is assigned a value of 4,000 square feet for the purpose of calculating average floor area.

D. Setbacks

- 1. The following minimum setbacks are required for structures on lots abutting a green street designated on Map 1F or another map identified in a note to Map 1F:
- a. In an IDR zone, a continuous upper-level setback of 15 feet is required from the green street lot line for all portions of the structure above 45 feet in height. This setback is not required if a structure is 65 feet in height or less, except on Maynard Avenue S.

structure above a height of 65 feet.

4

5

6

7

8

9

10

11

12

13

14

15

16

17

18

19

20

21

b. In an IDR/C zone, a continuous setback of 6 feet is required at street 2 level from the green street lot line. For a structure exceeding 85 feet in height, a continuous 3 upper-level setback of 16 feet is required from the green street lot line for all portions of the

2. For a structure exceeding 85 feet in height excluding rooftop features, a continuous upper-level setback of 15 feet is required from each side lot line that is not a street or alley lot line for all portions of the structure above a height of 65 feet.

E. ((Façade)) Facade modulation((-))

- 1. For structures ((150)) 170 feet or less in height excluding rooftop features, modulation is required for the portion of a street-facing facade above 65 feet in height and located less than 15 feet from street lot lines. No modulation is required for portions of a ((façade)) facade set back 15 feet or more from street lot lines.
- 2. For structures exceeding ((150)) 170 feet in height, modulation is required for the portion of a street-facing facade in non-residential use between 65 feet and 125 feet in height and located less than 15 feet from street lot lines. No modulation is required for portions of a ((façade)) facade set back 15 feet or more from street lot lines.
- 3. For portions of structures subject to the modulation requirements of this subsection 23.49.242.E, the maximum length of a street-facing ((façade)) facade without modulation is prescribed in Table D for 23.49.242. For purposes of this subsection 23.49.242.E, length is measured parallel to each street lot line and includes projections from the street-facing ((façade)) facade, such as balconies.

22 ((Table D for 23.49.242: Façade Modulation))

Table D for 23.49.242 Facade modulation Height of portion of structure Maximum length of un-modulated facade if less than 15	
	feet from street lot line
65 feet in height or less	No limit
Greater than 65 feet up to 125 feet	155 feet
Greater than 125 <u>feet</u> up to $((150))$ <u>170</u> feet ¹	125 feet
Footnote to Table D for 23.49.24. Applies only to structures ((150))	-

4. Any portion of a facade subject to modulation under subsection 23.49.242.E.1 or ((2)) 23.49.242.E.2 that exceeds the maximum length of ((façade)) facade prescribed in Table

D for 23.49.242 must include a portion set back a minimum depth of 15 feet from street lot lines

for a minimum length of 30 feet.

F. Maximum ((Width)) width. For any story predominantly in residential use above 85 feet in height in a structure that exceeds ((150)) 170 feet in height not including rooftop features, the maximum width along the general north/south axis of a lot (parallel to the ((avenues)) Avenues) is 100 feet. The projection of unenclosed decks and balconies, and architectural features such as cornices, is disregarded in calculating maximum width.

Section 16Section 15. Table A for 23.58B.040.A of the Seattle Municipal Code, which section was last amended by Ordinance 125291, is amended as follows:

23.58B.040 Mitigation of impacts - payment option

Table A for 23.58B.040 Payment calculation amounts: In Downtown, SM-SLU, and SM-U zones

Zone	Payment calculation amount per square foot
DH1/45	Not applicable
DH2/55	Not applicable
DH2/75	\$15.00
DH2/85	Not applicable
DMC 75	\$8.25
DMC 95	\$8.00
DMC 85/((65-150)) 75-170	((\$11.75)) \$8.00
DMC 145	\$10.00
DMC 170	\$8.00
DMC 240/290-440	\$10.00
DMC 340/290-440	\$12.50
DOC1 U/450-U	\$14.75
DOC2 500/300-550	\$14.25
DRC 85-170	\$13.50
DMR/C ((65/65-85)) <u>75/75-95</u>	((\$9.75)) <u>\$8.00</u>
DMR/C ((65/65-150)) <u>75/75-170</u>	((\$9.75)) <u>\$8.00</u>
DMR/C 95/75	\$17.50
DMR/C 145/75	\$17.50
DMR/C 280/125	\$14.25
DMR/R 95/65	\$14.00
DMR/R 145/65	\$16.00
DMR/R 280/65	\$16.00
<u>IDM-65-150</u>	Not applicable
<u>IDM-75-85</u>	Not applicable
((All)) IDM <u>85/85-170</u> ((zones))	\$8.00
<u>IDM 165/85-170</u>	<u>\$20.75</u>
IDR ((4 5/125-240)) <u>45/125-270</u>	((\$10.00)) <u>\$8.00</u>
IDR ((150)) <u>170</u>	((\$10.00)) <u>\$8.00</u>
IDR/C ((125/150-240)) <u>125/150-270</u>	((\$8.00)) <u>\$20.75</u>
PMM-85	Not applicable
All PSM zones	Not applicable
SM-SLU 100/65-145	\$8.00
SM-SLU 85/65-160	Not applicable
SM-SLU 85-280	\$8.00
SM-SLU 175/85-280	\$11.25
SM-SLU 240/125-440	\$10.00
SM-SLU/R 65/95	\$8.25
SM-SLU 100/95	\$8.00

Table A for 23.58B.040
Payment calculation amounts:
In Downtown, SM-SLU, and SM-U zones

Zone	Payment calculation amount per square foot
SM-SLU 145	\$9.25
SM-U 85	\$7.00
SM-U/R 75-240	\$20.00
SM-U 75-240	\$20.00
SM-U 95-320	\$20.00

* * *

Section 17Section 16. Table A for 23.58B.050 of the Seattle Municipal Code, which

section was last amended by Ordinance 125291, is amended as follows:

23.58B.050 Mitigation of impacts – performance option

* * *

1

2

3

4

Table A for 23.58B.050	
Performance calculation amounts:	
In Downtown, SM-SLU, and SM-U zones	
Zone	Performance calculation amount per square foot
DH1/45	Not applicable
DH2/55	Not applicable
DH2/75	9.1%
DH2/85	Not applicable
DMC 75	5.0%
DMC 95	5.0%
DMC 85/((65-150)) <u>75-170</u>	((7.1%)) <u>5.0%</u>
DMC 145	6.1%
DMC 170	5.0%
DMC 240/290-440	6.1%
DMC 340/290-440	7.6%
DOC1 U/450-U	8.9%
DOC2 500/300-550	8.6%
DRC 85-170	8.2%
DMR/C ((65/65-85)) <u>75/75-95</u>	((5.9%)) <u>5.0%</u>
DMR/C ((65/65-150)) <u>75/75-170</u>	((5.9%)) <u>5.0%</u>
DMR/C 95/75	10.6%
DMR/C 145/75	10.6%

Table A for 23.58B.050		
Performance calculation amounts:		
In Downtown, SM-SLU, and SM-U zones		
Zone	Performance calculation amount per square foot	
DMR/C 280/125	8.7%	
DMR/R 95/65	8.5%	
DMR/R 145/65	9.7%	
DMR/R 280/65	9.7%	
<u>IDM-65-150</u>	Not applicable	
<u>IDM-75-85</u>	Not applicable	
((All)) IDM <u>85/85-170</u> ((zones))	5.0%	
IDM 165/85-170	7.0%	
IDR ((4 5/125-240)) <u>45/125-270</u>	((6.1%)) <u>5.0%</u>	
IDR ((150)) <u>170</u>	((6.1%)) <u>5.0%</u>	
IDR/C ((125/150-240)) <u>125/150-270</u>	((5.0%)) 7.0%	
PMM-85	Not applicable	
All PSM zones	Not applicable	
SM-SLU 100/65-145	5.0%	
SM-SLU 85/65-160	Not applicable	
SM-SLU 85-280	5.0%	
SM-SLU 175/85-280	6.8%	
SM-SLU 240/125-440	6.1%	
SM-SLU/R 65/95	5.0%	
SM-SLU 100/95	5.0%	
SM-SLU 145	5.6%	
SM-U 85	5.0%	
SM-U/R 75-240	9.0%	
SM-U 75-240	9.0%	
SM-U 95-320	9.0%	

Section 18 Section 17. Subsection 23.58C.035.B of the Seattle Municipal Code, which

section was last amended by Ordinance 125291, is amended as follows:

23.58C.035 Modification of payment and performance amounts

* * *

B. Inability to use certain capacity

1

2

3

4

5

6

1. In a SM-U 75-240 or SM-U 95-320 zone, the performance calculation amount according to Table B for 23.58C.050 shall be reduced to six percent and the payment calculation amount according to Table B for 23.58C.040 shall be reduced such that it is equal to the amount that applies in SM-U 85 if the applicant demonstrates that the site does not meet the minimum lot size required for a highrise structure according to subsection 23.48.615.A.2, or that one or more specific requirements of Sections 23.48.635, 23.48.645, and 23.48.646 would prevent a highrise development from being able to achieve an average highrise floor area of at least 7,500 square feet for stories subject to the highrise floor area limit according to ((subsection)) Section 23.48.645. For purposes of this subsection 23.58C.035.B.1, the following shall apply:

a. Financial feasibility shall not be considered in determining whether a threshold could be achieved.

- b. Recommendations by a Design Review Board shall not be considered requirements of Title 23.
- 2. In Downtown and SM-SLU zones listed in Table A for 23.58C.035, the payment calculation amount according to Table A for 23.58C.040 and the performance calculation amount according to Table A for 23.58C.050 shall be reduced if all of the conditions of subsections 23.58C.035.B.2.a and 23.58C.035.B.2.b are met. The amount of the reduction shall be as identified in subsections 23.58C.035.B.2.c and 23.58C.035.B.2.d.
- a. If the development is located in a DOC1 zone, the development has a lot size of at least 16,000 square feet.
- b. The applicant demonstrates that one or more specific requirements of Title 23 directly prohibit the development from being able to achieve the maximum size threshold or the secondary size threshold according to Table A for 23.58C.035 for the zone in

which the development is located. For purposes of this subsection 23.58C.035.B.2, the following shall apply:

- 1) Financial feasibility shall not be considered in determining whether a threshold could be achieved.
- 2) Recommendations by a Design Review Board shall not be considered requirements of Title 23.
- 3) The development shall be considered able to achieve the secondary or maximum size threshold according to Table A for 23.58C.035 if any portion of the development to which this Chapter 23.58C applies containing occupiable space could achieve that size threshold, excluding rooftop features.
- c. If the project cannot achieve the secondary size threshold for the applicable development standard in Table A for 23.58C.035, the payment calculation amount according to Table A for 23.58C.040 and the performance calculation amount according to Table A for 23.58C.050 shall be reduced by the maximum reduction percentage according to Table A for 23.58C.035.
- d. If the project can achieve the secondary size threshold, but cannot achieve the maximum size threshold for the applicable development standard in Table A for 23.58C.035, the payment calculation amount according to Table A for 23.58C.040 and the performance calculation amount according to Table A for 23.58C.050 shall be reduced by a percentage equal to the maximum reduction percentage in Table A for 23.58C.035 multiplied by the difference of the maximum size threshold minus the size that could be achieved under requirements of Title 23 and divided by the difference of the maximum size threshold minus the

- 1 secondary size threshold, provided that the total reduction shall never be more than the
- 2 maximum reduction percentage.

Table A for 23.58C.035 Thresholds for modification due to inability to use certain capacity

Zone	Development standard	Secondary size threshold	Maximum size threshold	Maximum reduction
DH2/75	Height	65 feet	75 feet	25%
DMC 75	Height	65 feet	75 feet	25%
DMC 85/75-170	Height	<u>150 feet</u>	<u>170 feet</u>	10%
DMC 95	Height	85 feet	95 feet	25%
DMC 145	Height	125 feet	145 feet	25%
DMC 170	Height	160 feet	170 feet	25%
DMC 240/290-440	Height	400 feet ¹	440 feet ¹	10%
DMC 340/290-440	Height	400 feet ¹	440 feet ¹	10%
DMR/C 75/75-95	<u>Height</u>	85 feet	95 feet	<u>10%</u>
DMR/C 75/75-170	<u>Height</u>	<u>150 feet</u>	<u>170 feet</u>	10%
DMR/C 95/75	Height	85 feet	95 feet	25%
DMR/C 145/75	Height	125 feet	145 feet	25%
DMR/C 280/125	Height	240 feet	280 feet	25%
DMR/R 95/65	Height	85 feet	95 feet	25%
DMR/R 145/65	Height	125 feet	145 feet	25%
DMR/R 280/65	Height	240 feet	280 feet	25%
DOC1 U/450-U	Average tower floor plate for floors above 160 feet in height	13,800 square feet	14,300 square feet	10%
DOC2 500/300-550	Height	500 feet	550 feet	10%
DRC 85-170	Height	150 feet	170 feet	25%
<u>IDM 85/85-170</u>	Height	<u>150 feet</u>	<u>170 feet</u>	10%
<u>IDM 165/85-170</u>	Height	<u>150 feet</u>	<u>170 feet</u>	<u>10%</u>
IDR 45/125-270	<u>Height</u>	<u>240 feet</u>	<u>270 feet</u>	<u>10%</u>

Table A for 23.58C.035 Thresholds for modification due to inability to use certain capacity

Zone	Development standard	Secondary size threshold	Maximum size threshold	Maximum reduction
<u>IDR 170</u>	<u>Height</u>	<u>150 feet</u>	<u>170 feet</u>	<u>25%</u>
IDR/C 125/150-270	<u>Height</u>	<u>240 feet</u>	270 feet	10%
SM-SLU 85-280	Height	240 feet((⁴))	280 feet((⁴))	10%
SM-SLU 100/65-145	Height	125 feet((⁵))	145 feet((⁵))	10%
SM-SLU 100/95	Height	85 feet	95 feet	10%
SM-SLU 145	Height	125 feet	145 feet	10%
SM-SLU 175/85-280	Height	240 feet($\binom{2}{1}$)	280 feet((2)) $_{4}$	10%
SM-SLU 240/125-440	Height	400 feet((³)) 5	440 feet((³)) 5	10%
SM-SLU/R 65/95	Height	85 feet	95 feet	25%

OPCD MHA Chinatown-ID Implementation ORD D4D5				
Table A for 23.58C.035 Thresholds for modification due to inability to use certain capacity				
Zone Zone	Development standard	Secondary size threshold	Maximum size threshold	Maximum reduction
threshold shall be 16 ((² —If the developme Map A for 23.48.225 threshold shall be 95 Flight Corridor as sh	for 23.58C.035 meets the standards of sub feet and the maximum siz nt is located in the South L f, the secondary size thresh feet. If the development is own on Map A for 23.48.2 econdary size threshold sha	ze threshold shall ake Union Seapo old shall be 85 fe located outside the 25 and meets the	be 170 feet. rt Flight Corride et and the maxi he South Lake U standards of sul	or as shown on mum size Union Seaport Osection

³—If the development meets the standards of subsection 23.48.231.C.1, the secondary size threshold shall be 125 feet and the maximum size threshold shall be 135 feet.

Section 19Section 18. Table A for 23.58C.040 of the Seattle Municipal Code, which

section was last amended by the ordinance introduced as Council Bill 118982Ordinance 125291,

is amended as follows:

23.58C.040 Affordable housing – payment option

* * * 6

7

1

2

3

4

⁴ If the development meets the standards of subsection 23.48.231.B.1, the secondary size threshold shall be 85 feet and the maximum size threshold shall be 95 feet.

⁵ If the development meets the standards of subsection 23.48.231.D.1, the secondary size threshold shall be 65 feet and the maximum size threshold shall be 75 feet.))

 $[\]frac{2}{3}$ If the development meets the standards of subsection 23.48.231.B.1, the secondary size threshold shall be 85 feet and the maximum size threshold shall be 95 feet.

 $[\]frac{3}{2}$ If the development meets the standards of subsection 23.48.231.D.1, the secondary size threshold shall be 65 feet and the maximum size threshold shall be 75 feet.

⁴ If the development is located in the South Lake Union Seaport Flight Corridor as shown on Map A for 23.48.225, the secondary size threshold shall be 85 feet and the maximum size threshold shall be 95 feet. If the development is located outside the South Lake Union Seaport Flight Corridor as shown on Map A for 23.48.225 and meets the standards of subsection 23.48.231.B.1, the secondary size threshold shall be 85 feet and the maximum size threshold shall be 95 feet.

⁵ If the development meets the standards of subsection 23.48.231.C.1, the secondary size threshold shall be 125 feet and the maximum size threshold shall be 135 feet.

Table A for 23.58C.040		
Payment calculation amounts:		
In Downtown, SM-SLU, and SM		
Zone	Payment calculation amount per square foot	
DH1/45	Not Applicable	
DH2/55	Not Applicable	
DH2/75	\$12.75	
DH2/85	Not Applicable	
DMC 75	\$12.75	
DMC 85/((65-150)) <u>75-170</u>	((Not Applicable)) <u>\$20.75</u>	
DMC 95	\$12.75	
DMC 145	\$13.00	
DMC 170	\$5.50	
DMC 240/290-440	\$8.25	
DMC 340/290-440	\$8.25	
DMR/C ((65/65-85)) <u>75/75-95</u>	((Not Applicable)) <u>\$20.75</u>	
DMR/C ((65/65-150)) <u>75/75-170</u>	((Not Applicable)) \$20.75	
DMR/C 95/75	\$12.75	
DMR/C 145/75	\$11.75	
DMR/C 280/125	\$13.00	
DMR/R 95/65	\$12.75	
DMR/R 145/65	\$11.75	
DMR/R 280/65	\$13.00	
DOC1 U/450-U	\$12.00	
DOC2 500/300-550	\$10.25	
DRC 85-170	\$10.00	
((All)) IDM <u>-65-150</u> ((zones))	Not Applicable	
<u>IDM-75-85</u>	Not Applicable	
<u>IDM 85/85-170</u>	<u>\$20.75</u>	
<u>IDM 165/85-170</u>	<u>\$20.75</u>	
All IDR and IDR/C zones	((Not Applicable)) <u>\$20.75</u>	
PMM-85	Not Applicable	
All PSM zones	Not Applicable	
SM-SLU 85/65-160	Not Applicable	
SM-SLU 85-280	\$10.00	
SM-SLU 100/95	\$7.50	
SM-SLU 100/65-145	\$7.75	
SM-SLU 145	\$7.75	
SM-SLU 175/85-280	\$10.00	
SM-SLU 240/125-440	\$10.00	
SM-SLU/R 65/95	\$12.75	
SM-U 85	\$13.25	

3

4

2 ***

Section 20 Section 19. Table A for 23.58C.050 of the Seattle Municipal Code, which

section was last amended by the ordinance introduced as Council Bill 118982 Ordinance 125291,

5 is amended as follows:

Zone

23.58C.050 Affordable housing – performance option

7

6

* * *

Percentage set-aside per total number of units to be

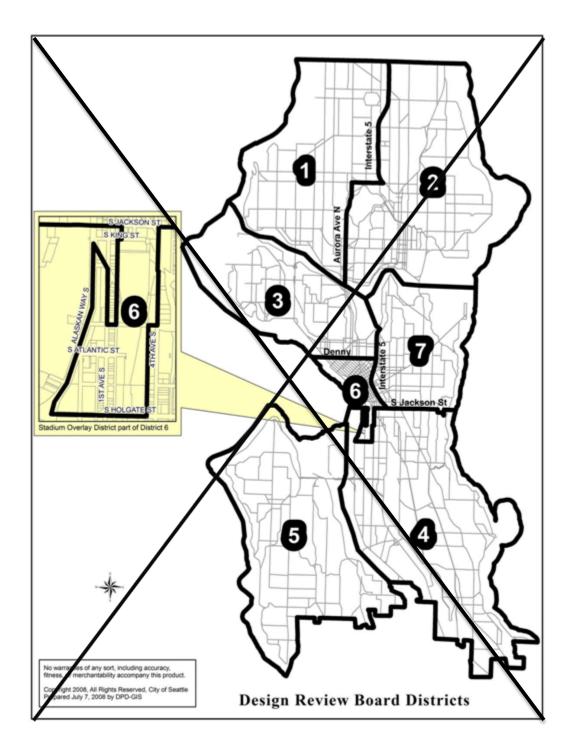
Table A for 23.58C.050 Performance calculation amounts: In Downtown, SM-SLU, and SM-U <u>85</u> zones

developed in each structure DH1/45 Not Applicable DH2/55 Not Applicable DH2/75 5.0% DH2/85 Not Applicable **DMC 75** 5.0% DMC 85/((65-150)) 75-170 ((Not Applicable)) 7.0% **DMC** 95 5.0% **DMC 145** 5.1% DMC 170 2.1% DMC 240/290-440 3.2% DMC 340/290-440 3.2% DMD/C ((65/65 95)) 75/75 05

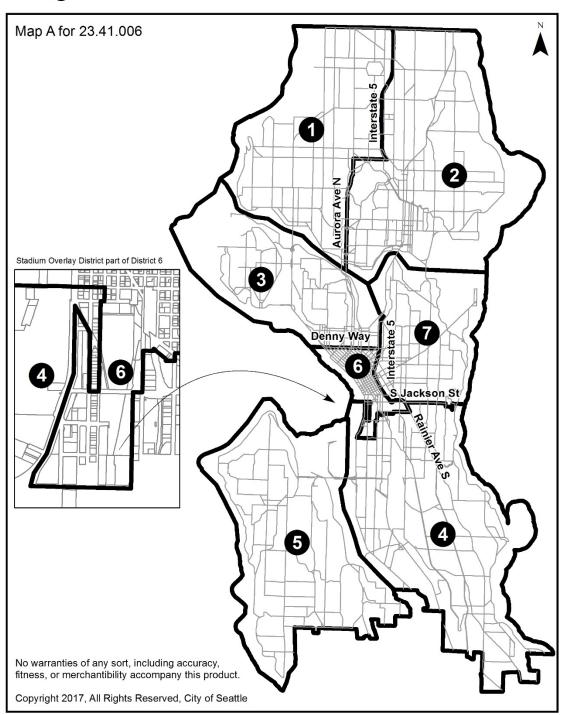
DMR/C ((65/65-85)) <u>75/75-95</u>	((Not Applicable)) <u>7.0%</u>
DMR/C ((65/65-150)) <u>75/75-170</u>	((Not Applicable)) 7.0%
DMR/C 95/75	5.0%
DMR/C 145/75	4.6%
DMR/C 280/125	5.1%
DMR/R 95/65	5.0%
DMR/R 145/65	4.6%
DMR/R 280/65	5.1%
DOC1 U/450-U	4.7%
DOC2 500/300-550	4.0%
DRC 85-170	3.9%
((All)) IDM <u>-65-150</u> ((zones))	Not Applicable
<u>IDM-75-85</u>	Not Applicable
<u>IDIVI-73-03</u>	Not Applicable

Table A for 23.58C.050		
Performance calculation amounts:		
In Downtown, SM-SLU, and SM-U <u>85</u> zones		
Zone	Percentage set-aside per total number of units to be	
Zone	developed in each structure	
<u>IDM 85/85-170</u>	<u>7.0%</u>	
<u>IDM 165/85-170</u>	<u>7.0%</u>	
All IDR and IDR/C zones	((Not Applicable)) 7.0%	
PMM-85	Not Applicable	
All PSM zones	Not Applicable	
SM-SLU 85/65-160	Not Applicable	
SM-SLU 85-280	3.9%	
SM-SLU 100/95	2.9%	
SM-SLU 100/65-145	3.0%	
SM-SLU 145	3.0%	
SM-SLU 175/85-280	3.9%	
SM-SLU 240/125-440	3.9%	
SM-SLU/R 65/95	5.0%	
SM-U 85	6.0%	

amended by Ordinance 123046, is amended as follows:



Design Review Board Districts



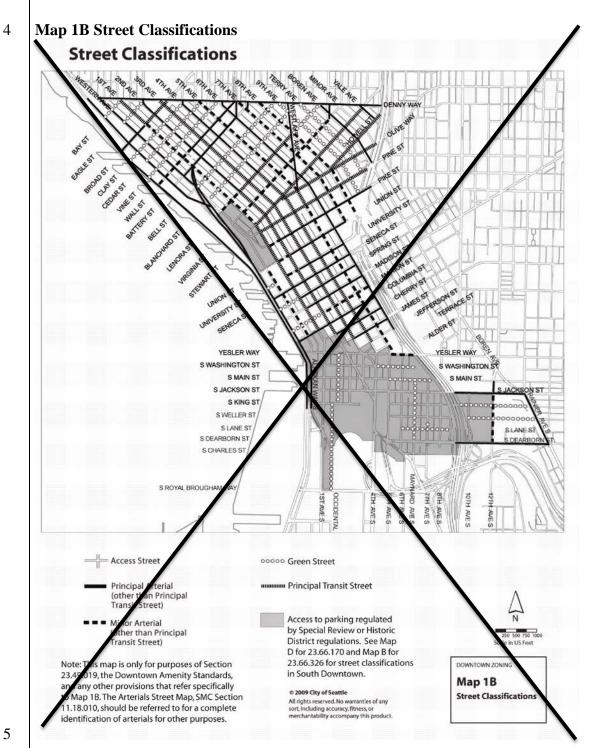
1

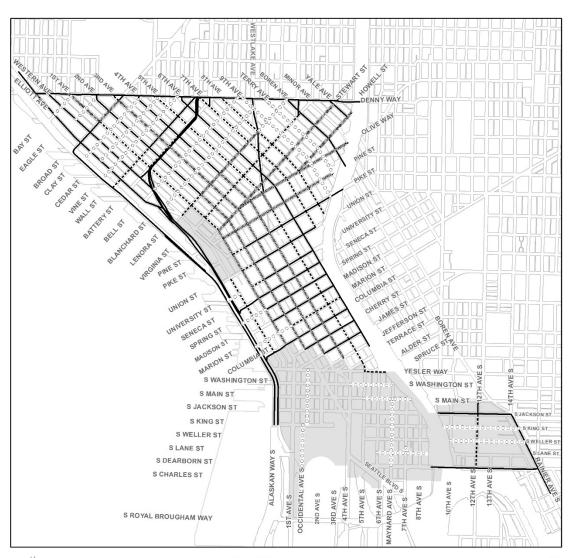
3

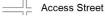
Section 22. Section 21 Map 1B and Map 1C for Section 23.49 of the Seattle Municipal

Code, last amended by Ordinance 123589, and Map 1F, Map 1G, and Map 1H for Section 23.49

of the Seattle Municipal Code, last amended by Ordinance 124680, are amended as follows:







Principal Arterial (other than Principal Transit Street)

Minor Arterial
other than Principal
Transit Street)

Note: This map is only for purposes of Section 23.49.019, the Downtown Amenity Standards, and any other provisions that refer specifically to Map 1B. The Arterials Street Map, SMC Section 11.18.010, should be referred to for a complete identification of arterials for other purposes.

OOO Green Street

IIIIIIIIII Principal Transit Street

Acces to parking regulated by Special Review or Historic District regulations. See Map D for 23.66.170 and Map B for 23.66.326 for street classifications in South Downtown.

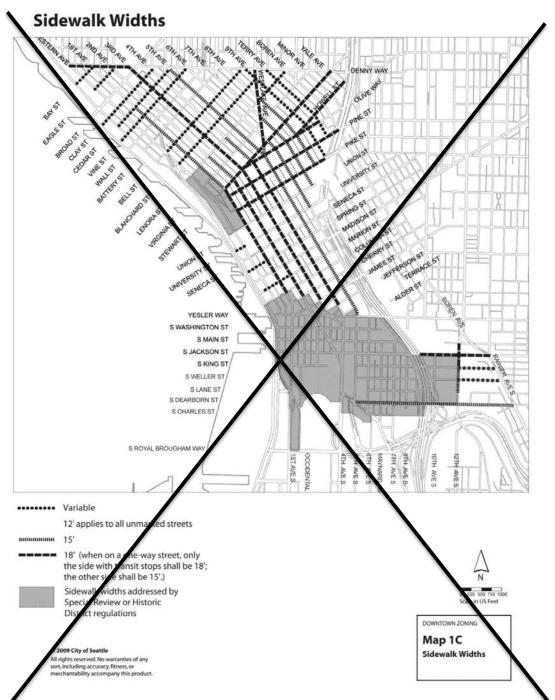
No warranties of any sort, including accuracy, fitness, or merchantability accompany this product.
Copyright 2017, All Rights Reserved, City of Seattle

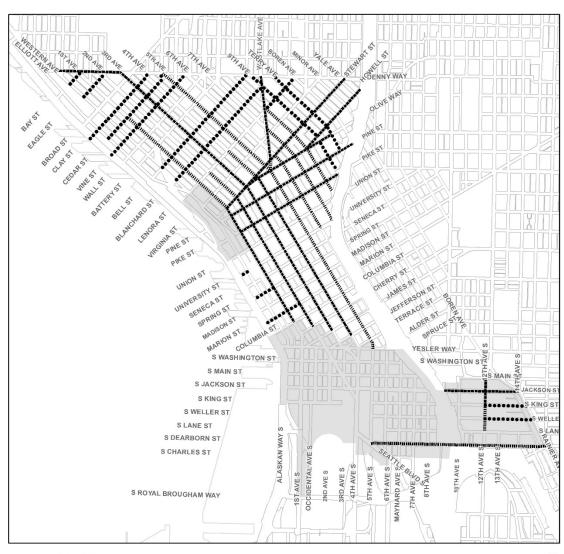
0 0.25 0.5 Miles Downtown zoning

Map 1B
Street Classifications

Map 1C Sidewalk Widths

1







12' applies to all unmarked streets

IIIIII 15'

18' (when on a one-way street, only the side with the transit stops shall be 18'; the other side shall be 15'.)

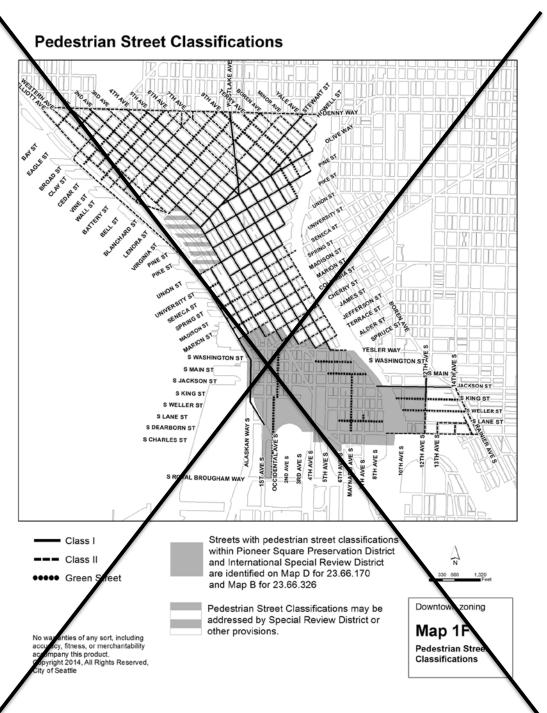
Sidewalk widths addressed by Special Review or Historic District regulations No warranties of any sort, including accuracy, fitness, or merchantability accompany this product.
Copyright 2017, All Rights Reserved, City of Seattle

0 0.25 0.5
Miles

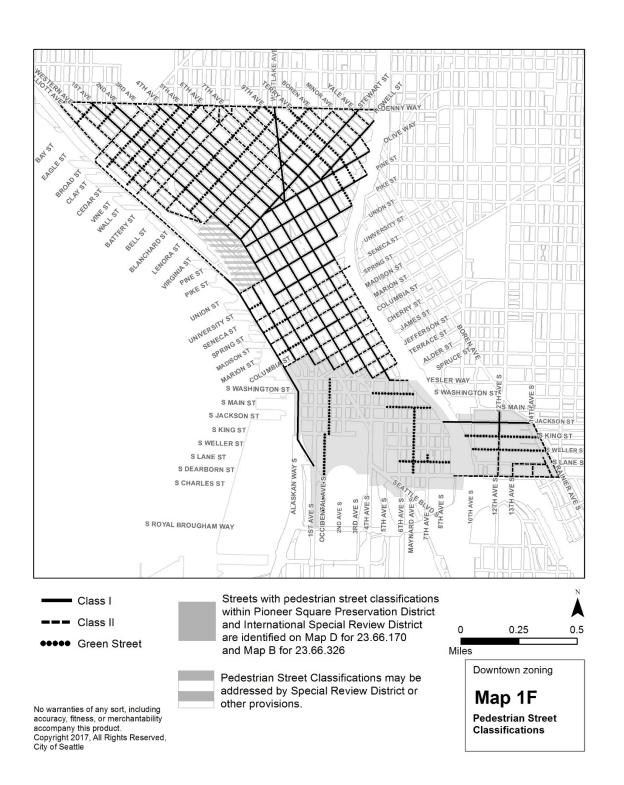
Downtown zoning

Map 1C Sidewalk Widths

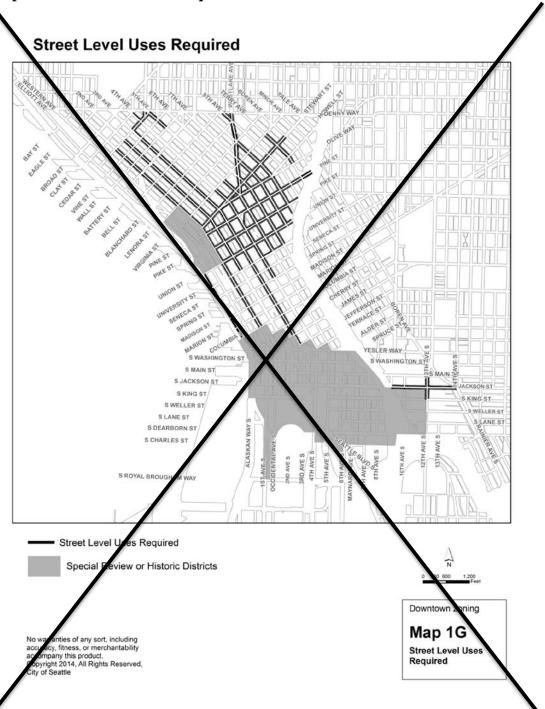
Map 1F: Pedestrian Street Classifications



2

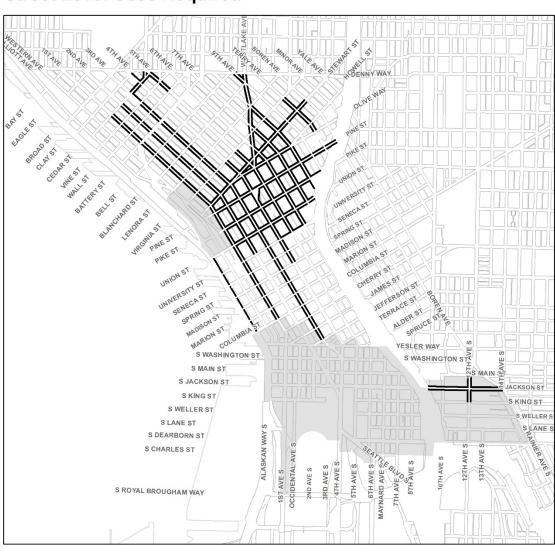



Map 1G: Street Level Uses Required

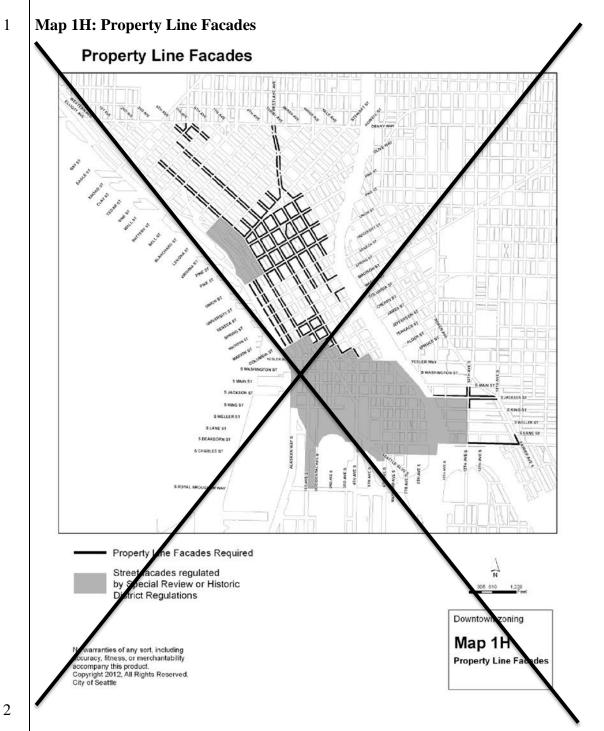


2

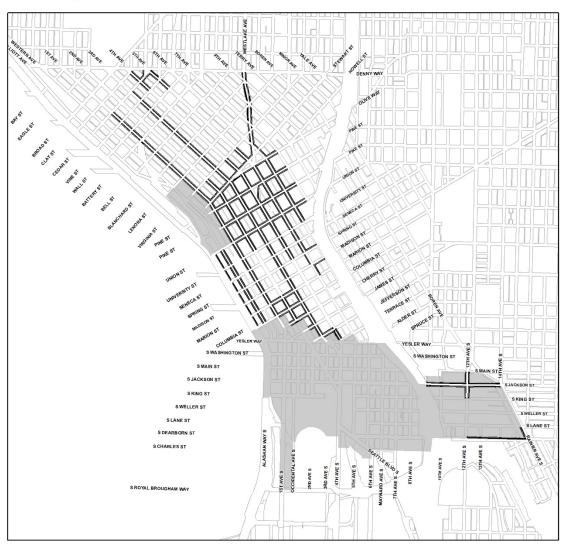
Street Level Uses Required



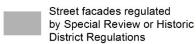





Property Line Facades



Property Line Facades Required

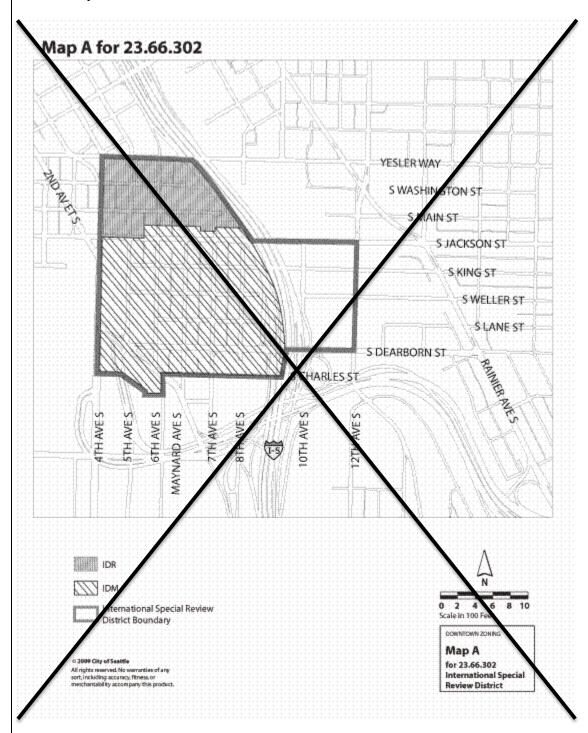


No warranties of any sort, including accuracy, fitness, or merchantability accompany this product. Copyright 2017, All Rights Reserved, City of Seattle

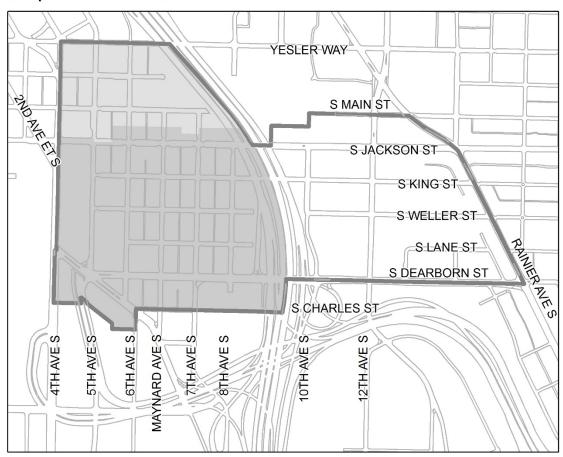


Section 23 Section 22. Map A for Section 23.66.302 of the Seattle Municipal Code, last

amended by Ordinance 123589, is amended as follows:



Map A for 23.66.302





copyright 2017 City of Seattle All rights reserved. No warranties of any sort, including accuracy, fitness, or merchantability accompany this product.



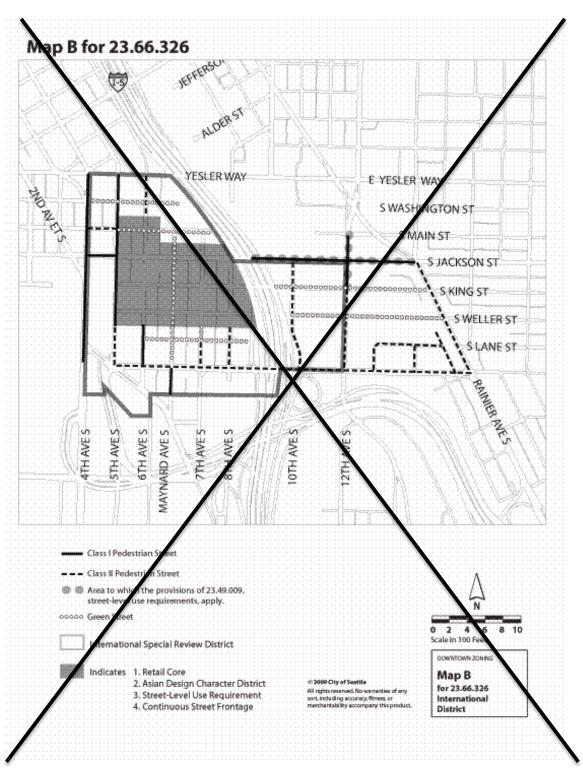
DOWNTOWN ZONING

Map A

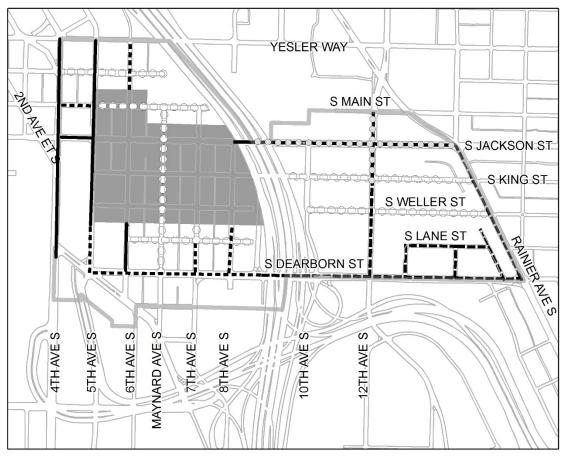
for 23.66.302 International Special Review District

Section 24. Section 23. Map B for Section 23.66.326 of the Seattle Municipal Code, last

amended by Ordinance 123589, is amended as follows:



Map B for 23.66.326




- OOOO Green Street
- Area to which the provisions of 23.49.009, street-level use requirements, apply.
- Class I Pedestrian Street
- --- Class II Pedestrian Street
- International Special Review District Boundary



- Indicates 1. Retail Core
 - 2. Asian Design Character District
 - 3. Street-Level Use Requirement
 - 4. Continuous Street Frontage

copyright 2017 City of Seattle All rights reserved. No warranties of any sort, including accuracy, fitness, or merchantability accompany this product.



DOWNTOWN ZONING

Map B

for 23.66.326 International Special Review District

Template last revised December 1, 2016

Brennon Staley/Dennis Meier/Eric McConaghy/Lish Whitson OPCD MHA Chinatown-ID Implementation ORD D4D5

- 1 Exhibits:
- 2 Exhibit A Chinatown International District Rezone Map
- 3 Exhibit B Findings of Fact

FINDINGS OF FACT

- 1. In November, 2015, by Ordinance 124895, the Council adopted SMC Chapter 23.58B.
- 2. In August, 2016, by Ordinance 125108, the Council adopted SMC Chapter 23.58C.
- 3. Through this ordinance, the Council is rezoning portions of Chinatown-International District within the Downtown Urban Center and is implementing Chapter 23.58B and Chapter 23.58C in the areas being rezoned (the "Rezone Area").
- 4. The findings of fact adopted by Section 1 of Ordinance 124895 and by Section 1 of Ordinance 125108 are incorporated herein by reference.
- 5. In addition to the findings referenced in paragraph 4, the Council makes the following findings of fact related to the implementation of Chapter 23.58C, also known as Mandatory Housing Affordability for Residential Development (MHA-R), in the Rezone Area.
- 6. In addition to the reports referenced in the findings referenced in paragraph 4, the City commissioned various additional reports, including:
 - a. Seattle Residential Affordable Housing Impact and Mitigation Study, David Paul Rosen & Associates, December 16, 2016.
 - b. Community Attributes, Inc., Technical Memorandum Re: Economic Analysis of MHA, November 29, 2016; Community Attributes, Inc., Supplemental Economic Analysis of MHA, July 14, 2017.
- 7. By applying MHA-R in the Rezone Area pursuant to this ordinance, the Council is implementing an affordable housing incentive program under RCW 36.70A.540.
- 8. The Rezone Area is an area where increased residential development will assist in achieving local growth management and housing policies. There is a need for increased residential development in the Rezone Area. The City's comprehensive planning efforts identify the Downtown Urban Center as a top priority area for job and housing growth. Increased residential development is essential to enhancing a vibrant urban center, to increasing housing choices and housing affordability, and to creating transit-oriented development all as called for by the City's planning policies. Moreover, the City's Comprehensive Plan strongly supports addressing the compelling and increasing need for affordable housing in Downtown through a program under RCW 36.70A.540.
- 9. This ordinance provides substantially increased residential development capacity in the Rezone Area.
- 10. The increased residential development capacity provided within the Rezone Area can be achieved, subject to consideration of other regulatory controls on development. Staff found no development standards that could preclude the additional development capacity from being achieved under existing regulations. However, to address potential unanticipated scenarios where the additional capacity could not be achieved, the ordinance includes a provision by which payment and performance amounts under the

MHA-R program would be modestly reduced if a development could not achieve certain size thresholds.

- 11. RCW 36.70A.540 provides that affordable housing incentive programs may allow a payment of money or property in lieu of low-income housing units if the jurisdiction determines that the payment achieves a result equal to or better than providing the affordable housing on-site, as long as the payment does not exceed the approximate cost of developing the same number and quality of housing units that would otherwise be developed. Based on a comprehensive analysis performed by staff, the Council determines that the foregoing standards are met by this ordinance. The staff analysis, contained in Appendix C to the Director's Report, is hereby incorporated by reference.
- 12. New market-rate housing is generally not affordable to lower-income households. At the same time, new market-rate housing creates an increased need for affordable housing to house lower-income workers who provide the goods and services purchased by residents of new market-rate housing. MHA-R requirements imposed on residential developments in the Rezone Area mitigate impacts of those developments in creating a need for affordable housing.
- 13. Implementation of MHA-R in the Rezone Area is reasonably related to the public harms identified in the findings adopted by Section 1 of Ordinance 125108 and to the City's legitimate public goals to fulfill its planning obligations under State law and to ensure access to affordable housing for all communities and households in Seattle, utilizing the tool of RCW 36.70A.540 provided by the Washington State Legislature.