

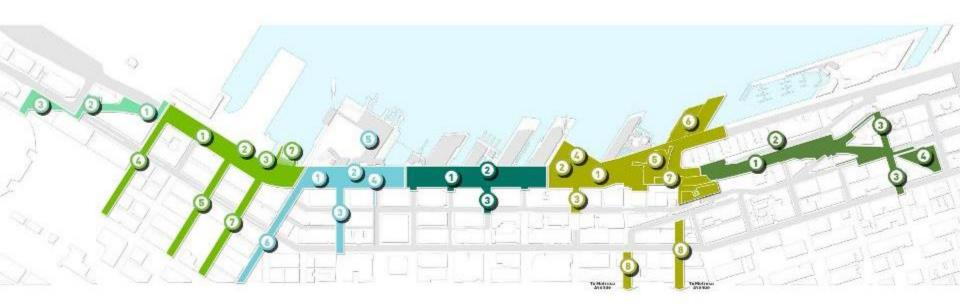
2018 WORKPLAN OFFICE OF THE WATERFRONT February 7, 2018

CIVIC DEVELOPMENT, PUBLIC ASSETS AND NATIVE COMMUNITIES COMMITTEE



WATERFRONT SEATTLE PROGRAM





RAILROAD WAY	PIONEER SQUARE	TRANSIT HUB	HISTORIC PIERS	CENTRAL PUBLIC SPACE	BELLTOWN
WATERFRONT	1 ALASKAN WAY	(1) ALASKAN WAY	1 ALASKAN WAY	1 ELLIOTT WAY	1 ELLIOTT WAY
 PIONEER SQUARE STADIUMS 	WATERFRONT PROMENADE	WATERFRONT PROMENADE	IENADE PROMENADE MBIA ST. 3 SENECA ST.	(2) WATERFRONT PROMENADE	2 LENORA ST. PED BRIDGE RETROFIT
	-	 COLUMBIA ST. MARION ST. PEDESTRIAN BRIDGE COLMAN DOCK TERMINAL REPLACEMENT 		(3) UNION ST.	3 BELL ST.
	3 WASHINGTON ST. BOAT LANDING			WATERFRONT PARK REBUILD	O PORTAL PARK
	6 5. KING ST,			5 OCEAN PAVILION	•
	5 S. MAIN ST.			O PIERS 62/63 PHASE 1 REBUILD	
	6 S. WASHINGTON ST.			O OVERLOOK WALK	
		() YESLER WAY		PIKE/PINE STS.	Sob ft.


PROGRESS IN 2017



- 90% design completed for Main Corridor; 100% design for SCL and SPU utility relocations
 - Achieved 17.7% WMBE subcontractor involvement (17.5% goal)
- Executed Final Funding Commitment with WSDOT: funds final design phase and construction (including risk)
- Contract award and construction start for Pier 62 Rebuild; contract award for early utility relocations (proceeding viaduct demolition)
- Concept design completed for Pike/Pine Streetscape; successful partnership with DSA, Capitol Hill, WSCC expansion
- Legislation completed to advance LID and philanthropic funding; advance operating partnerships with Friends
 - New small business incubator initiative, creating business opportunities on the new waterfront for low-income and communities of color

MARKETFRONT






PIER 62 REBUILD





HISTORIC PERGOLA RE-INSTALL





FRIENDS OF WATERFRONT SEATTLE

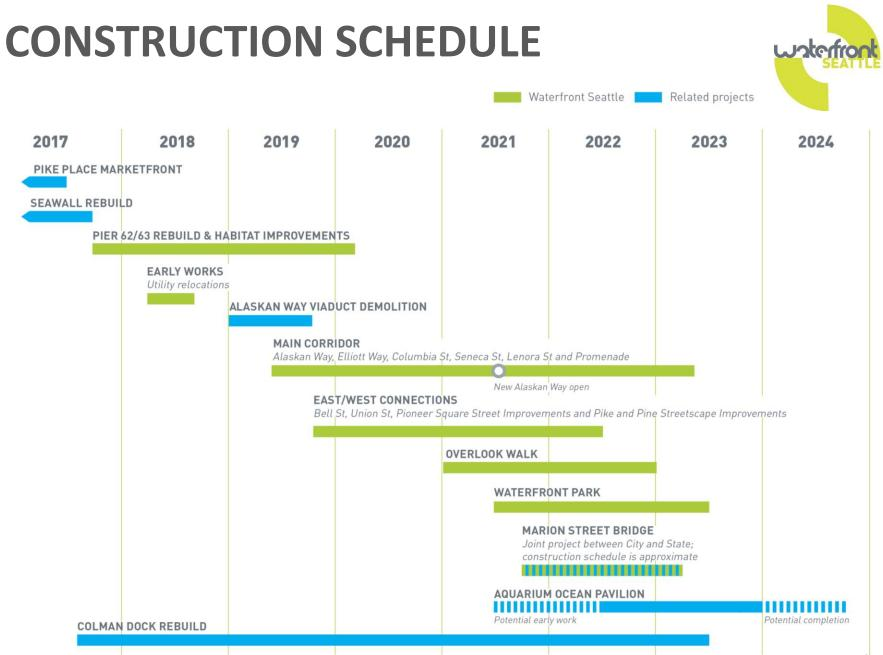




2018 LOOK AHEAD

- LID Formation Process at Council
 - Resolution of Intent to Form (May)
 - LID Formation Ordinance (October)
 - Final Assessment Roll (early 2019)
- Begin "early works" utility construction (March)
- Complete a MOU with Aquarium Society to advance design of Ocean Pavilion (April)
- Start concept designs for Pioneer Square Streets, Bell Street (May)
- Finish design and ROW acquisitions, prepare bid for "Main Corridor"
- Continue engagement with property owners on LID special benefit study (late March), hearings around LID (May – August)
- Operating Partnership Agreement with Friends, legislation to Council (August)

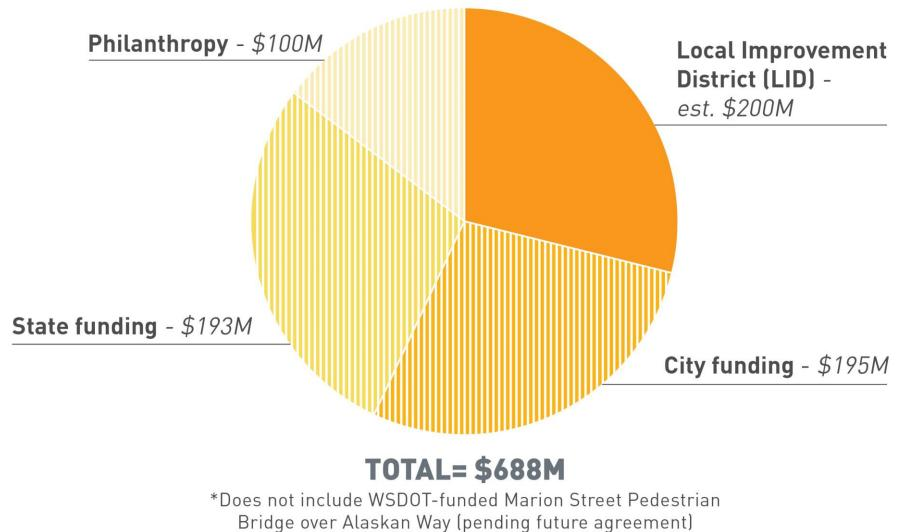




NOTE: Construction dates subject to change pending: A. completion dates of new SR-99 tunnel and demolition of the Alaskan Way Viaduct; B. ongoing construction sequencing evaluation and assumptions for all projects

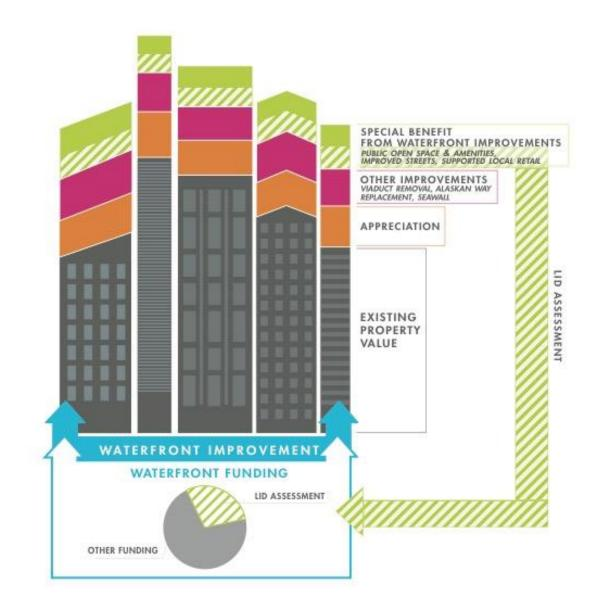
WATERFRONT SEATTLE FUNDING





LID "SPECIAL BENEFIT"





LID ANALYSIS AREAS





Feasibility Study - Estimated Special Benefit Ranges

B

Sector	Low	High
Study Area A	\$20,000,000	\$30,000,000
Study Area B	\$70,000,000	\$80,000,000
Study Area C	\$25,000,000	\$35,000,000
Study Area D	\$25,000,000	\$45,000,000
Study Area E	\$90,000,000	\$100,000,000
Residential Condominiums	\$70,000,000	\$130,000,000
Total Estimated Range:	\$300,000,000	\$420,000,000



SPECIAL BENEFIT STUDY AREA



