#	Address / Area Description	Amendment Description	Attachment #	Group # for
CB 119443: Amendments				
GROUP 4: INDIVIDUAL VOTES				
D5a	Amend the boundary of the Roosevelt Residential Urban Village related to the Ravenna- Cowen Park Historic District	This amendment amends Council Bill 119433 to amend the boundaries of the Roosevelt Residential Urban Village as shown in the Comprehensive Plan. Two maps are amended: a Map in the Neighborhood Plan section of the Comprehensive Plan showing the Roosevelt urban village and the Future Land Use Map (Land Use Figure 1). This version should be moved if the Select Committee adopts amendment 4-4a or 4-4b removing the Ravenna-Cowen Park Historic District from the Roosevelt Residential Urban Village.	Attachment 5	Group 4 - Consent Package CB 119443
D5b	Amend the boundary of the Roosevelt Residential Urban Village related to the block between 16th and 17th avenues NE south of NE 68th Street	This amendment amends Council Bill 119433 to amend the boundaries of the Roosevelt Residential Urban Village as shown in the Comprehensive Plan. Two maps are amended: a Map in the Neighborhood Plan section of the Comprehensive Plan showing the Roosevelt urban village and the Future Land Use Map (Land Use Figure 1). This version should be moved if the Select Committee adopts amendment amendment 4-19 to not include an area between 16th and 17th avenues NE south of NE 68th Street in the Roosevelt urban village.	Attachment 5	Group 4 - Consent Package CB 119443
D5c	Amend the boundary of the Roosevelt Residential Urban Village related to the Ravenna- Cowen Park Historic District and the block between 16th and 17th avenues NE south of NE 68th Street	This amendment amends Council Bill 119433 to amend the boundaries of the Roosevelt Residential Urban Village as shown in the Comprehensive Plan. Two maps are amended: a Map in the Neighborhood Plan section of the Comprehensive Plan showing the Roosevelt urban village and the Future Land Use Map (Land Use Figure 1). This version should be moved if the Select Committee adopts amendment 4-4a or 4-4b removing the Ravenna-Cowen Park Historic District from the Roosevelt Residential Urban Village and amendment 4-19 to not include an area between 16th and 17th avenues NE south of NE 68th Street in the Roosevelt urban village.	Attachment 5	Group 4 - Consent Package CB 119443

Amendment D5a: Amend the boundary of the Roosevelt Residential Urban Village related to the Ravenna-Cowen Park Historic District

Primary Sponsor: Councilmember Johnson

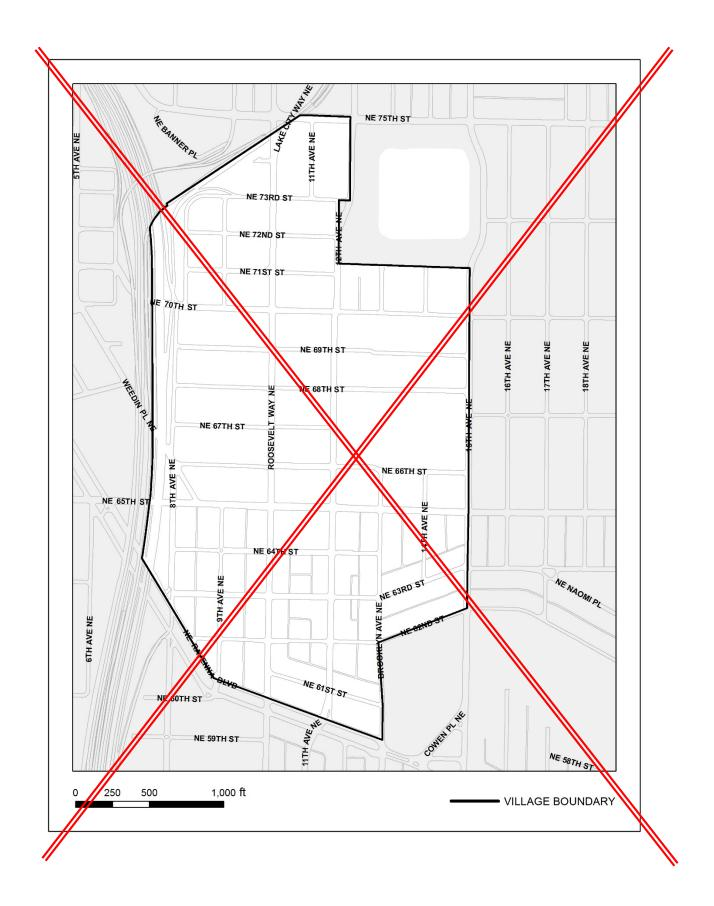
Background:

This amendment amends Council Bill 119443 to amend the boundaries of the Roosevelt Residential Urban Village as shown in the Comprehensive Plan. Two maps are amended: a Map in the Neighborhood Plan section of the Comprehensive Plan showing the Roosevelt urban village and the Future Land Use Map (Land Use Figure 1). This version should be moved if the Select Committee adopts amendment 4-4a or 4-4b removing the Ravenna-Cowen Park Historic District from the Roosevelt Residential Urban Village.

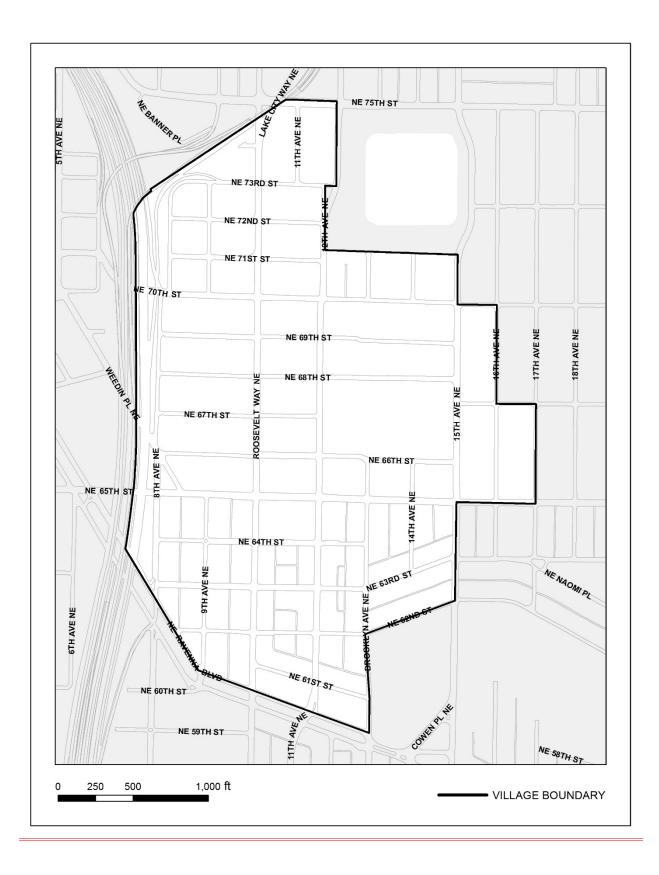
Note: Additional maps may need to be amended to reflect this change in the Comprehensive Plan and the Land Use Code. Those additional changes will be made at a future Council meeting, prior to the Council's final vote.

# Amendments

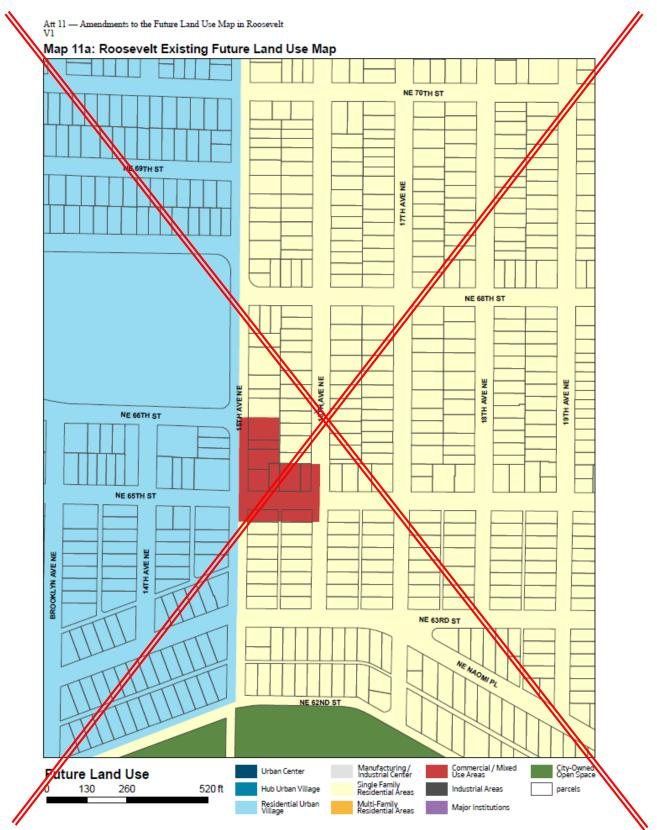
Amend Attachment 2 to Council Bill 119443 to replace the map of the Roosevelt Residential Urban Village as follows:



203

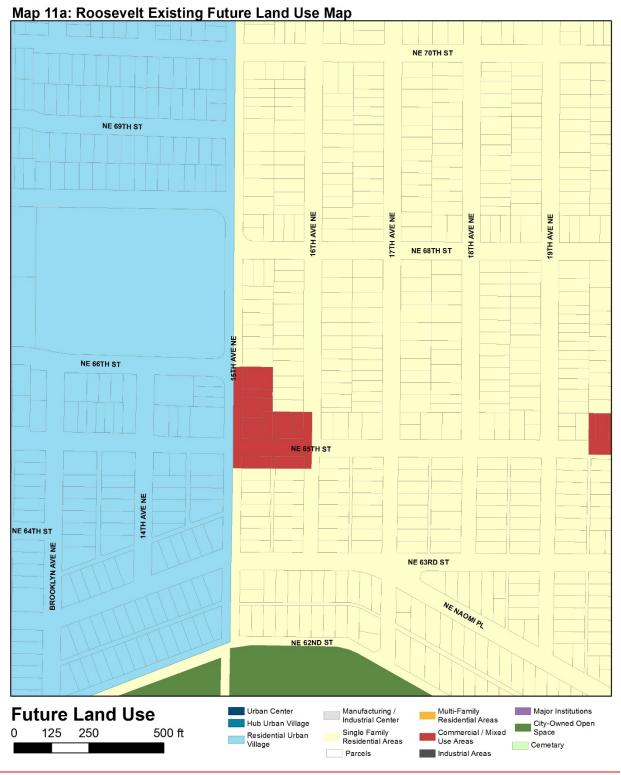


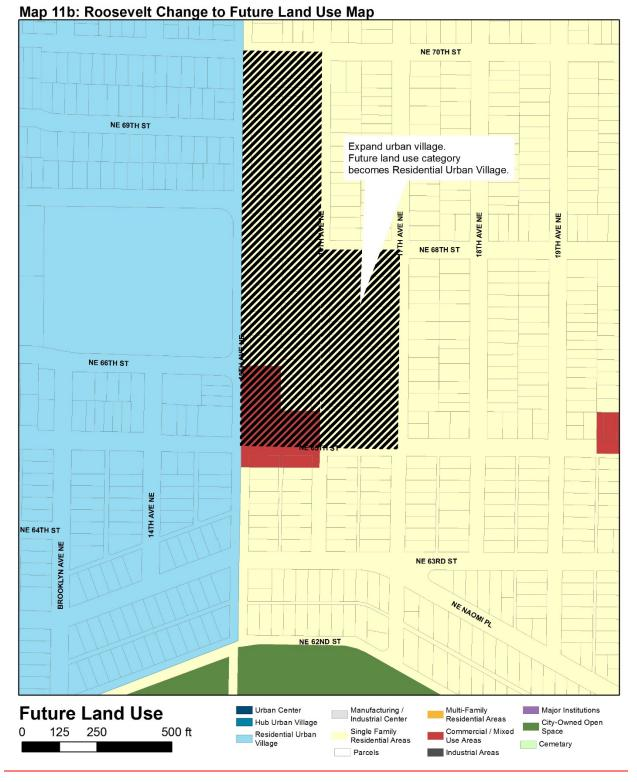
Replace attachment 11 to Council Bill 119443 to show amendments to the Future Land Use Map related to the Roosevelt Residential Urban Village, as follows:













Amendment D5c: Amend the boundary of the Roosevelt Residential Urban Village related to the block between 16<sup>th</sup> and 17<sup>th</sup> avenues NE south of NE 68<sup>th</sup> Street

Primary Sponsor: Councilmember Johnson

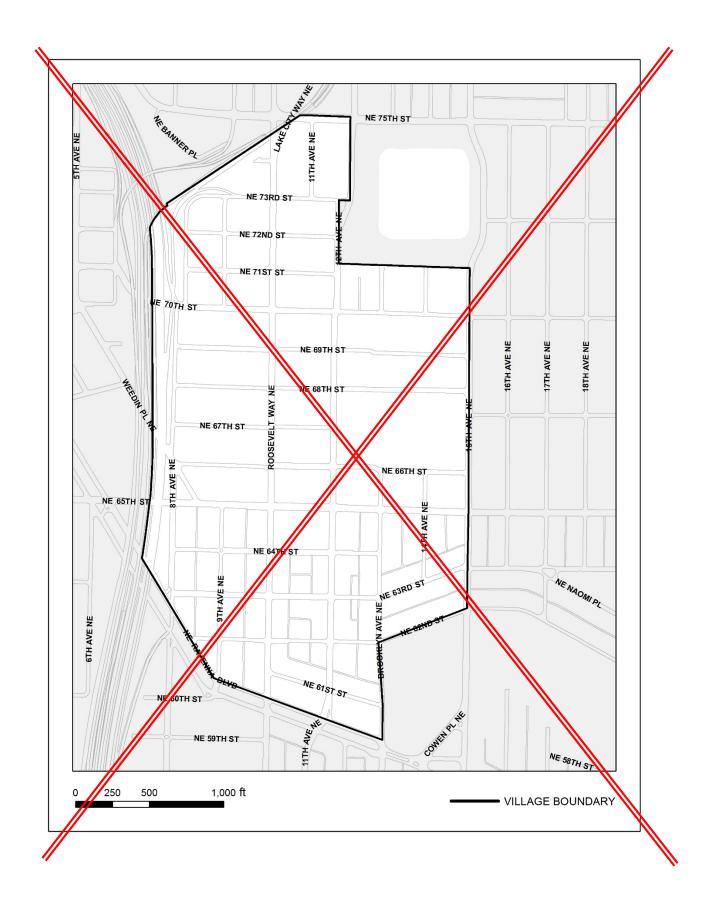
Background:

This amendment amends Council Bill 119443 to amend the boundaries of the Roosevelt Residential Urban Village as shown in the Comprehensive Plan. Two maps are amended: a Map in the Neighborhood Plan section of the Comprehensive Plan showing the Roosevelt urban village and the Future Land Use Map (Land Use Figure 1). This version should be moved if the Select Committee adopts amendment amendment 4-19 to not include an area between 16<sup>th</sup> and 17<sup>th</sup> avenues NE south of NE 68<sup>th</sup> Street in the Roosevelt urban village.

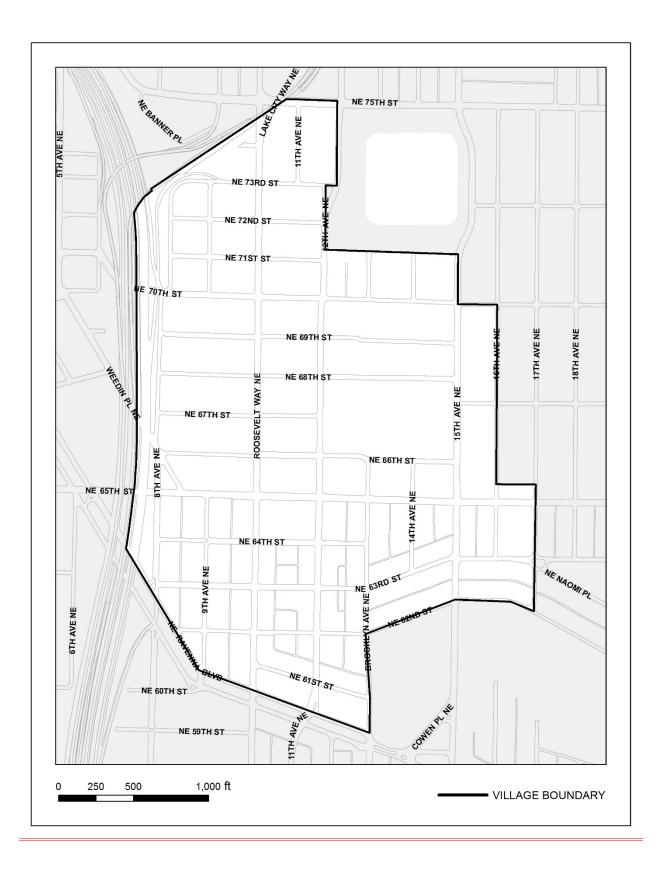
Note: Additional maps may need to be amended to reflect this change in the Comprehensive Plan and the Land Use Code. Those additional changes will be made at a future Council meeting, prior to the Council's final vote.

# Amendments


Amend Attachment 2 to Council Bill 119443 to replace the map of the Roosevelt Residential Urban Village as follows:



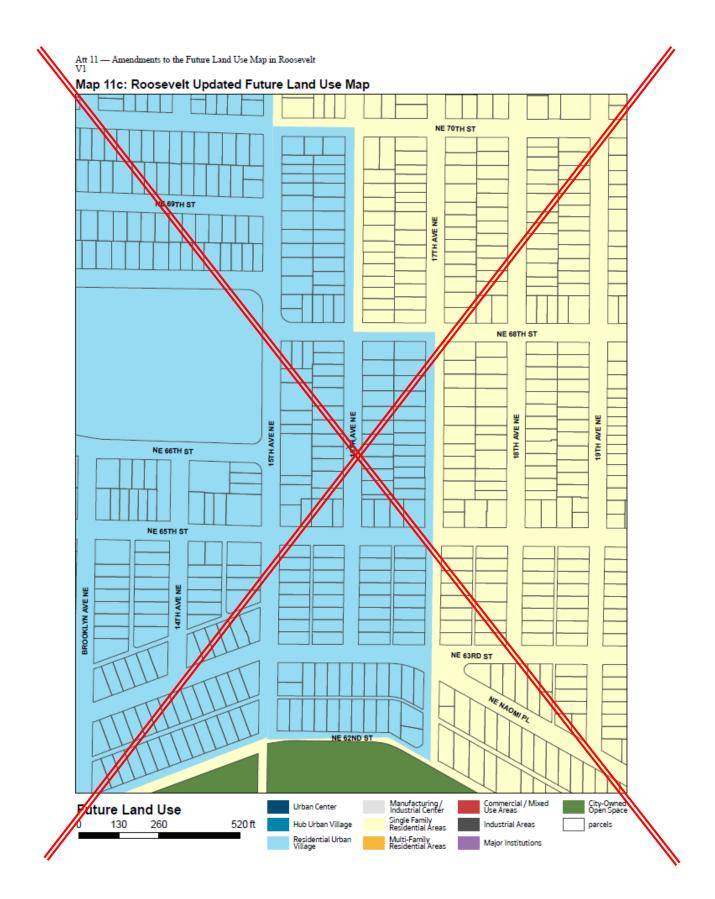
212



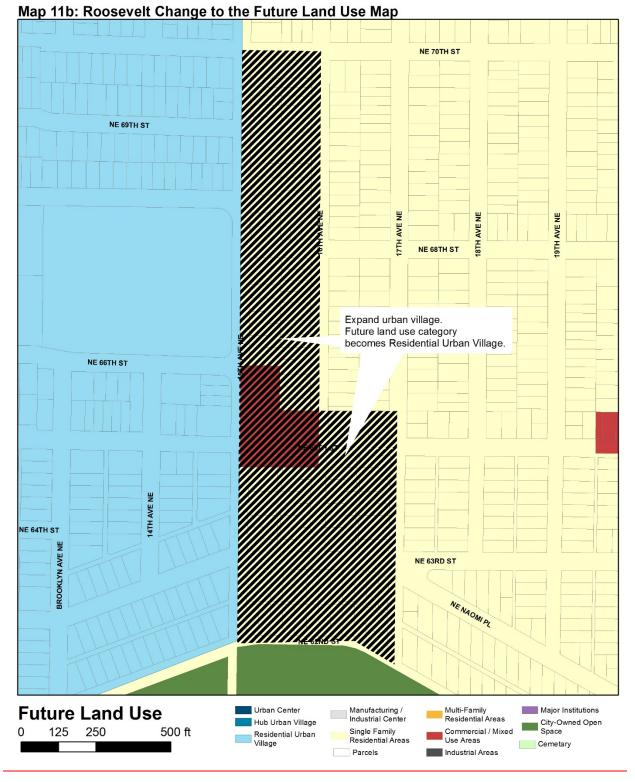
Replace attachment 11 to Council Bill 119443 to show amendments to the Future Land Use Map related to the Roosevelt Residential Urban Village, as follows:













Amendment D5c: Amend the boundary of the Roosevelt Residential Urban Village related to the Ravenna-Cowen Park Historic District and the block between 16<sup>th</sup> and 17<sup>th</sup> avenues NE south of NE 68<sup>th</sup> Street

Primary Sponsor: Councilmember Johnson


### Background:

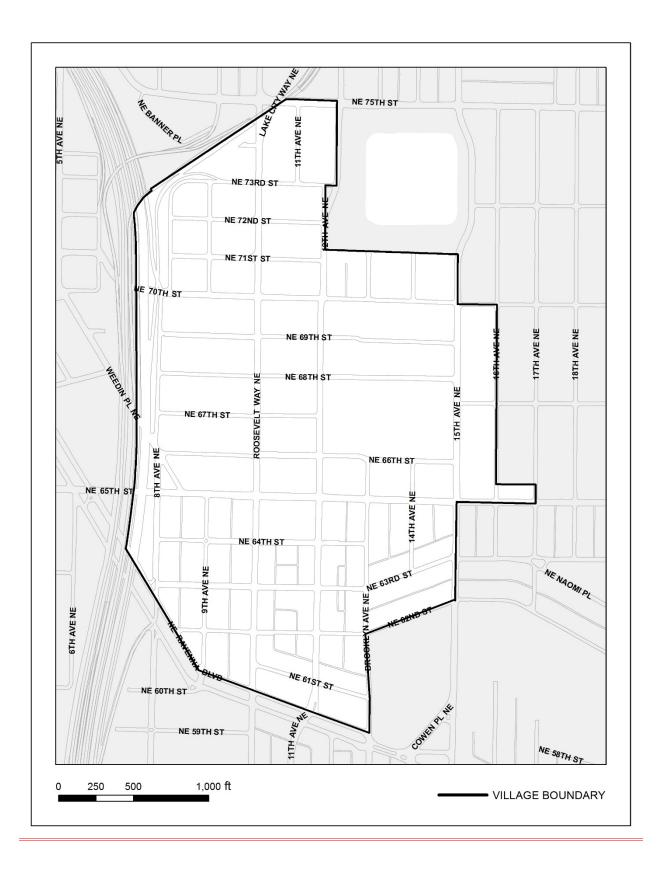
This amendment amends Council Bill 119443 to amend the boundaries of the Roosevelt Residential Urban Village as shown in the Comprehensive Plan. Two maps are amended: a Map in the Neighborhood Plan section of the Comprehensive Plan showing the Roosevelt urban village and the Future Land Use Map (Land Use Figure 1). This version should be moved if the Select Committee adopts amendment 4-4a or 4-4b removing the Ravenna-Cowen Park Historic District from the Roosevelt Residential Urban Village and amendment 4-19 to not include an area between 16<sup>th</sup> and 17<sup>th</sup> avenues NE south of NE 68<sup>th</sup> Street in the Roosevelt urban village.

Note: Additional maps may need to be amended to reflect this change in the Comprehensive Plan and the Land Use Code. Those additional changes will be made at a future Council meeting, prior to the Council's final vote.

# Amendments

Amend Attachment 2 to Council Bill 119443 to replace the map of the Roosevelt Residential Urban Village as follows:





Replace attachment 11 to Council Bill 119443 to show amendments to the Future Land Use Map related to the Roosevelt Residential Urban Village, as follows:

