## **Amendment 1**

to

## CB 119838 - OPCD 2019-20 Comprehensive Plan Annual Amendment ORD Sponsor: CM Strauss

Update all maps to show new boundaries of the West Seattle Junction Hub Urban Village

Amend Section 1 of Council Bill 119838, as follows:

Section 1. The Seattle Comprehensive Plan, last amended by Ordinance 125790, is amended as follows

A. Amendments to the boundaries of the West Seattle Junction Hub Urban Village on the

Future Land Use Map, Growth Strategy Figure 4, and the maps on pages 12 and 407 of the

<u>Comprehensive Plan</u>, as shown on <u>Maps A, B, C, D, E, F, G and H</u> in Attachment 1 to this

ordinance.

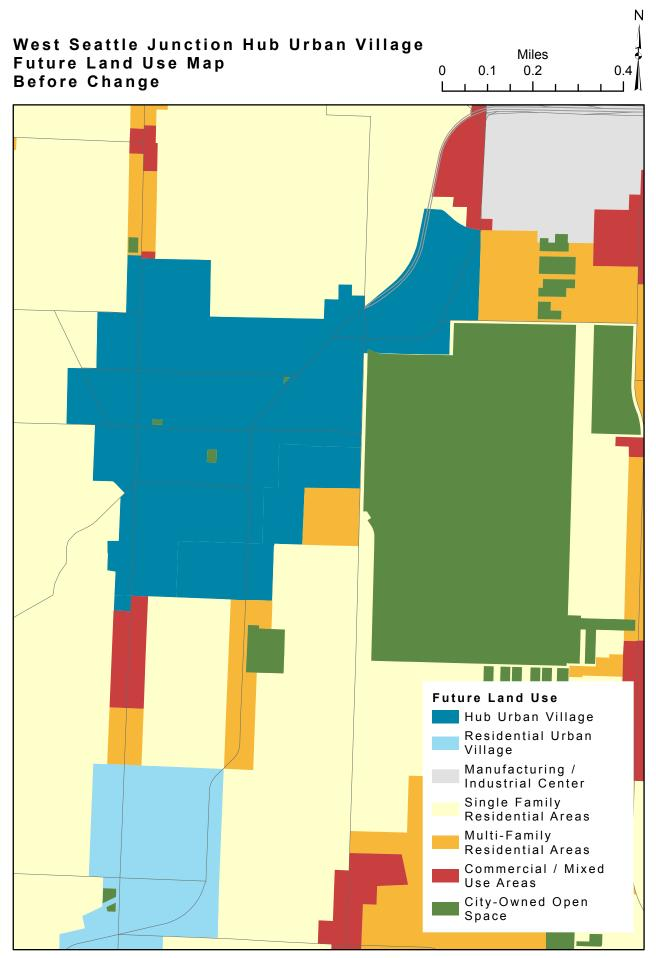
B. Amendments to the Neighborhood Plan Element of the Comprehensive Plan, as shown in Attachment 2 to this ordinance.

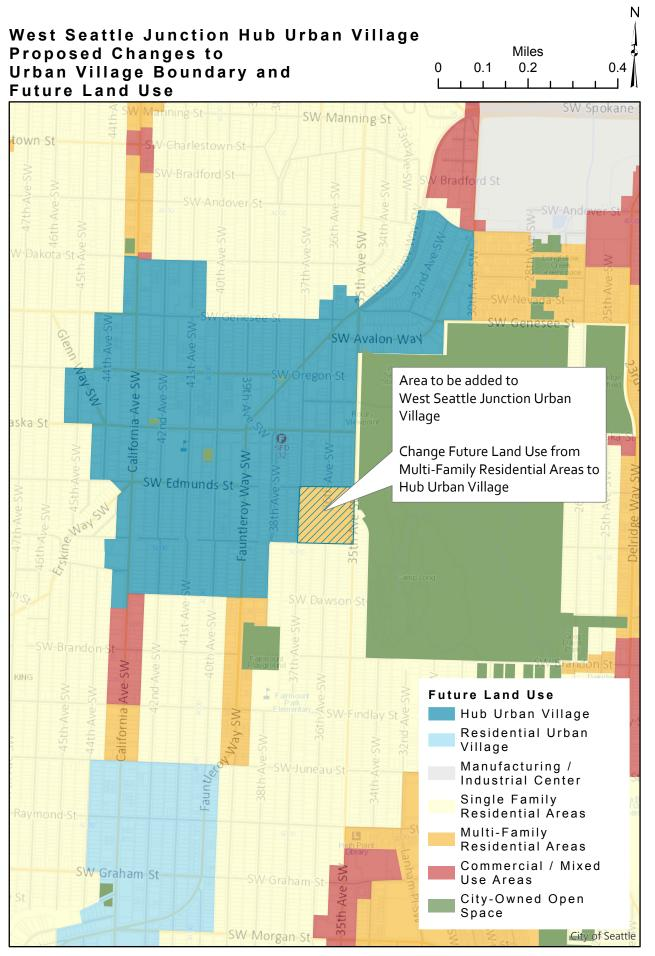
Amend Attachment 1 to Council Bill 119838 to show the existing (before) condition and the amended (after) condition of each of these maps:

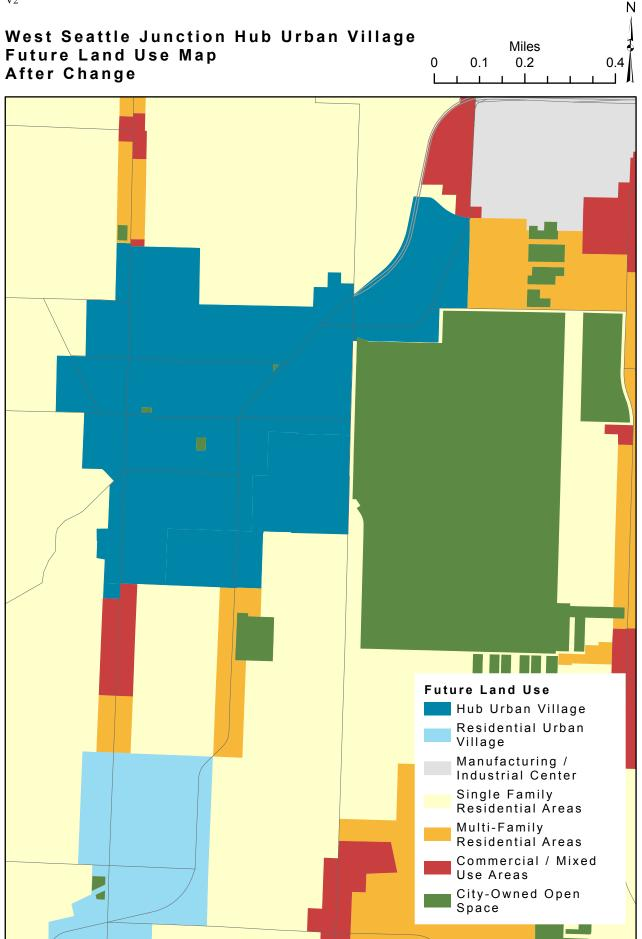
- Future Land Use Map (see Maps A and B)
- Growth Strategy Figure 4 (see Maps C and D)
- Map on page 12 Housing Units Built 1995-2014 (see Maps E and F)
- Map on page 407 West Seattle Junction Hub Urban Village (see Maps G and H)

The amended attachment follows below.

**Effect:** The proposed amendment represents a technical correction to Council Bill 119838. It makes all maps in the Comprehensive Plan reflect the revised boundaries of the West Seattle Junction Hub Urban Village.

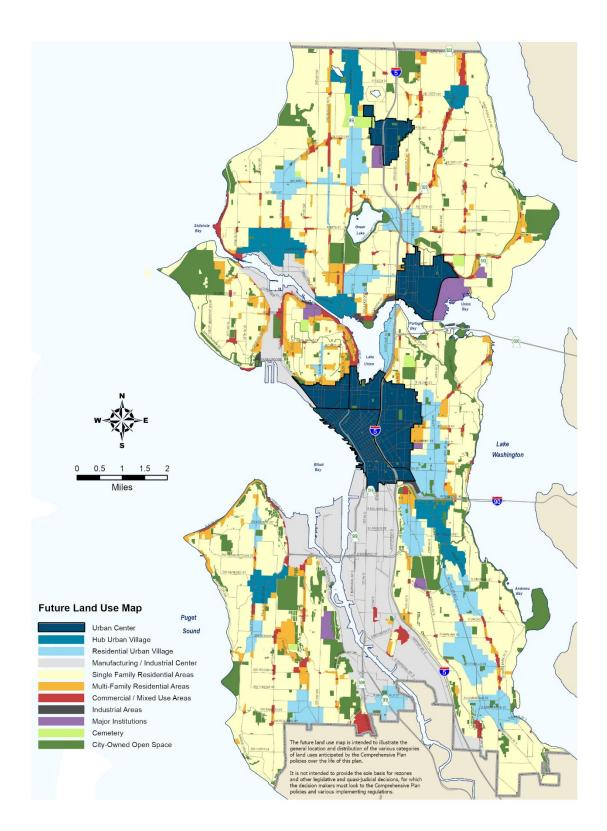






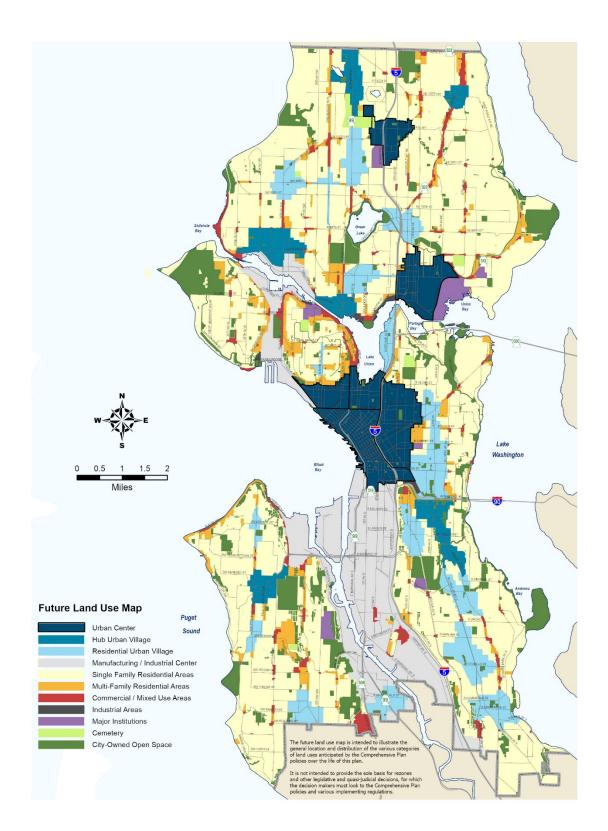
Att. 1 – West Seattle Future Land Use Map Amendment V2  $% \left( {{{\rm{V}}_{\rm{F}}}} \right)$ 

Map A: Future Land Use Map Before Change



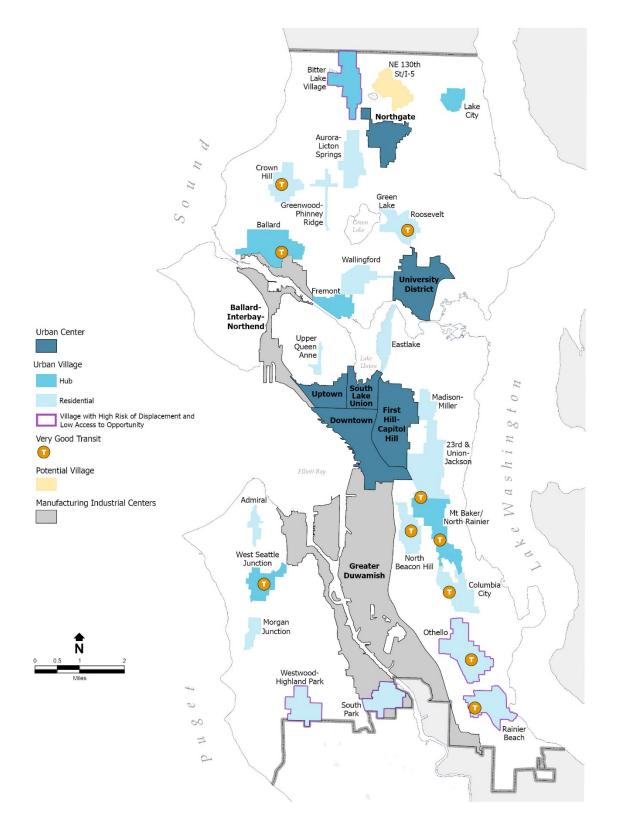
Att. 1 – West Seattle Future Land Use Map Amendment V2  $% \left( {{{\rm{V}}_{\rm{F}}}} \right)$ 

Map B: Future Land Use Map After Change



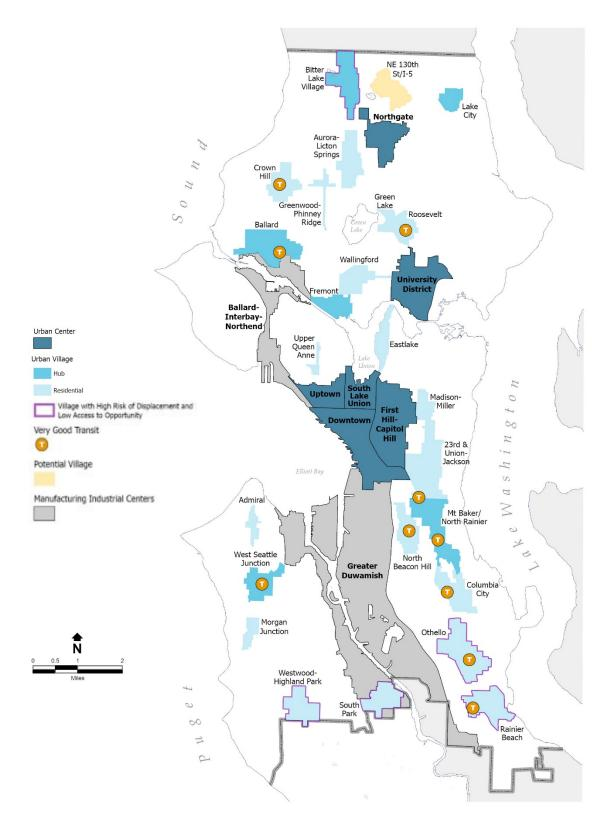
Att. 1 – West Seattle Future Land Use Map Amendment V2  $% \mathcal{O}(\mathcal{O})$ 

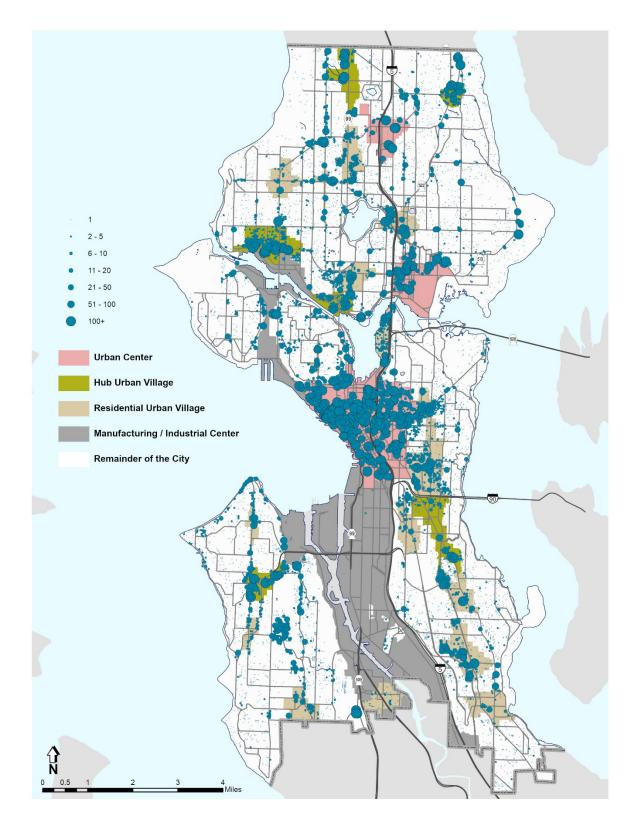
Map C: Growth Strategy Figure 4 Before Change



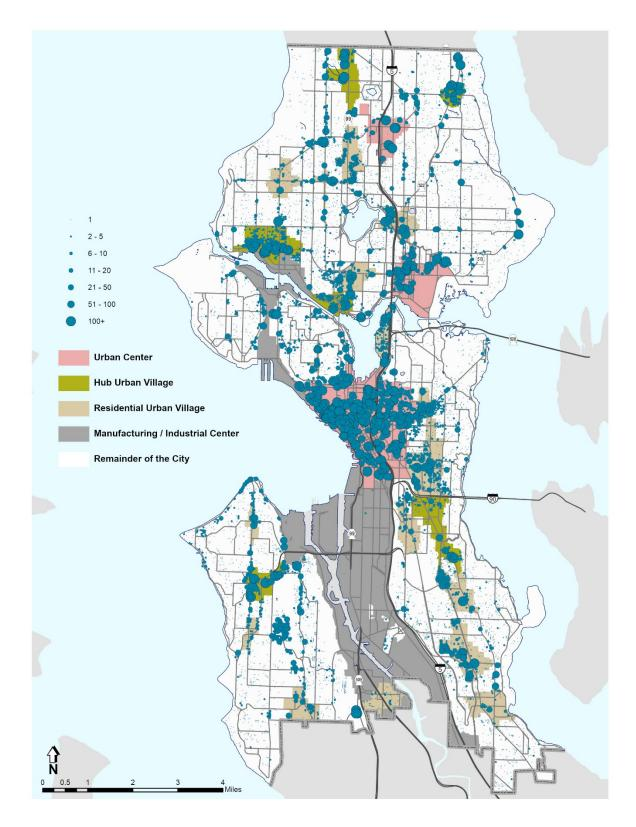
Att. 1 – West Seattle Future Land Use Map Amendment V2

Map D: Growth Strategy Figure 4 After Change



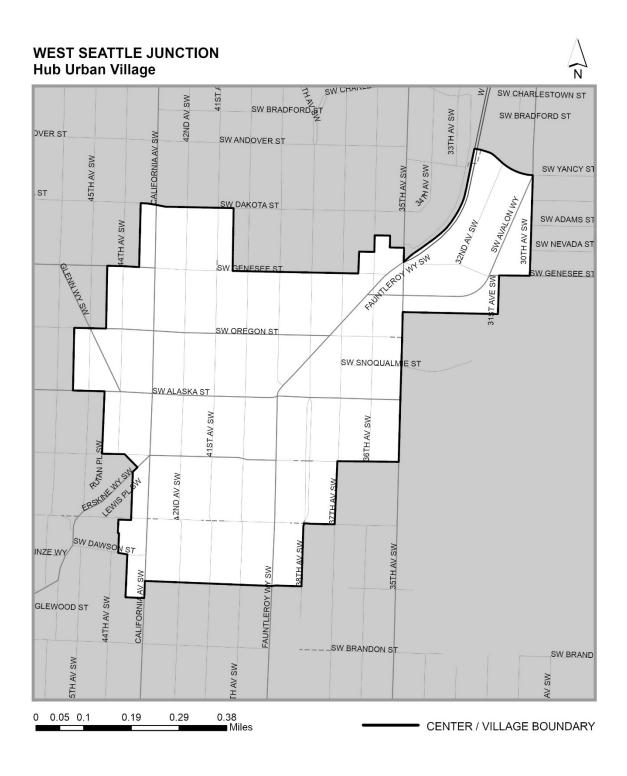


Map E: Map on page 12 - Housing Units Built 1995-2014 Before Change



Map F: Map on page 12 - Housing Units Built 1995-2014 After Change

Map G: Map on page 407 - West Seattle Junction Hub Urban Village Before Change



Map H: Map on page 407 - West Seattle Junction Hub Urban Village After Change

