Seattle Design Commission 2020 Annual Report

Land Use and Neighborhood Committee April 28th, 2021



Presentation outline

Overview

2020 year in review

2020 highlights

What is coming in 2021

- Established in 1968
- Advise the Mayor and City Council on projects affecting the public realm, including:
 - Capital Improvement Program projects (CIP)
 - Right-of-Way projects (ROW)
 - Street and alley vacations
 - Skybridges
 - Long-term street use permits
 - Major transportation projects (M)
 - Plan or policy reviews (P)
 - Oversight of ST3 Light Rail Investments

Appointed by Mayor, confirmed by Council

4 required appointments:

- 2 Licensed Architects
- 1 Fine Artist
- 1 lay member

5 additional appointments from the following professions:

- Urban Planner
- Urban or Environmental Designer
- Licensed Engineer
- Landscape Architect

1 member from YMCA Get Engaged Program

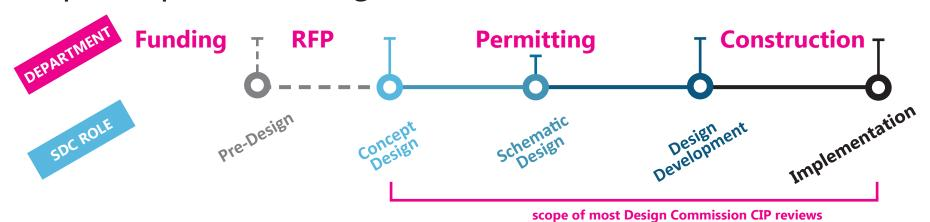


*Awaiting Council to appoint the Urban Planner position, At-Large position, and Chair

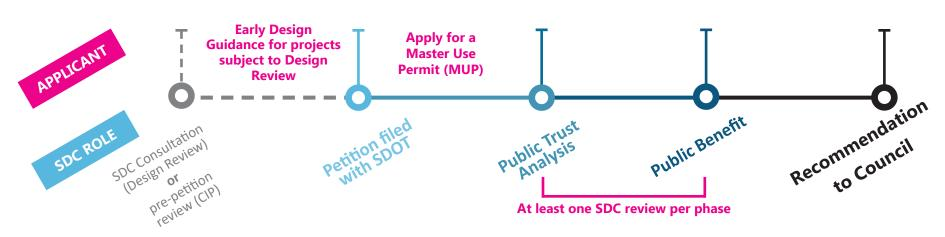
Mission

- **Inspired Design -** Inspired design unifies the public realm and inspires the community by embodying state-of-the-art practices.
- **Contextual Integration** Integrated design responds to its context and enhances its neighborhood.
- Innovative Sustainability Sustainable design minimizes environmental impact and provides long-term self-sufficiency.
- **Social Inclusion** Inclusive design seeks to elevate the quality of life for all and responds fluently to its cultural context.
- Exemplary Partnerships Design partnerships leverage public, community, and private resources, integrating design efforts across multiple disciplines and agencies to achieve greater results with the same resources.
- **Effective Investments** Effective design provides high value for the investment by thoughtfully considering flexibility, longevity, and total lifecycle costs.

Capital Improvement Program



Street & Alley Vacations and Skybridge



Downtown / SODO

9 projects | \$535 million*

Ballard

1 project | \$15 million

Capitol Hill

1 project | \$80,000

Greenlake

1 project | \$6.5 million

Southeast Seattle

2 projects | \$87.5 million

South Park / Georgetown

1 projects | \$2.09 million

South Lake Union

2 projects | \$5 million*

*Does not include projects reviewed to meet condition of approval



Major Project

North Seattle

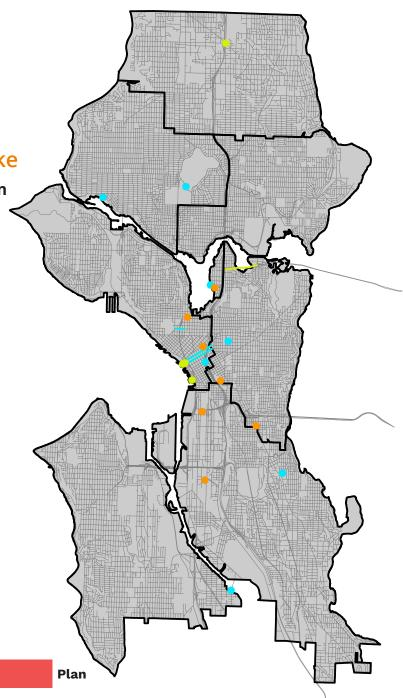
1 project | \$144 million

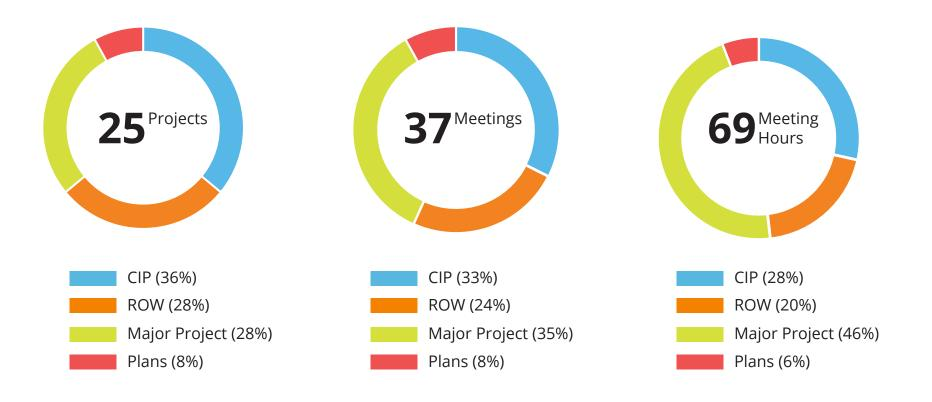
Montlake / Eastlake


3 projects | \$822 million

Citywide

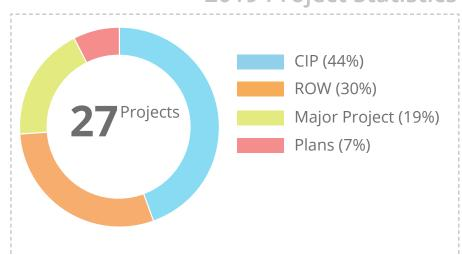
4 projects







2019 Project Statistics





Ballard Pump Station
Cal Anderson Park
Freeway Park Improvements
Greenlake Community Boathouse*
North Rainier Park Development
South Park Plaza
Terry Pettus Park
Thomas St Redefined
Pike Pine Renaissance



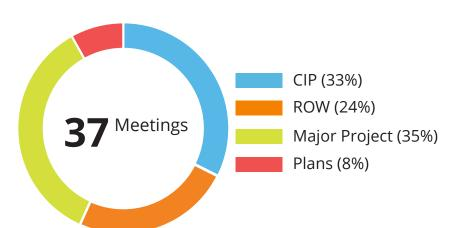
E Howe Steps*
Mariner's Perimeter Safety Project*
Mercer Blocks (816 Mercer)*
Mt. Baker Housing Street Vacation
SCL - Diagonal Street Vacation
WSCC Expansion
Yesler Terrace Pocket Park III



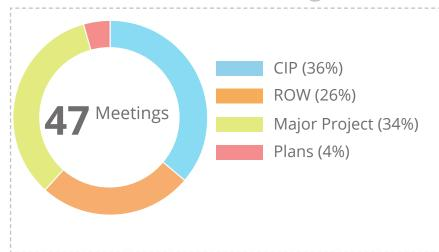
Colman Dock*
WSBLE Briefings
WSBLE Workshops (Internal)*
SR 520 - Portage Bay Bridge and Roanoke Lid*
Waterfront - Seattle Aquarium
Waterfront - Overlook Walk



* Only reviewed at a subcommittee



2019 Meeting Statistics





3 Ballard Pump Station*

- 1 Cal Anderson Park
- 1 Freeway Park Improvements
- 1 Greenlake Community Boathouse*
- 1 North Rainier Park Development
- 1 South Park Plaza
- 2 Terry Pettus Park
- 1 Thomas St Redefined
- 1 Pike Pine Renaissance



- Mariner's Perimeter Safety Project*
- Mercer Blocks (816 Mercer)*
- Mt. Baker Housing Street Vacation
- SCL Diagonal Street Vacation*
- WSCC Expansion
- Yesler Terrace Pocket Park III

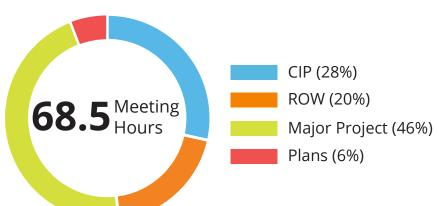


- 1 Colman Dock*
- 1 WSBLE Briefings
- 4 WSBLE Workshops (Internal)*
- 2 SR 520 Portage Bay Bridge and Roanoke Lid*
- 2 Waterfront Seattle Aquarium 2 Waterfront - Overlook Walk

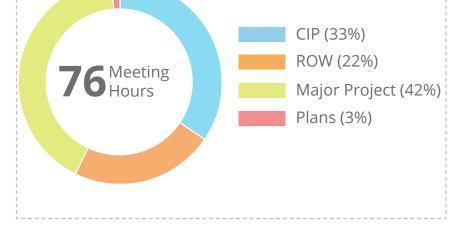


1 Skybridge Director's Rule Update 2 WSBLE CoS Design Guidelines*

* subcommittee review multiple reviews



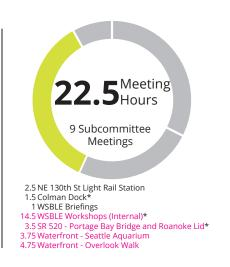






- 2 Cal Anderson Park
- 1.5 Freeway Park Improvements
- 1 Greenlake Community Boathouse*
- 1.5 North Rainier Park Development
- 1.5 South Park Plaza
- 3 Terry Pettus Park
- 1 Thomas St Redefined
- 2 Pike Pine Renaissance







* subcommittee review multiple reviews

\$1.6 Billion In total project reivews_

\$72.3 Million

CIP Projects

\$91 Million

ROW Projects

\$1.45 Billion

Major Projects

Plans

797 Combined Commissioner Hours -

708 billable

SDC meetings Subcommittee meetings Consultant selection panel **Public Art Advisory Committee** Administrative reviews Writing - Memos & letters

89 non-billable

Review of meeting minutes Adhoc committees

Research

Prep meetings

Staff meetings

Interviews

Project tours

Annual retreat

SDC special project

Council meetings

SR 520 - Roanoke Lid & Portage Bay Bridge

Review of urban design principles



SR 520 - Roanoke Lid & Portage Bay Bridge

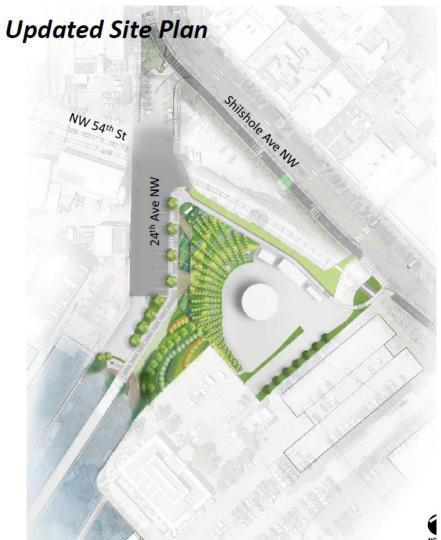
Review of urban design principles







Ballard Pump Station







Ballard Pump Station - 24th Ave NW Streetend

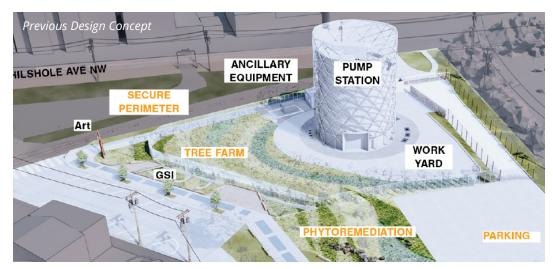
Removable bollards **Updates:** Revised vehicular access in coordination with adjacent property owner to existing gate Added additional planting and seating Refined design elements Benches View looking to water & pier

Boulders & logs

Ballard Pump Station - Art & Fencing









Seattle City Light -Diagonal Street Vacation

Project Location

PROJECT ADDRESS

3613 4th Ave South, Seattle, WA 98134

VACATION ADDRESS

4101 Diagonal Ave South, Seattle, WA 98134

APPLICANT

Seattle City Light

TYPE

Capital Improvement Project and Street Vacation

NEIGHBORHOOD PLANNING AREA

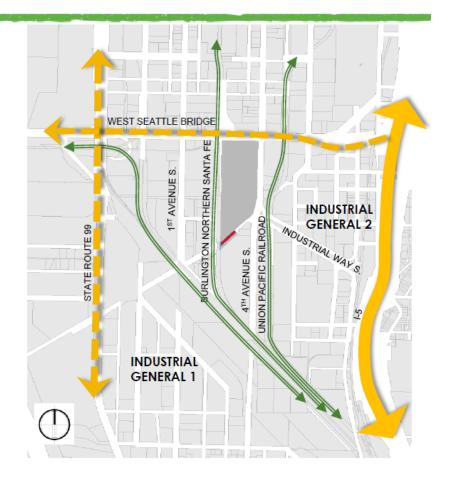
SODO

ZONING

Industrial General (1)

IN EQUITY AREA

Yes



Seattle City Light -Diagonal Street Vacation



Design Concept - Flume Property

Seattle City Light -Diagonal Street Vacation

Georgetown to South Park Trail and the Flume Property

- New shared use path connecting the Georgetown and South Park communities.
- Communities share Library and community center



Georgetown Steam Plant S SOUTHERN'S S THISTLE ST S SULLIVAN ST

Georgetown Connection

 Ellis, Albro, 13th: A walking/ biking path on Ellis Ave S, S Albro Pl, and 13th Ave S





Existing: Ellis Ave S





Existing: S Albro St

Existing: 13th Ave S

E Marginal Way S Connection

North side: A walking/biking path or protected bike lane on the north side of E Marginal Way

all a a little



Existing: E Marginal Way S

South Park Connection

 16th Ave S: One-way protected bike lanes on both sides of 16th Ave S leading to the South Park bridge





Existing: 16th Ave S (north of South Park Bridge)

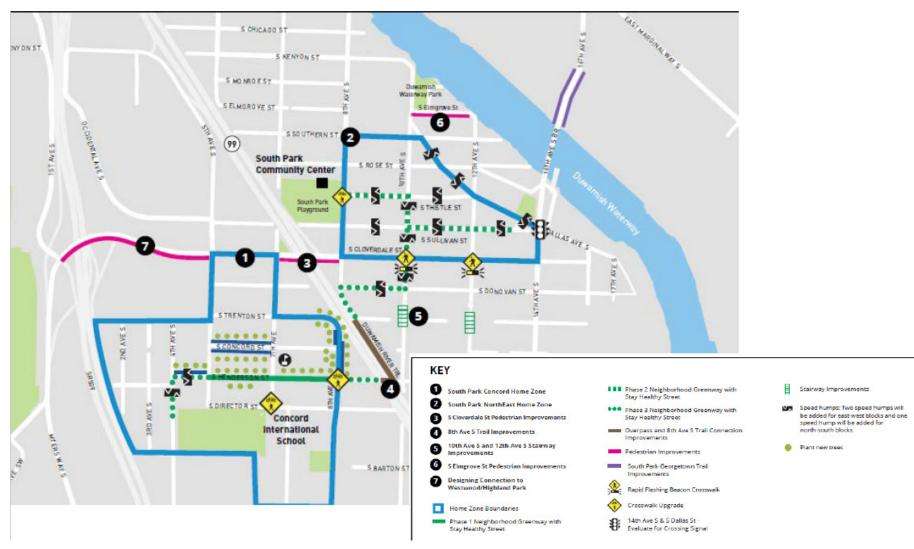
South Park Plaza







South Park Plaza - Pedestrian Safety



Transition to online meeting format

Sound Transit 3 & WSBLE

- NE 130th Light Rail Station Design Review Ongoing
- SDC Briefing on City of Seattle Design Guidelines for light rail stations Ongoing
- Letter on ST Remnant Parcels December 2020
- WSBLE Station Workshops (online) October 2020
- SDC Briefing on OPCD Station Area Planning August 2020
- SDC Briefing on ST Architecture Standards January 2020
- Letter on C/ID Station Area Planning December 2019

SR 520

Roanoke Lid & Portage Bay Bridge endorsement letter - April 2020

Waterfront Seattle

- Overlook Walk completed November 2020
- Aquarium -Ocean Pavilion completed August 2020

Policies

• Letter on policies for renaming public facilities - July 2020

What's ahead in 2021

SR 520- Roanoke Lid & Portage Bay Bridge RFP Review

Sound Transit 3 & WSBLE

- NE 130th Light Rail Station Review
- Review of select stations and guideway segments following DEIS publication
- Coordination on CoS Design Guidelines for Light Rail Stations
- · Briefing on Station Area Planning

City Capital Projects

- Georgetown to South Park Trail Connection
- South Park Plaza
- Yesler Terrace Pocket Park III Final review for Yesler Terrace Vacation
- Garfield Super Block
- Fire Station 31
- Waterfront Park (Pier 58)

Policies:

Finalize Skybridge Joint Director's Rule Update

Questions?